

REPORT

OF THE

ELECTIONS AND BOUNDARIES COMMISSION LOCAL GOVERNMENT ELECTIONS HELD ON

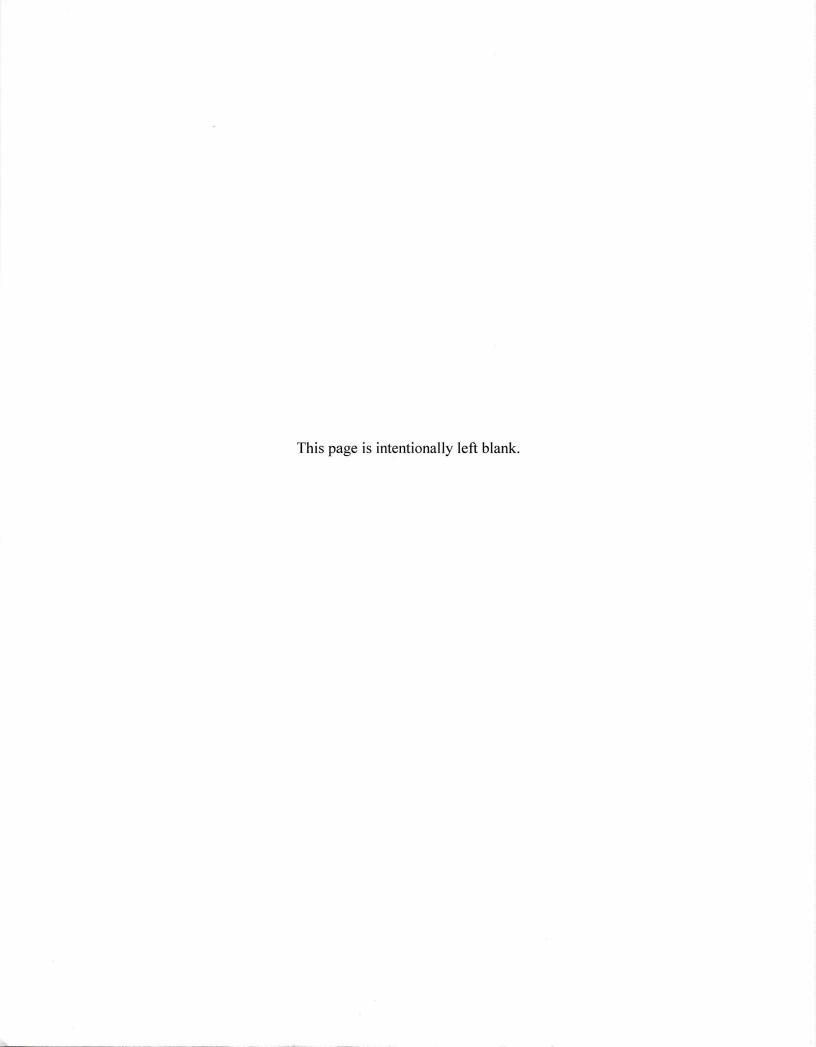
MONDAY 21st OCTOBER, 2013



REPORT OF THE ELECTIONS AND BOUNDARIES COMMISSION ON THE

LOCAL GOVERNMENT ELECTION
HELD ON

MONDAY 21ST OCTOBER, 2013








REPORT

of the Elections and Boundaries Commission on the Local Government Election held on Monday 21st October, 2013

GIVING

- (a) the number of votes polled for each candidate, by polling divisions;
- (b) the number of rejected ballots;
- (c) the number of names on the revised list of electors and on the list of special electors;
- (d) any other information that it may deem fit to include.



CONTENTS

			Pages
		Submission of Report to the Honourable Minister for Local Government	IX-XV
APPENDIX I		Showing the number of votes polled for each candidate by polling divisions and the number of rejected ballots in the following Electoral Districts:	
		PORT OF SPAIN	
	1.	St. James West	1-2
	2.	St. James East	3-4
	3.	Woodbrook	5-6
	4.	Northern Port of Spain	7-8
	5.	Belmont East	9-10
	6.	Belmont North and West	11-12
	7.	Southern Port of Spain	13-14
	8.	East Dry River	15-16
	9.	St. Anns River South	17-18
	10.	St. Anns River Central	19-20
	11.	St. Anns River North	21-22
	12.	Belmont South	23-24
		SAN FERNANDO	
	13.	Marabella West	25-26
	14.	Marabella East	27-28
	15.	Marabella South/Vistabella	29-30
	16.	Pleasantville	31-32
	17.	Cocoyea/Tarouba	33-34
	18.	Mon Repos/Navet	35-37
	19.	Springvale/Paradise	38-40
	20.	Les Efforts West/La Romain	41-43
	21	Les Efforts East/Cinero	44-46

		Pages
	ARIMA	
22.	Calvary	47-48
23.	Arima Northeast	49-50
24.	Arima West/O'Meara	51-52
25.	Arima Central	53-54
26.	Malabar North	55-56
27.	Malabar South	57-58
28.	Tumpuna	59-60
	POINT FORTIN	
29.	Techier/Guapo	61-62
30.	Newlands/Mahaica	63-64
31.	Egypt	65-66
32.	Cap-de-Ville/Fanny Village	67-68
33.	Hollywood	69
34.	New Village	70
	CHAGUANAS	
35.	Felicity/Endeavour	71-73
36.	Edinburgh/Longdenville	74-76
37.	Montrose	77-79
38.	Cunupia	80-82
39.	Enterprise North	83-85
40.	Enterprise South	86-88
41.	Charlieville	89-91
42.	Munroe Road/Caroni Savannah	92-94
	DIEGO MARTIN	
43.	Chaguaramas/Point Cumana	95-97
44.	Glencoe/Goodwood/La Puerta	98-100
45.	Covigne/Richplain	101-103
46.	Diamondvale	104-106
47.	Bagatelle/Blue Basin	107-109
48.	St. Lucien/Cameron Hill	110-112
49.	Moka/Boissiere No. 2	113-115
50.	Morne Coco/Alyce Glen	116-118
51.	Petit Valley/Cocorite	119-121
52.	Bellevue/Boissiere No. 1	122-124

		Pages
	SAN JUAN/LAVENTILLE	
53.	Maracas Bay/Santa Cruz/La Fillette	125-128
54.	Febeau/Bourg Mulatresse	129-131
55.	Morvant	132-135
56.	Caledonia/Upper Malick	136-138
57.	St. Anns/Cascade/Mon Repos West	139-142
58.	St. Barb's/Chinapoo	143-145
59.	Beetham/Picton	146-148
60.	Success/Trou Macaque	149-152
61.	Aranguez/Warner Village	153-156
62.	Barataria	157-160
63.	Petit Bourg/Champs Fleurs/Mt. Lambert	161-164
64.	San Juan East	165-168
65.	San Juan West	169-172
	TUNAPUNA/PIARCO	
66.	Maracas/Santa Magarita	173-176
67.	Auzonville/Tunapuna	177-180
68.	Curepe/Pasea	181-184
69.	Caura/Paradise/Tacarigua	185-188
70.	Macoya/Trincity	189-192
71.	Five Rivers/Lopinot	193-196
72.	Bon Air/Arouca/Cane Farm	197-200
73.	Valsayn/St. Joseph	201-204
74.	Kelly Village/Warrenville	205-208
75.	St. Augustine South/Piarco/St. Helena	209-212
76.	Mausica/Maloney	213-216
77.	La Florissante/Cleaver	217-220
78.	D'Abadie/Carapo	221-224
79.	Blanchisseuse/Santa Rosa	225-229
80.	Wallerfield/La Horquetta	230-233
	SANGRE GRANDE	
81.	Toco/Fishing Pond	234-236
82.	Valencia	237-239
83.	Manzanilla	240-242
84.	Sangre Grande South	243-245
85.	Vege De Oropouche	246-248
86.	Sangre Grande North West	249-251
87.	Sangre Grande North East	252-254
22	Cumuto/Tamana	255-257

		Pages
	MAYARO/RIO CLARO	<u> </u>
89.	Biche/Charuma	258-259
90.	Rio Claro South/Cat's Hill	260-261
91.	Rio Claro North	262-263
92.	Cocal/Mafeking	264-265
93.	Ecclesville	266-267
94.	Mayaro/Guayaguayare	268-269
	COUVA/TABAQUITE/TALPARO	
95.	Freeport/Chickland	270-272
96.	Balmain/Calcutta No. 2	273-276
97.	St. Mary's/Carlsen Field	277-279
98.	Carli Bay/Calcutta No. 3/Mc Bean	280-283
99.	Perseverance/Waterloo	284-287
100.	California/Point Lisas	288-291
101.	Brechin Castle/Esperanza	292-295
102.	Claxton Bay/Pointe-a-Pierre	296-299
103.	Caratal/Tortuga	300-303
104.	Gasparillo/Bonne Aventure	304-306
105.	Las Lomas/San Rafael	307-309
106.	Longdenville/Talparo	310-313
107.	Piparo/San Pedro/Tabaquite	314-317
108.	Caparo/Mamoral	318-321
	PENAL/DEBE	
109.	Palmiste/Hermitage	322-324
110.	La Fortune	325-327
111.	Bronte	328-330
112.	Debe East/L'Esperance/Union Hall	331-333
113.	Debe West	334-336
114.	Penal	337-339
115.	Barrackpore West	340-342
116.	Rochard/Barrackpore East	343-345
117	Ouinam/Morne Diablo	346-348

		PRINCES TOWN	Pages
	118.	Reform/Manahambre	349-351
	119.	Ben Lomond/Hardbargain/Williamsville	352-354
	120.	St. Julien/Princes Town North	355-357
	121.	Corinth/Cedar Hill	358-360
	122.	Inverness/Princes Town South	361-363
	123.	New Grant/Tableland	364-366
	124.	Hindustan/St. Mary's	367-369
	125.	Lengua/Indian Walk	370-372
	126.	Fifth Company	373-375
	127.	Moruga	376-378
		SIPARIA	
	128.	Avocat/San Francique North	379-381
	129.	Siparia East/San Francique South	382-384
	130.	Siparia West/Fyzabad	385-387
	131.	Otaheite/Rousillac	388-390
	132.	Brighton/Vessigny	391-394
	133.	Mon Desir	395-397
	134.	Cedros	398-400
	135.	Erin	401-403
	136.	Palo Seco	404-406
SUMMARY OF	APPI	ENDIX I	407-413
APPENDIX II		Number of names on: the Revised List; and the List of Special Electors	414-418
APPENDIX III		Analysis of votes received by each political party, independent candidates and rejected ballots	419-424
APPENDIX IV		Composition of the Supplemental List of Electors and its distribution according to Electoral Areas	425
APPENDIX V		Average number of electors per polling station and average number of voters per polling station	426-430
APPENDIX VI		Voting results in each electoral district with majorities of winners	431-458

		Pages
APPENDIX VII	Comparison of results of election from 1968-2013	459
APPENDIX VIII	Names, addresses, occupations and party affiliations of candidates nominated for each electoral district	460-491
APPENDIX IX	List of Returning Officers and Election Clerks	492-504
APPENDIX X	Form A-144 (List of Aldermen)	505





17th March, 2014

Senator the Honourable Marlene Coudray Minister of Local Government Kent House Long Circular Road Marayal

Dear Minister

Report of the Elections and Boundaries Commission on the Local Government Election held in Trinidad on Monday 21st October 2013

This Local Government Election is of historical significance in that for the first time in electoral politics in Trinidad and Tobago a system of proportional representation was introduced for the selection of Aldermen to Municipal and Regional Corporations.

Previously, the number of Aldermen to be elected to the Councils of Municipal Corporations were as follows: City of Port-of-Spain -4; City of San Fernando -3; Borough of Arima -2; Borough of Point Fortin -2; Borough of Chaguanas -2; and, to each Council of a Regional Corporation -2. Further, Aldermen were elected by Councillors.

However, by virtue of Act No. 13 of 2013: the Act that amended the Municipal Corporations Act, Chap. 25:04 (the Act), four (4) Aldermen are to be elected to each of the Municipal and Regional Corporations. Thus, whereas before the advent of the new legislation there were thirty-one (31) Aldermen to be elected in Municipal and Regional Corporations, this number was increased under Act No. 13 of 2013, to fifty-six (56).

In the new dispensation the Elections and Boundaries Commission (the Commission) is responsible for allocating the number of Aldermen to each party contesting a Local Government Election on the basis of the election results, by application of an arithmetical procedure described in Act No. 13 of 2013. In addition, the Commission is responsible for declaring the persons to be named as Aldermen in each Council, such persons being selected by parties from a *List of Aldermen* which they would have provided previously to the Commission.

There were challenges in giving effect to the provisions of Act No. 13 of 2013. Challenges which could have been more easily overcome if the Commission had been consulted before the Bill was presented to Parliament. As it was, the Commission was reduced to obtaining a

copy from the media to which comments were made which would seem to have been ignored.

In fulfilment of the requirement as specified in sub-rule (6) of election rule 108 of the Representation of the People Act, Chap. 2:01, viz. that the Elections and Boundaries Commission shall "... after each election cause to be printed a report giving:

- "(a) the number of votes polled for each candidate, by polling divisions;
 - (b) the number of rejected ballots;
 - (c) the number of names on the revised lists of electors and on the list of special electors; and
 - (d) any other information that it may deem fit to include,"

the Commission now therefore submits said report on the Local Government Election held on Monday 21st October, 2013.

Appendix I contains the data in respect of (a) and (b) of the foregoing; and Appendix II provides the information required under (c).

Other matters as required to satisfy (d) are given in the following:

1. Electoral Registration and Revised List

The date of the Local Government Election was announced by the Prime Minister on Thursday 29th August 2013, fifty-three (53) days before polling day: 21st October, 2013. Electoral-Registration activity ran from 10th-18th September inclusive, during which time there were one hundred and forty-one (141) first-instance registrations; one thousand, two hundred and ninety-five (1,295) notifications of change of address comprising; five hundred and fifty (550) within registration areas and seven hundred and forty-five (745) amongst registration areas.

The Preliminary List of Electors which contained one million and thirty six thousand three hundred and thirteen (1,036,313) names was thereby increased to one million and thirty six thousand seven hundred and twenty one (1,036,721), the number of electors on the Revised List. A Supplemental List of Electors accounted for a net addition of ten (10) electors. Therefore the October 21st 2013 Local Government Election was conducted on the basis of an Electoral List containing a total of one million and thirty six thousand seven hundred and thirty one (1,036,731) names. Of this total eleven thousand seven hundred and six (11,726) and equivalent to 1.1% were special electors.

The Revised List of Electors as amended by additions and deletions in the Supplemental List for the previous Local Government Election held on 26th July 2010 contained nine hundred and ninety-eight thousand, eight hundred and nine (998,809)

names. Of this number twelve thousand, one hundred and sixty-two or 1.2% of the total were special electors.

2. Polling Stations and Staffing

Fifty-three (53) Returning Officers were warranted by His Excellency the President of the Republic of Trinidad and Tobago to conduct a poll in each of the one hundred and thirty-six (136) Electoral Districts of the fourteen (14) Electoral Areas of the Municipal and Regional Corporations. They were deployed as follows: twenty-eight (28) Returning Officers each with responsibility for three (3) Electoral Districts; twenty-four (24) each with two (2); and one (1) with four (4). Polling Divisions numbered one thousand, five hundred and sixteen (1,516) and polling stations two thousand and eighty (2,080).

Eleven thousand, six hundred and fifty-seven (11,657) poll-day staff comprising Presiding Officers, Deputy Presiding Officers, Poll Clerks and Officers-in-Charge of ballot boxes were selected from a group of twelve thousand, seven hundred and twelve (12,712) persons who underwent training. One hundred and eighty-three (183) Roving Officers were deployed throughout all Electoral Districts, while four hundred and eighty-six (486) Information Officers were assigned to polling stations.

3. Contesting Parties and Conduct of the Poll

On Nomination Day, 30th September 2013, four hundred and twenty-nine (429) candidates were nominated. The breakdown is as follows:

Name of Political Party	Number of Candidates Nominated
Congress of the People	52
Independent Liberal Party	130
Movement for Social Justice	16
National Joint Action Committee	9
New National Vision	2
People's National Movement	136
Seers Team	3
United National Congress	77
Independents	04
Grand Total	429

Subsequently, one (1) nominee of the PNM withdrew his candidature before the election. As a result, a total of four hundred and twenty-eight (428) candidates contested the election.

For ease of reference the names of the contesting political parties and independent candidates, symbolic representations and descriptions thereof as well as the number of candidates are given in the following tabulation.

Name of Political Party	Abbreviated Initials	Description of Party Symbol	Number of Candidates
Congress of the People	COP	The Circle of Circles	52
Independent Liberal Party	ILP	A single sugar cane stalk at the left of a pumping jack above the letters ILP enclosed by two circles, the inner of which is broken at the top of the sugar cane stalk. Independent Liberal Party is written between the two circles at the lower arc	130
Movement for Social Justice	MSJ	Scales of Equity	16
National Joint Action Committee	NJAC	Clenched fist with a sun in the background	9
New National Vision	NNV	A Crown	2
People's National Movement	PNM	Balisier Flower	135
Seers Team	ST	Head (a book) knowing, hand depicts doing and the heart depicts caring	3
United National Congress	UNC	Rising Sun over the Trinity Hills above the letters UNC	77
Independent Candidates	Not Applicable	Sailing Boat }Assigned by Heart }Commission	04
	Grand To	tal	428

4. Exercise of Franchise

The total electorate who voted in this Local Government Election amounted to four hundred and fifty-one thousand, one hundred and sixty-five (452,031) equivalent to a voter turn-out of approximately 43.6%.

5. Incident involving Mis-allocation of Ballot Papers in the Electoral Districts of Techier/Guapo and Newlands/Mahaica of the Electoral Area of Point Fortin

On polling day it became necessary for the Commission to order the immediate suspension of voting at Polling Station No. **4696** located at the Guapo Government Primary School in the Electoral District of Techier/Guapo and also at Polling Station No. **4730** located at the Point Fortin R.C. Primary School in the Electoral District of Newlands/Mahaica.

The suspension was ordered as soon as it was discovered that the assigned Returning Officer had issued the wrong ballot papers for use at these two Polling Stations. Several electors had voted using the wrong ballot papers in the two Polling Stations before the mistake came to light.

The ballots that had been cast before the error was brought to light were destroyed and voting was resumed on the following day, Tuesday 22nd October 2013, from 6:00 a.m. to 6:00 p.m. with the proper ballot papers.

In arriving at its decision that voting should be suspended and resumed the following day, the Commission noted that precedent for such action had been established in 2003 when on Poll Day for the Local Government Election held in that year on Monday 14th July, the Commission ordered the suspension of voting at Polling Station 3225-1 located at the Claxton Bay AC School in the Electoral District of Balmain/Esperanza/Forres Park, due to the discovery that the wrong ballot papers had been used in that polling station. The matter was successfully remedied in that Electoral District when voting resumed on the following day at that Polling Station only.

6. Results

For ease of reference the number of seats won by the four (4) victorious parties are shown in the following tabulation.

Municipal Corporation/Regional Municipality Electoral	No. of Seats	СОР	ILP	PNM	UNC	Party in Control
Area						
Port of Spain	12	-	-	12	-	PNM
San Fernando	9	1	-	8	-	PNM
Arima	7	-	-	7	-	PNM
Point Fortin	6	-	-	6	-	PNM
Chaguanas	8	-	2	3	3	UNC
Couva/Tabaquite/Talparo	14	-	-	1	13	UNC
Diego Martin	10	-	-	10	-	PNM
Mayaro/Rio Claro	6	-	-	2	4	UNC
Penal/Debe	9	-	-	-	9	UNC
Princes Town	10	-	-	2	8	UNC
San Juan/Laventille	13	-	-	12	1	PNM
Sangre Grande	8	-	-	5	3	PNM
Siparia	9	-	-	4	5	UNC
Tunapuna/Piarco	15	2	1	12	-	PNM
Grand Total	136	3	3	84	46	

The number of candidates who lost their deposits totalled seventy-six (76).

Allocation of Aldermen

Based on the number of votes cast for the individual parties, the Commission allocated seats for Aldermen using the relevant provisions of the Act. The allocations are given in the Table hereunder.

Municipal Corporation/Regional Municipality Electoral Area		СОР	ILP	PNM	UNC	Totals
1	Port of Spain	0	0	4	0	4
2	San Fernando	1	0	3	0	4
3	Arima	0	0	4	0	4
4	Point Fortin	0	0	4	0	4
5	Chaguanas	0	2	1	1	4
6	Couva/Tabaquite/Talparo	0	2	0	2	4
7	Diego Martin	0	0	4	0	4
8	Mayaro/Rio Claro	0	0	2	2	4
9	Penal/Debe	0	0	0	4	4
10	Princes Town	0	0	2	2	4
11	Sangre Grande	0 .	1	2	1	4
12	San Juan/Laventille	0	0	4	0	4
13	Siparia	0	0	2	2	4
14	Tunapuna/Piarco	0	0	4	0	4
	TOTALS	1	5	36	14	56

Following the allocation of aldermanic seats, the political parties were accordingly informed of their quota, and invited to submit to the Commission the names of the persons chosen as aldermen from the List of Aldermen (the List) which the party had previously submitted in compliance with section 12A(1) of the Act. Form A-144 refers. See Appendix X. In this regard, the Commission acted in accordance with the provisions of section 13 of the Act.

Having thus been notified by the parties of the names chosen from the List, and by virtue of the authority vested in the Commission under the Act, its Chairman declared in writing to the Chief Executive Officer of each Corporation and to the Minister of Local Government the names of the said individuals.

7. Recounts

Recounts were undertaken in two Electoral Districts. These were requested by Ms. Premabhakti Samaroo-Dookhan: U.N.C. Candidate for San Juan East and Mr. Kenwin Williams: P.N.M. Candidate for Moruga.

In the case of the San Juan East recount the result remained unchanged. However, on October 25, 2013 Ms. Samaroo-Dookhan requested a check of the result of the poll in accordance with Election Rule 106 of the Representation of the People Act. This was conducted on October 31, 2013, and the result was an increase of three (3) votes for the P.N.M. Candidate, Mr. Raphael Adolphus John.

The other recount in the Electoral District of Moruga was triggered by an error in the completion of the Statement of the Poll made by the Presiding Officer for polling station No. 3450-2. Having tabulated the results, the Returning Officer declared the U.N.C. Candidate Mr. Phillip Gonzales as the winner. Subsequently, the P.N.M. candidate Mr. Kenwin Williams requested a recount. This did not change the result and he requested a check of the result. This was conducted on November 6, 2013 and this exercise also did not change the result

8. Commission Monitoring

The 4-member Commission including its Chairman was deployed on election-day to observe proceedings in all fourteen (14) electoral areas. Based on the reported observations, it may fairly be concluded that apart from the incident involving the mis-allocation of ballot papers previously reported, voting and counting were incident free.

Generally, the Commission was satisfied that the atmosphere of the election was calm and sober. The postponed election in the two (2) electoral districts of Techier/Guapo and Newlands/Mahaica took place uneventfully on Tuesday 5th November, 2013, and were also monitored by a member of the Commission as well as senior members of the Department.

9. Closure

The results of the election reflected the free expression of the participating electorate.


Yours faithfully

NORBERT MASSON CHAIRMAN

MARK RAMKERRYSINGH MEMBER LEWIS W. CHARLES MEMBER

NOEL KALICHARAN MEMBER

CarlCalibara



ELECTIONS TO THE COUNCIL OF THE PORT OF SPAIN CORPORATION, 2013 ELECTORAL DISTRICT OF ST. JAMES WEST

POLLING DIVISION	POLLING STATION	VOTES CAST FOR EACH CANDIDATE		REJECTED BALLOTS	VOTES CAST	ELECTORAL LIST
NUMBER	ADDRESS	DELPECHE, KALEISHA C.O.P.	STEPHEN, WENDELL P.N.M.	NUMBER AT EACH POLLING STATION	NUMBER AT EACH POLLING STATION	NUMBER OF NAMES ON LIST BY POLLING DIVISION
0235	LADY HOCHOY HOME (GYM ROOM) HARDING PLACE, COCORITE.	82	112	8	202	628
0240-01	ST. JAMES SECONDARY SCHOOL 15 PANKA STREET, ST. JAMES.	27	105	0	132	815
0240-02	ST. JAMES SECONDARY SCHOOL 15 PANKA STREET, ST. JAMES.	23	112	1	136	
0245-01	TERRE BRULEE (PUBLIC HEALTH DEPARTMENT) T&TEC LP NO. 4 GEORGE CABRAL CIRCULAR ROAD, ST. JAMES.	35	128	0	163	804
0245-02	TERRE BRULEE (PUBLIC HEALTH DEPARTMENT) T&TEC LP NO. 4 GEORGE CABRAL CIRCULAR ROAD, ST. JAMES.	24	138	0	162	
0250 &	ST. JAMES SECONDARY SCHOOL 15 PANKA STREET, ST. JAMES.	0 ,	3	0	3	35
0255	ST. JAMES SECONDARY SCHOOL 15 PANKA STREET, ST. JAMES.	13	50	0	63	239
	TOTALS CARRIED FORWARD	204	648	9	861	2,521

ELECTIONS TO THE COUNCIL OF THE PORT OF SPAIN CORPORATION, 2013 ELECTORAL DISTRICT OF ST. JAMES WEST

POLLING DIVISION	POLLING STATION	VOTES CAST FOR	EACH CANDIDATE	REJECTED BALLOTS	VOTES CAST	ELECTORAL LIST
NUMBER	ADDRESS	DELPECHE, KALEISHA C.O.P.	STEPHEN, WENDELL P.N.M.	NUMBER AT EACH POLLING STATION	NUMBER AT EACH POLLING STATION	NUMBER OF NAMES ON LIST BY POLLING DIVISION
	TOTALS BROUGHT FORWARD	204	648	9	861	2,521
*0260	MUCURAPO WEST SECONDARY SCHOOL 1 MUCURAPO ROAD, ST. JAMES.	63	67	0	130	370
0265	MUCURAPO WEST SECONDARY SCHOOL 1 MUCURAPO ROAD, ST. JAMES.	50	104	2	156	499
	TOTALS	317	819	11	1,147	3,390

^{* -} Polling Station where the ballots of Special Electors were intermixed (Rule 93, of the Election (Amendment) Rules, 1986).

I hereby certify that the foregoing is a Statement of the Poll showing the number of votes cast for each Candidate, and do on this 22nd day of October, 2013 declare WENDELL STEPHEN elected.

MICHAEL ROBLEY
Returning Officer
Electoral District of ST. JAMES WEST

ELECTIONS TO THE COUNCIL OF THE PORT OF SPAIN CORPORATION, 2013 ELECTORAL DISTRICT OF ST. JAMES EAST

POLLING DIVISION	POLLING STATION	VOTES CAST FOR	EACH CANDIDATE	REJECTED BALLOTS	VOTES CAST	ELECTORAL LIST
NUMBER	ADDRESS	BISNATH, JAMEEL P.N.M.	RAMSUCHIT, BALLIRAM C.O.P.	NUMBER AT EACH POLLING STATION	NUMBER AT EACH POLLING STATION	NUMBER OF NAMES ON LIST BY POLLING DIVISION
0200	QUEEN'S ROYAL COLLEGE MARAVAL ROAD, ST. CLAIR.	156	63	1	220	701
0270	MUCURAPO BOYS' R.C. SCHOOL 19 GEORGE CABRAL STREET, ST. JAMES.	50	15	0	65	199
0275	MUCURAPO BOYS' R.C. SCHOOL 19 GEORGE CABRAL STREET, ST. JAMES.	69	43	5	117	284
0280	MUCURAPO BOYS' R.C. SCHOOL 19 GEORGE CABRAL STREET, ST. JAMES.	100	34	1	135	400
*0285	MUCURAPO GIRLS' R.C. SCHOOL 62 WESTERN MAIN ROAD, ST. JAMES.	50	47	2	99	279
0300	MUCURAPO GIRLS' R.C. SCHOOL 62 WESTERN MAIN ROAD, ST. JAMES.	64	34	0	98	283
0305	MUCURAPO GIRLS' R.C. SCHOOL 62 WESTERN MAIN ROAD, ST. JAMES.	83	25	1	109	369
	TOTALS CARRIED FORWARD	572	261	10	843	2,515

^{* -} Polling Station where the ballots of Special Electors were intermixed (Rule 93, of the Election (Amendment) Rules, 1986).

ELECTIONS TO THE COUNCIL OF THE PORT OF SPAIN CORPORATION, 2013 ELECTORAL DISTRICT OF ST. JAMES EAST

POLLING DIVISION	POLLING STATION	VOTES CAST FOR	EACH CANDIDATE	REJECTED BALLOTS	VOTES CAST	ELECTORAL LIST
NUMBER	ADDRESS	BISNATH, JAMEEL P.N.M.	RAMSUCHIT, AT EACH BALLIRAM POLLING STATION C.O.P.		NUMBER AT EACH POLLING STATION	NUMBER OF NAMES ON LIST BY POLLING DIVISION
	TOTALS BROUGHT FORWARD	572	261	10	843	2,515
0310	MUCURAPO GIRLS' R.C. SCHOOL 62 WESTERN MAIN ROAD, ST. JAMES.	70	21	1	92	288
0315	MUCURAPO GIRLS' R.C. SCHOOL 62 WESTERN MAIN ROAD, ST. JAMES.	45	27	3	75	266
	TOTALS	687	309	14	1,010	3,069

I hereby certify that the foregoing is a Statement of the Poll showing the number of votes cast for each Candidate, and do on this 22nd day of October, 2013 declare JAMEEL BISNATH elected.

MICHAEL ROBLEY
Returning Officer
Electoral District of ST. JAMES EAST

ELECTIONS TO THE COUNCIL OF THE PORT OF SPAIN CORPORATION, 2013 ELECTORAL DISTRICT OF WOODBROOK

POLLING DIVISION	POLLING STATION	VOTES	CAST FOR EACH CANI	DIDATE	REJECTED BALLOTS	VOTES CAST	ELECTORAL LIST
NUMBER	ADDRESS	DURHAM, JUNE DONNA P.N.M.	GARCIA, CLEVELAND PHILLIP C.O.P.	WILSON-HOGAN, ELIZABETH I.L.P.	NUMBER AT EACH POLLING STATION	NUMBER AT EACH POLLING STATION	NUMBER OF NAMES ON LIST BY POLLING DIVISION
0290	ST. JAMES SECONDARY SCHOOL 15 PANKA STREET, ST. JAMES.	69	48	21	1	139	370
0295	ST. JAMES SECONDARY SCHOOL 15 PANKA STREET, ST. JAMES.	75	28	19	0	122	299
*0320	ST. JAMES SECONDARY SCHOOL 15 PANKA STREET, ST. JAMES.	35	24	8	0	67	179
0321	ST. AGNES ANGLICAN SCHOOL 18 CLARENCE STREET, ST. JAMES.	62	31	13	0	106	286
0325	ST. AGNES ANGLICAN SCHOOL 18 CLARENCE STREET, ST. JAMES.	73	40	15	0	128	307
0330	ST. THERESA'S GIRLS' R.C. SCHOOL PETRA STREET, WOODBROOK.	44	26	25	1	96	263
0335	ST. THERESA'S GIRLS' R.C. SCHOOL PETRA STREET, WOODBROOK.	73	47	21	1	142	361
	TOTALS CARRIED FORWARD	431	244	122	3	800	2,065

^{* -} Polling Station where the ballots of Special Electors were intermixed (Rule 93, of the Election (Amendment) Rules, 1986).

ELECTIONS TO THE COUNCIL OF THE PORT OF SPAIN CORPORATION, 2013 ELECTORAL DISTRICT OF WOODBROOK

POLLING DIVISION	POLLING STATION	VOTES	DIDATE	REJECTED BALLOTS	VOTES CAST	ELECTORAL LIST	
NUMBER	ADDRESS	DURHAM, JUNE DONNA P.N.M.	GARCIA, CLEVELAND PHILLIP C.O.P.	WILSON-HOGAN, ELIZABETH I.L.P.	NUMBER AT EACH POLLING STATION	NUMBER AT EACH POLLING STATION	NUMBER OF NAMES ON LIST BY POLLING DIVISION
	TOTALS BROUGHT FORWARD	431	244	122	3	800	2,065
0340	ST. CRISPIN'S ANGLICAN SCHOOL 101 ARIAPITA AVENUE, WOODBROOK.	74	43	11	0	128	367
0350	ST. THERESA'S GIRLS' R.C. SCHOOL PETRA STREET, WOODBROOK.	62	38	7	0	107	232
0355	ST. CRISPIN'S ANGLICAN SCHOOL 101 ARIAPITA AVENUE, WOODBROOK.	48	38	18	0	104	284
0360	ST. THERESA'S GIRLS' R.C. SCHOOL PETRA STREET, WOODBROOK.	45	13	9	0	67	159
0365	ST. THERESA'S GIRLS' R.C. SCHOOL PETRA STREET, WOODBROOK.	48	32	9	0	89	267
	TOTALS	708	408	176	3	1,295	3,374

I hereby certify that the foregoing is a Statement of the Poll showing the number of votes cast for each Candidate, and do on this 22nd day of October, 2013 declare JUNE DONNA DURHAM elected.

MICHAEL ROBLEY
Returning Officer
Electoral District of WOODBROOK

ELECTIONS TO THE COUNCIL OF THE PORT OF SPAIN CORPORATION, 2013 ELECTORAL DISTRICT OF NORTHERN PORT OF SPAIN

POLLING DIVISION	POLLING STATION	VOTES CAST FOR	EACH CANDIDATE	REJECTED BALLOTS	VOTES CAST	ELECTORAL LIST
NUMBER	ADDRESS	ALLEN, RHONDEL C.O.P.	VALENTINE, KERON P.N.M.	NUMBER AT EACH POLLING STATION	NUMBER AT EACH POLLING STATION	NUMBER OF NAMES ON LIST BY POLLING DIVISION
0385	NEWTOWN BOYS' R.C. SCHOOL 18-20 MARAVAL ROAD, NEWTOWN.	16	29	0	45	139
*0390	QUEEN'S ROYAL COLLEGE MARAVAL ROAD, ST. CLAIR.	23	56	1	80	152
0395	QUEEN'S ROYAL COLLEGE MARAVAL ROAD, ST. CLAIR.	24	65	2	91	365
0400	NEWTOWN BOYS' R.C. SCHOOL 18-20 MARAVAL ROAD, NEWTOWN.	14	113	1	128	420
0450	TRANQUILLITY SECONDARY SCHOOL 5-7 VICTORIA AVENUE, PORT OF SPAIN.	8	58	0	66	248
0500	ROSARY BOYS' R.C. SCHOOL PARK STREET, PORT OF SPAIN.	13	33	1	47	292
0505	ROSARY BOYS' R.C. SCHOOL PARK STREET, PORT OF SPAIN.	3	16	0	19	119
	TOTALS CARRIED FORWARD	101	370	5	476	1,735

^{* -} Polling Station where the ballots of Special Electors were intermixed (Rule 93, of the Election (Amendment) Rules, 1986).

ELECTIONS TO THE COUNCIL OF THE PORT OF SPAIN CORPORATION, 2013 ELECTORAL DISTRICT OF NORTHERN PORT OF SPAIN

POLLING DIVISION	POLLING STATION	VOTES CAST FOR	EACH CANDIDATE	REJECTED BALLOTS	VOTES CAST	ELECTORAL LIST
NUMBER	ADDRESS	ALLEN, VALENTINE, A RHONDEL KERON P		NUMBER AT EACH POLLING STATION	NUMBER AT EACH POLLING STATION	NUMBER OF NAMES ON LIST BY POLLING DIVISION
	TOTALS BROUGHT FORWARD	101	370	5	476	1,735
0775	BELMONT BOYS' R.C.SCHOOL 34B BELMONT CIRCULAR ROAD, BELMONT.	7	85	2	94	245
0780	ROSARY BOYS' R.C. SCHOOL PARK STREET, PORT OF SPAIN.	18	281	1	300	693
0830	BELMONT BOYS' SECONDARY SCHOOL 34A BELMONT CIRCULAR ROAD, BELMONT.	9	68	0	77	295
0835	BELMONT SECONDARY SCHOOL BELMONT CIRCULAR ROAD, BELMONT.	8	100	0	108	329
	TOTALS	143	904	8	1,055	3,297

I hereby certify that the foregoing is a Statement of the Poll showing the number of votes cast for each Candidate, and do on this 22nd day of October, 2013 declare KERON VALENTINE elected.

THERESA AGULIA-JOSEPH
Returning Officer
Electoral District of NORTHERN PORT OF SPAIN

ELECTIONS TO THE COUNCIL OF THE PORT OF SPAIN CORPORATION, 2013 ELECTORAL DISTRICT OF BELMONT EAST

POLLING DIVISION	POLLING STATION		VOTES CAST FOR	EACH CANDIDATE		REJECTED BALLOTS	VOTES CAST	ELECTORAL LIST
NUMBER	ADDRESS	ALI, ERROL N.J.A.C.	RAJCOOMAR, VENUDE C.O.P.	RAJPAUL, DARRYL P.N.M.	RENWICK, RUDY ANTHONY I.L.P.	NUMBER AT EACH POLLING STATION	NUMBER AT EACH POLLING STATION	NUMBER OF NAMES ON LIST BY POLLING DIVISION
0795	BELMONT BOYS' SECONDARY SCHOOL 34A BELMONT CIRCULAR ROAD, BELMONT.	0	7	184	21	0	212	618
0800	BELMONT BOYS' R.C. SCHOOL 34B BELMONT CIRCULAR ROAD, BELMONT.	1	0	102	10	0	113	345
0805	ST. FRANCOIS GIRLS' COLLEGE ST. FRANCOIS VALLEY ROAD, BELMONT.	4	3	176	11	0	194	550
0810	ST. FRANCOIS GIRLS' COLLEGE ST. FRANCOIS VALLEY ROAD, BELMONT.	5	7	188	29	0	229	629
0855	MELVILLE MEMORIAL GIRLS' A.C. SCHOOL ST. MARGARET'S LANE BELMONT.	1	3	82	10	0	96	305
0860	BELMONT GIRLS' R.C. SCHOOL CLIFFORD STREET, BELMONT.	7	5	107	22	1	142	498
	TOTALS CARRIED FORWARD	18	25	839	103	1	986	2,945

ELECTIONS TO THE COUNCIL OF THE PORT OF SPAIN CORPORATION, 2013 ELECTORAL DISTRICT OF BELMONT EAST

POLLING DIVISION	POLLING STATION		VOTES CAST FOR	REJECTED BALLOTS	VOTES CAST	ELECTORAL LIST		
NUMBER	ADDRESS	ALI, ERROL N.J.A.C.	RAJCOOMAR, VENUDE C.O.P.	RAJPAUL, DARRYL P.N.M.	RENWICK, RUDY ANTHONY I.L.P.	NUMBER AT EACH POLLING STATION	NUMBER AT EACH POLLING STATION	NUMBER OF NAMES ON LIST BY POLLING DIVISION
*0865	TOTALS BROUGHT FORWARD BELMONT GIRLS' R.C. SCHOOL CLIFFORD STREET, BELMONT.	18 2	25 9	839 134	103 18	1 0	986 163	2,945 344
	TOTALS CARRIED FORWARD	20	34	973	121	1	1,149	3,289

^{* -} Polling Station where the ballots of Special Electors were intermixed (Rule 93, of the Election (Amendment) Rules, 1986).

I hereby certify that the foregoing is a Statement of the Poll showing the number of votes cast for each Candidate, and do on this 22nd day of October, 2013 declare DARRYL RAJPAUL elected.

THERESA AGULIA-JOSEPH
Returning Officer
Electoral District of BELMONT EAST

ELECTIONS TO THE COUNCIL OF THE PORT OF SPAIN CORPORATION, 2013 ELECTORAL DISTRICT OF BELMONT NORTH AND WEST

POLLING DIVISION	POLLING STATION	VOTES	CAST FOR EACH CAN	REJECTED BALLOTS	VOTES CAST	ELECTORAL LIST	
NUMBER	ADDRESS	EDWARDS, RUTHVEN I.L.P.	HOVE MASAISAI, FARAI P.N.M.	MAXIMIN, RALPH C.O.P.	NUMBER AT EACH POLLING STATION	NUMBER AT EACH POLLING STATION	NUMBER OF NAMES ON LIST BY POLLING DIVISION
0785	BELMONT BOYS' SECONDARY SCHOOL 34A BELMONT CIRCULAR ROAD, BELMONT.	8	60	8	0	76	275
0790	BELMONT BOYS' SECONDARY SCHOOL 34A BELMONT CIRCULAR ROAD, BELMONT.	10	61	4	0	75	221
0820	ST. MARGARET'S BOYS' A.C. SCHOOL ST. MARGARET'S LANE, BELMONT.	13	71	7	1	92	274
0823	BELMONT BOYS' SECONDARY SCHOOL 34A BELMONT CIRCULAR ROAD, BELMONT.	11	76	7	0	94	230
0825	BELMONT BOYS' SECONDARY SCHOOL 34A BELMONT CIRCULAR ROAD, BELMONT.	10	61	4	0	75	242
*0840	BELMONT SECONDARY SCHOOL BELMONT CIRCULAR ROAD, BELMONT.	11	94	9	0	114	253
0845	ST. MARGARET'S BOYS' A.C. SCHOOL ST. MARGARET'S LANE, BELMONT.	16	84	7	0	107	256
	TOTALS CARRIED FORWARD	79	507	46	1	633	1,751

^{* -} Polling Station where the ballots of Special Electors were intermixed (Rule 93, of the Election (Amendment) Rules, 1986).

ELECTIONS TO THE COUNCIL OF THE PORT OF SPAIN CORPORATION, 2013 ELECTORAL DISTRICT OF BELMONT NORTH AND WEST

POLLING DIVISION	POLLING STATION	VOTES	CAST FOR EACH CAN	NDIDATE	REJECTED BALLOTS	VOTES CAST	ELECTORAL LIST
NUMBER	ADDRESS	EDWARDS, RUTHVEN I.L.P.	HOVE MASAISAI, FARAI P.N.M.	MAXIMIN, RALPH C.O.P.	NUMBER AT EACH POLLING STATION	NUMBER AT EACH POLLING STATION	NUMBER OF NAMES ON LIST BY POLLING DIVISION
	TOTALS BROUGHT FORWARD	79	507	46	1	633	1,751
0850	MELVILLE MEMORIAL GIRLS' A.C. SCHOOL ST. MARGARET'S LANE, BELMONT.	8	108	6	0	122	309
0870-01	BELMONT (ST. FRANCIS) GIRLS' R.C. SCHOOL CLIFFORD STREET, BELMONT.	15	74	12	0	101	793
0870-02	BELMONT (ST. FRANCIS) GIRLS' R.C. SCHOOL CLIFFORD STREET, BELMONT.	16	61	21	1	99	
0875	BELMONT SECONDARY SCHOOL BELMONT CIRCULAR ROAD, BELMONT.	6	54	6	1	67	162
0880	BELMONT SECONDARY SCHOOL BELMONT CIRCULAR ROAD, BELMONT.	8	95	14	0	117	309
	TOTALS	132	899	105	3	1,139	3,324

I hereby certify that the foregoing is a Statement of the Poll showing the number of votes cast for each Candidate, and do on this 22nd day of October, 2013 declare FARAI HOVE MASAISAI elected.

THERESA AGULIA-JOSEPH
Returning Officer
Electoral District of BELMONT NORTH AND WEST

ELECTIONS TO THE COUNCIL OF THE PORT OF SPAIN CORPORATION, 2013 ELECTORAL DISTRICT OF SOUTHERN PORT OF SPAIN

POLLING DIVISION	POLLING STATION	VOTES	S CAST FOR EACH CANE	DIDATE	REJECTED BALLOTS	VOTES CAST	ELECTORAL LIST
NUMBER	ADDRESS	ARMSTRONG, KEISHA C.O.P.	GABRIEL, ASWAD DADA P.N.M.	GUERRA, HAZEL I.L.P.	NUMBER AT EACH POLLING STATION	NUMBER AT EACH POLLING STATION	NUMBER OF NAMES ON LIST BY POLLING DIVISION
0345	TRINITY JUNIOR SCHOOL 5 MELBOURNE LANE, PORT OF SPAIN.	11	64	21	0	96	344
*0370	ST. CRISPIN'S ANGLICAN SCHOOL 101 ARIAPITA AVENUE, WOODBROOK.	40	69	30	0	139	332
0375	WOODBROOK SECONDARY SCHOOL 41-45 FRENCH STREET, WOODBROOK.	12	32	7	0	51	180
0380	WOODBROOK SECONDARY SCHOOL 41-45 FRENCH STREET, WOODBROOK.	23	41	23	0	87	203
0415	WOODBROOK SECONDARY SCHOOL 41-45 FRENCH STREET, WOODBROOK.	13	51	17	0	81	240
0420	WOODBROOK SECONDARY SCHOOL 41-45 FRENCH STREET, WOODBROOK.	10	54	20	0	84	220
0425	WOODBROOK SECONDARY SCHOOL 41-45 FRENCH STREET, WOODBROOK.	16	89	11	2	118	324
	TOTALS CARRIED FORWARD	125	400	129	2	656	1,843

^{* -} Polling Station where the ballots of Special Electors were intermixed (Rule 93, of the Election (Amendment) Rules, 1986).

ELECTIONS TO THE COUNCIL OF THE PORT OF SPAIN CORPORATION, 2013 ELECTORAL DISTRICT OF SOUTHERN PORT OF SPAIN

POLLING DIVISION	POLLING STATION	VOTES	S CAST FOR EACH CANE	DIDATE	REJECTED BALLOTS	VOTES CAST	ELECTORAL LIST
NUMBER	ADDRESS	ARMSTRONG, KEISHA C.O.P.	GABRIEL, ASWAD DADA P.N.M.	GUERRA, HAZEL I.L.P.	NUMBER AT EACH POLLING STATION	NUMBER AT EACH POLLING STATION	NUMBER OF NAMES ON LIST BY POLLING DIVISION
	TOTALS BROUGHT FORWARD	125	400	129	2	656	1,843
0480	SOUTH EAST P.O.S. SECONDARY SCHOOL 25 NELSON STREET, PORT OF SPAIN.	6	29	17	0	52	282
0530	EASTERN BOYS' GOVERNMENT SCHOOL GEORGE STREET, PORT OF SPAIN.	26	162	29	0	217	640
0535	EASTERN BOYS' GOVERNMENT SCHOOL GEORGE STREET, PORT OF SPAIN.	6	80	3	1	90	301
0540	SOUTH EAST P.O.S. SECONDARY SCHOOL 25 NELSON STREET, PORT OF SPAIN.	11	60	8	0	79	248
	TOTALS	174	731	186	3	1,094	3,314

I hereby certify that the foregoing is a Statement of the Poll showing the number of votes cast for each Candidate, and do on this 22nd day of October, 2013 declare ASWAD DADA GABRIEL elected.

VICTOR JONES
Returning Officer
Electoral District of SOUTHERN PORT-OF-SPAIN

ELECTIONS TO THE COUNCIL OF THE PORT OF SPAIN CORPORATION, 2013 ELECTORAL DISTRICT OF EAST DRY RIVER

POLLING DIVISION	POLLING STATION	VOTES CAST FOR EACH CANDIDATE			REJECTED BALLOTS	VOTES CAST	ELECTORAL LIST
NUMBER	ADDRESS	ANDREWS, ANDERSON C.O.P.	CORDNER, KESTON N.J.A.C.	MC CLEAN, NEDRA P.N.M.	NUMBER AT EACH POLLING STATION	NUMBER AT EACH POLLING STATION	NUMBER OF NAMES ON LIST BY POLLING DIVISION
0640	EASTERN GIRLS' GOVERNMENT SCHOOL 83-85 GEORGE STREET, PORT OF SPAIN.	5	10	48	0	63	223
0645	EASTERN GIRLS' GOVERNMENT SCHOOL 83-85 GEORGE STREET, PORT OF SPAIN.	11	5	41	0	57	230
0650	PICCADILLY GOV'T PRIMARY SCHOOL PICCADILLY STREET, PORT OF SPAIN.	18	12	112	2	144	425
*0655	P.O.S. CITY CORPORATION COMPOUND COR. QUARRY AND OBSERVATORY STREET, PORT OF SPAIN.	39	5	77	1	122	328
0660	P.O.S. CITY CORPORATION COMPOUND COR. QUARRY AND OBSERVATORY STREET, PORT OF SPAIN.	17	2	73	0	92	301
0665	P.O.S. CITY CORPORATION COMPOUND COR. QUARRY AND OBSERVATORY STREET, PORT OF SPAIN.	19	3	66	1	89	243
0670	ST. HILDA'S GOV'T PRIMARY SCHOOL QUARRY STREET, PORT OF SPAIN.	9	8	41	4	62	194
	TOTALS CARRIED FORWARD	118	45	458	8	629	1,944

^{* -} Polling Station where the ballots of Special Electors were intermixed (Rule 93, of the Election (Amendment) Rules, 1986).

ELECTIONS TO THE COUNCIL OF THE PORT OF SPAIN CORPORATION, 2013 ELECTORAL DISTRICT OF EAST DRY RIVER

POLLING DIVISION	POLLING STATION	VOTES CAST FOR EACH CANDIDATE			REJECTED BALLOTS	VOTES CAST	ELECTORAL LIST
NUMBER	ADDRESS	ANDREWS, ANDERSON C.O.P.	CORDNER, KESTON N.J.A.C.	MC CLEAN, NEDRA P.N.M.	NUMBER AT EACH POLLING STATION	NUMBER AT EACH POLLING STATION	NUMBER OF NAMES ON LIST BY POLLING DIVISION
	TOTALS BROUGHT FORWARD	118	45	458	8	629	1,944
0675	ST. HILDA'S GOV'T PRIMARY SCHOOL QUARRY STREET, PORT OF SPAIN.	5	6	60	0	71	196
0680	P.O.S. CITY CORPORATION COMPOUND COR. QUARRY AND OBSERVATORY STREET, PORT OF SPAIN.	8	6	37	1	52	212
0720	ROSARY BOYS' R.C. SCHOOL PARK STREET, PORT OF SPAIN.	6	3	49	0	58	208
0725	ST. ROSE'S GIRLS' R.C. SCHOOL 126 HENRY STREET, PORT OF SPAIN.	7	40	104	0	151	382
	TOTALS	144	100	708	9	961	2,942

I hereby certify that the foregoing is a Statement of the Poll showing the number of votes cast for each Candidate, and do on this 22nd day of October, 2013 declare NEDRA MC CLEAN elected.

VICTOR JONES
Returning Officer
Electoral District of EAST DRY RIVER

ELECTIONS TO THE COUNCIL OF THE PORT OF SPAIN CORPORATION, 2013 ELECTORAL DISTRICT OF ST. ANN'S RIVER SOUTH

POLLING DIVISION	POLLING STATION	VOTES CAST FOR EACH CANDIDATE			REJECTED BALLOTS	VOTES CAST	ELECTORAL LIST
NUMBER	ADDRESS	SAMUEL, ALLAN GODWIN I.L.P.	THOMASON, ASHTINE P.N.M.	WHITE, KINSHA C.O.P.	NUMBER AT EACH POLLING STATION	NUMBER AT EACH POLLING STATION	NUMBER OF NAMES ON LIST BY POLLING DIVISION
0550	NELSON STREET BOYS' R.C. SCHOOL NELSON STREET, PORT OF SPAIN.	13	52	17	1	83	317
*0560	NELSON STREET BOYS' R.C. SCHOOL NELSON STREET, PORT OF SPAIN.	25	91	40	0	156	464
0570-01	NELSON STREET BOYS' R.C. SCHOOL NELSON STREET, PORT OF SPAIN.	47	85	7	0	139	1,546
0570-02	NELSON STREET BOYS' R.C. SCHOOL NELSON STREET, PORT OF SPAIN.	38	94	3	1	136	÷
0570-03	NELSON STREET BOYS' R.C. SCHOOL NELSON STREET, PORT OF SPAIN.	47	83	6	0	136	
0575	BETHLEHEM GIRLS' R.C. SCHOOL BESSON STREET, PORT OF SPAIN.	18	123	5	0	146	438
	TOTALS CARRIED FORWARD	188	528	78	2	796	2,765

^{* -} Polling Station where the ballots of Special Electors were intermixed (Rule 93, of the Election (Amendment) Rules, 1986).

ELECTIONS TO THE COUNCIL OF THE PORT OF SPAIN CORPORATION, 2013 ELECTORAL DISTRICT OF ST. ANN'S RIVER SOUTH

POLLING DIVISION	POLLING STATION	VOTES	CAST FOR EACH CAN	REJECTED BALLOTS	VOTES CAST	ELECTORAL LIST	
NUMBER	ADDRESS	SAMUEL, ALLAN GODWIN I.L.P.	THOMASON, ASHTINE P.N.M.	WHITE, KINSHA C.O.P.	NUMBER AT EACH POLLING STATION	NUMBER AT EACH POLLING STATION	NUMBER OF NAMES ON LIST BY POLLING DIVISION
0580	TOTALS BROUGHT FORWARD BETHLEHEM GIRLS' R.C. SCHOOL BESSON STREET, PORT OF SPAIN.	188 25	528 123	78 3	2	796 151	2,765 565
	TOTALS CARRIED FORWARD	213	651	81	2	947	3,330

I hereby certify that the foregoing is a Statement of the Poll showing the number of votes cast for each Candidate, and do on this 22nd day of October, 2013 declare ASHTINE THOMASON elected.

VICTOR JONES
Returning Officer
Electoral District of ST. ANNS RIVER SOUTH

ELECTIONS TO THE COUNCIL OF THE PORT OF SPAIN CORPORATION, 2013 ELECTORAL DISTRICT OF ST. ANN'S RIVER CENTRAL

POLLING DIVISION	POLLING STATION	VOTES	CAST FOR EACH CAN	DIDATE	REJECTED BALLOTS	VOTES CAST	ELECTORAL LIST
NUMBER	ADDRESS	ALFONSO, TREVOR N.J.A.C.	PRINCE, KESTON C.O.P.	ROMEO, KENO QUINCY P.N.M.	NUMBER AT EACH POLLING STATION	NUMBER AT EACH POLLING STATION	NUMBER OF NAMES ON LIST BY POLLING DIVISION
0585	BETHLEHEM GIRLS' R.C. SCHOOL BESSON STREET, PORT OF SPAIN.	8	5	70	1	84	408
0590	ST. PAUL STREET MULTI-PURPOSE COMPLEX ST. PAUL STREET, PORT OF SPAIN.	7	2	22	0	31	144
0595	ST. PAUL STREET MULTI-PURPOSE COMPLEX ST. PAUL STREET, PORT OF SPAIN.	9	4	113	2	128	467
0600	ST. PAUL STREET MULTI-PURPOSE COMPLEX ST. PAUL STREET, PORT OF SPAIN.	5	6	99	2	112	441
0605	ST. PAUL STREET MULTI-PURPOSE COMPLEX ST. PAUL STREET, PORT OF SPAIN.	5	10	71	2	88	312
0610	ST. PAUL STREET MULTI-PURPOSE COMPLEX ST. PAUL STREET, PORT OF SPAIN.	17	3	101	0	121	361
0615	PICCADILLY GOVERNMENT PRIMARY SCHOOL PICCADILLY STREET, PORT OF SPAIN.	5	6	58	0	69	236
	TOTALS CARRIED FORWARD	56	36	534	7	633	2,369

ELECTIONS TO THE COUNCIL OF THE PORT OF SPAIN CORPORATION, 2013 ELECTORAL DISTRICT OF ST. ANN'S RIVER CENTRAL

POLLING DIVISION	POLLING STATION	VOTES	CAST FOR EACH CAN	IDIDATE	REJECTED BALLOTS	VOTES CAST	ELECTORAL LIST
NUMBER	ADDRESS	ALFONSO, TREVOR N.J.A.C.	PRINCE, KESTON C.O.P.	ROMEO, KENO QUINCY P.N.M.	NUMBER AT EACH POLLING STATION	NUMBER AT EACH POLLING STATION	NUMBER OF NAMES ON LIST BY POLLING DIVISION
	TOTALS BOUGHT FORWARD	56	36	534	7	633	2,369
0620	PICCADILLY GOVERNMENT PRIMARY SCHOOL PICCADILLY STREET, PORT OF SPAIN.	2	5	30	0	37	178
*0625	EASTERN GIRLS' GOVERNMENT SCHOOL 83-85 GEORGE STREET, PORT OF SPAIN.	4	0	40	1	45	115
0630	EASTERN GIRLS' GOVERNMENT SCHOOL 83-85 GEORGE STREET, PORT OF SPAIN.	3	15	41	0	59	175
0635	EASTERN GIRLS' GOVERNMENT SCHOOL 83-85 GEORGE STREET, PORT OF SPAIN.	5	10	95	1	111	474
	TOTALS	70	66	740	9	885	3,311

^{* -} Polling Station where the ballots of Special Electors were intermixed (Rule 93, of the Election (Amendment) Rules, 1986).

I hereby certify that the foregoing is a Statement of the Poll showing the number of votes cast for each Candidate, and do on this 22nd day of October, 2013 declare KENO QUINCY ROMEO elected.

JENNIFER HARVEY-BETHEL
Returning Officer
Electoral District of ST. ANNS RIVER CENTRAL

ELECTIONS TO THE COUNCIL OF THE PORT OF SPAIN CORPORATION, 2013 ELECTORAL DISTRICT OF ST. ANN'S RIVER NORTH

POLLING DIVISION	POLLING STATION	VOTES CAST FOR	EACH CANDIDATE	REJECTED BALLOTS	VOTES CAST	ELECTORAL LIST
NUMBER	ADDRESS	COOPER, BRIAN I.L.P.	MOREAN, HILLAN CADENA P.N.M.	NUMBER AT EACH POLLING STATION	NUMBER AT EACH POLLING STATION	NUMBER OF NAMES ON LIST BY POLLING DIVISION
*0685	ST. HILDA'S GOVERNMENT PRIMARY SCHOOL QUARRY STREET, PORT OF SPAIN.	11	86	0	97	234
0690	ST. ROSE'S GIRLS' R.C. SCHOOL 126 HENRY STREET, PORT OF SPAIN.	14	95	1	110	400
0695	GONZALES COMMUNITY CENTRE UPPER GONZALES, BELMONT.	13	136	1	150	492
0700-01	GONZALES COMMUNITY CENTRE UPPER GONZALES, BELMONT.	20	146	0	166	1,132
0700-02	GONZALES COMMUNITY CENTRE UPPER GONZALES, BELMONT.	20	151	0	171	
0705	GONZALES COMMUNITY CENTRE UPPER GONZALES, BELMONT.	18	95	2	115	351
	TOTALS	96	709	4	809	2,609

^{* -} Polling Station where the ballots of Special Electors were intermixed (Rule 93, of the Election (Amendment) Rules, 1986).

ELECTIONS TO THE COUNCIL OF THE PORT OF SPAIN CORPORATION, 2013 ELECTORAL DISTRICT OF ST. ANN'S RIVER NORTH

POLLING DIVISION	POLLING STATION	VOTES CAST FOR	EACH CANDIDATE	REJECTED BALLOTS	VOTES CAST	ELECTORAL LIST
NUMBER	ADDRESS	COOPER, MOREAN, BRIAN HILLAN CADENA I.L.P. P.N.M.		NUMBER AT EACH POLLING STATION	NUMBER AT EACH POLLING STATION	NUMBER OF NAMES ON LIST BY POLLING DIVISION
0710	TOTALS BOUGHT FORWARD GONZALES COMMUNITY CENTRE UPPER GONZALES, BELMONT.	96 15	709 98	4 1	809 114	2,609 319
	TOTALS	111	807	5	923	2,928

I hereby certify that the foregoing is a Statement of the Poll showing the number of votes cast for each Candidate, and do on this 22nd day of October, 2013 declare HILLAN CADENA MOREAN elected.

JENNIFER HARVEY-BETHEL
Returning Officer
Electoral District of ST. ANNS RIVER NORTH

ELECTIONS TO THE COUNCIL OF THE PORT OF SPAIN CORPORATION, 2013 ELECTORAL DISTRICT OF BELMONT SOUTH

POLLING DIVISION	POLLING STATION	VOTES	CAST FOR EACH CAN	DIDATE	REJECTED BALLOTS	VOTES CAST	ELECTORAL LIST
NUMBER	ADDRESS	CAMEJO, CRYSTAL C.O.P.	JOSEPH, KWAME I.L.P.	YOUNG, JENNEL ARLENE P.N.M.	NUMBER AT EACH POLLING STATION	NUMBER AT EACH POLLING STATION	NUMBER OF NAMES ON LIST BY POLLING DIVISION
*0715	ST. ROSE'S GIRLS' R.C. SCHOOL 126 HENRY STREET, PORT OF SPAIN.	8	8	90	1	107	190
0730	GLOSTER LODGE MORAVIAN SCHOOL GLOSTER LODGE ROAD, PORT OF SPAIN.	30	8	64	2	104	259
0735	GLOSTER LODGE MORAVIAN SCHOOL GLOSTER LODGE ROAD, PORT OF SPAIN.	3	9	53	0	65	252
0740	GLOSTER LODGE MORAVIAN SCHOOL GLOSTER LODGE ROAD, PORT OF SPAIN.	7	. 13	59	1	80	241
0745	CARMEL FORUM 30 BELMONT CIRCULAR ROAD, BELMONT.	13	10	84	0	107	288
0750-01	GONZALES COMMUNITY CENTRE UPPER GONZALES, BELMONT.	14	13	78	1	106	794
0750-02	GONZALES COMMUNITY CENTRE UPPER GONZALES, BELMONT.	18	15	82	1	116	
	TOTALS CARRIED FORWARD	93	76	510	6	685	2,024

^{* -} Polling Station where the ballots of Special Electors were intermixed (Rule 93, of the Election (Amendment) Rules, 1986).

ELECTIONS TO THE COUNCIL OF THE PORT OF SPAIN CORPORATION, 2013 ELECTORAL DISTRICT OF BELMONT SOUTH

POLLING DIVISION	POLLING STATION	VOTES	CAST FOR EACH CAN	IDIDATE	REJECTED BALLOTS	VOTES CAST	ELECTORAL LIST
NUMBER	ADDRESS	CAMEJO, CRYSTAL C.O.P.	JOSEPH, KWAME I.L.P.	YOUNG, JENNEL ARLENE P.N.M.	NUMBER AT EACH POLLING STATION	NUMBER AT EACH POLLING STATION	NUMBER OF NAMES ON LIST BY POLLING DIVISION
	TOTALS BROUGHT FORWARD	93	76	510	6	685	2,024
0755	CARMEL FORUM 30 BELMONT CIRCULAR ROAD, BELMONT.	3	10	68	1	82	258
0760	CARMEL FORUM 30 BELMONT CIRCULAR ROAD, BELMONT.	6	11	71	0	88	305
0765	CARMEL FORUM 30 BELMONT CIRCULAR ROAD, BELMONT.	0	8	52	0	60	190
0770	CARMEL FORUM 30 BELMONT CIRCULAR ROAD, BELMONT.	4	10	89	0	103	287
	TOTALS	106	115	790	7	1,018	3,064

I hereby certify that the foregoing is a Statement of the Poll showing the number of votes cast for each Candidate, and do on this 22nd day of October, 2013 declare JENNEL ARLENE YOUNG elected.

JENNIFER HARVEY-BETHEL
Returning Officer
Electoral District of BELMONT SOUTH

ELECTIONS TO THE COUNCIL OF THE SAN FERNANDO CORPORATION, 2013 ELECTORAL DISTRICT OF MARABELLA WEST

POLLING DIVISION	POLLING STATION	,	OTES CAST FOR	EACH CANDIDATE	Ē	REJECTED BALLOTS	VOTES CAST	ELECTORAL LIST
NUMBER	ADDRESS	CALLISTE, GLORIA C.O.P.	MARRYSHOW, JENNIFER N.N.V.	MOHAMMED, NATALIE I.L.P.	SMITH, LA VERNE ALLISON P.N.M.	NUMBER AT EACH POLLING STATION	NUMBER AT EACH POLLING STATION	NUMBER OF NAMES ON LIST BY POLLING DIVISION
3970	MARABELLA PRESBYTERIAN CHURCH HALL SOUTHERN MAIN ROAD, MARABELLA.	54	7	56	129	3	249	643
3971	MARABELLA EVANGELICAL CHURCH ANNEX 63, BATTOO STREET, MARABELLA.	37	9	45	173	0	264	519
3972-01	MARABELLA UNITED FRIENDLY SOCIETY HALL 4, PREVATT STREET, MARABELLA.	37	11	42	125	1	216	889
3972-02	MARABELLA UNITED FRIENDLY SOCIETY HALL 4, PREVATT STREET, MARABELLA.	53	3	26	116	1	199	
3975	MARABELLA PRESBYTERIAN CHURCH HALL SOUTHERN MAIN ROAD, MARABELLA.	69	9	61	86	1	226	556
3990	MARABELLA BOYS' A.C. SCHOOL SOUTHERN MAIN ROAD, MARABELLA.	77	8	61	159	7	312	614
*3991	MARABELLA BOYS' A.C. SCHOOL SOUTHERN MAIN ROAD, MARABELLA.	114	5	44	113	1	277	582
	TOTALS CARRIED FORWARD	441	52	335	901	14	1,743	3,803

^{* -} Polling Station where the ballots of Special Electors were intermixed (Rule 93, of the Election (Amendment) Rules, 1986).

ELECTIONS TO THE COUNCIL OF THE SAN FERNANDO CORPORATION, 2013 ELECTORAL DISTRICT OF MARABELLA WEST

POLLING DIVISION	POLLING STATION	,	VOTES CAST FOR	EACH CANDIDATE	=	REJECTED BALLOTS	VOTES CAST	ELECTORAL LIST
NUMBER	ADDRESS	CALLISTE, GLORIA C.O.P.	MARRYSHOW, JENNIFER N.N.V.	MOHAMMED, NATALIE I.L.P.	SMITH, LA VERNE ALLISON P.N.M.	NUMBER AT EACH POLLING STATION	NUMBER AT EACH POLLING STATION	NUMBER OF NAMES ON LIST BY POLLING DIVISION
3992 3993 3995	TOTALS BROUGHT FORWARD MARABELLA BOYS' A.C. SCHOOL SOUTHERN MAIN ROAD, MARABELLA BOYS' A.C. SCHOOL SOUTHERN MAIN ROAD, MARABELLA. MARABELLA GIRLS' A.C. SCHOOL SOUTHERN MAIN ROAD,	441 66 60 67	52 2 7 8	335 43 40 55	901 44 101 183	14 2 0	1,743 157 208 314	3,803 362 446 711
	MARABELLA. TOTALS	634	69	473	1,229	17	2,422	5,322

I hereby certify that the foregoing is a Statement of the Poll showing the number of votes cast for each Candidate, and do on this 22nd day of October, 2013 declare LA VERNE ALLISON SMITH elected.

HUBERT RAMNARINE
Returning Officer
Electoral District of MARABELLA WEST

ELECTIONS TO THE COUNCIL OF THE SAN FERNANDO CORPORATION, 2013 ELECTORAL DISTRICT OF MARABELLA EAST

POLLING DIVISION	POLLING STATION	VOTES	CAST FOR EACH CAN	NDIDATE	REJECTED BALLOTS	VOTES CAST	ELECTORAL LIST
NUMBER	ADDRESS	JAGROOPSINGH, JEREMY I.L.P.	RAMDIN, KERN PHILLIP H. C.O.P.	SOOGRIM, ARNOLD RYAN P.N.M.	NUMBER AT EACH POLLING STATION	NUMBER AT EACH POLLING STATION	NUMBER OF NAMES ON LIST BY POLLING DIVISION
3955	MARABELLA NORTH SECONDARY SCHOOL GUARACARA TABAQUITE ROAD, (UNION HALL) MARABELLA.	39	187	35	0	261	570
3956	MARABELLA NORTH SECONDARY SCHOOL GUARACARA TABAQUITE ROAD, (UNION HALL) MARABELLA.	74	119	224	2	419	737
3957-01	MARABELLA NORTH SECONDARY SCHOOL GUARACARA TABAQUITE ROAD, (UNION HALL) MARABELLA.	36	103	114	0	253	897
*3957-02	MARABELLA NORTH SECONDARY SCHOOL GUARACARA TABAQUITE ROAD, (UNION HALL) MARABELLA.	54	101	135	0	290	
3960	HARMONY HALL PRESBYTERIAN SCHOOL GUARACARA TABAQUITE ROAD, (UNION HALL) MARABELLA.	29	67	180	3	279	562
3961	HARMONY HALL PRESBYTERIAN SCHOOL GUARACARA TABAQUITE ROAD, (UNION HALL) MARABELLA.	53	95	117	1	266	577
3962-01	MARABELLA COMMUNITY CENTRE MARKET STREET, MARABELLA.	33	76	93	0	202	841
	TOTALS CARRIED FORWARD	318	748	898	6	1,970	4,184

^{* -} Polling Station where the ballots of Special Electors were intermixed (Rule 93, of the Election (Amendment) Rules, 1986).

ELECTIONS TO THE COUNCIL OF THE SAN FERNANDO CORPORATION, 2013 ELECTORAL DISTRICT OF MARABELLA EAST

POLLING DIVISION	POLLING STATION	VOTES	CAST FOR EACH CAN	IDIDATE	REJECTED BALLOTS	VOTES CAST	ELECTORAL LIST
NUMBER	ADDRESS	JAGROOPSINGH, JEREMY I.L.P.	RAMDIN, KERN PHILLIP H. C.O.P.	SOOGRIM, ARNOLD RYAN P.N.M.	NUMBER AT EACH POLLING STATION	NUMBER AT EACH POLLING STATION	NUMBER OF NAMES ON LIST BY POLLING DIVISION
	TOTALS BROUGHT FORWARD	318	748	898	6	1,970	4,184
3962-02	MARABELLA COMMUNITY CENTRE MARKET STREET, MARABELLA.	38	89	71	0	198	
3963	HARMONY HALL PRESBYTERIAN SCHOOL GUARACARA TABAQUITE ROAD, (UNION HALL) MARABELLA.	21	87	196	3	307	591
3965	HARMONY HALL PRESBYTERIAN SCHOOL GUARACARA TABAQUITE ROAD, (UNION HALL) MARABELLA.	22	35	101	0	158	465
3981-01	MARABELLA GOVERNMENT PRIMARY SCHOOL FAHEY AVENUE, UNION PARK EAST, MARABELLA.	40	73	81	0	194	837
3981-02	MARABELLA GOVERNMENT PRIMARY SCHOOL FAHEY AVENUE, UNION PARK EAST, MARABELLA.	50	106	49	0	205	
	TOTALS	489	1,138	1,396	9	3,032	6,077

I hereby certify that the foregoing is a Statement of the Poll showing the number of votes cast for each Candidate, and do on this 22nd day of October, 2013 declare ARNOLD RYAN SOOGRIM elected.

HUBERT RAMNARINE
Returning Officer
Electoral District of MARABELLA EAST

ELECTIONS TO THE COUNCIL OF THE SAN FERNANDO CORPORATION, 2013 ELECTORAL DISTRICT OF MARABELLA SOUTH/VISTABELLA

POLLING DIVISION	POLLING STATION	VOTES	CAST FOR EACH CAN	DIDATE	REJECTED BALLOTS	VOTES CAST	ELECTORAL LIST
NUMBER	ADDRESS	LEE SING, RICARDO I.L.P.	MONTANO, PHILLIP STANISLAUS P.N.M.	RAMKHELAWAN, ERICKSON C.O.P.	NUMBER AT EACH POLLING STATION	NUMBER AT EACH POLLING STATION	NUMBER OF NAMES ON LIST BY POLLING DIVISION
4000	MARABELLA GIRLS' A.C. SCHOOL SOUTHERN MAIN ROAD, MARABELLA.	31	86	27	0	144	350
4005	MARABELLA GIRLS' A.C. SCHOOL SOUTHERN MAIN ROAD, MARABELLA.	41	92	54	0	187	496
4006	MARABELLA GIRLS' A.C. SCHOOL SOUTHERN MAIN ROAD, MARABELLA.	65	40	106	1	212	522
4025-01	MON REPOS REGIONAL COMPLEX 1-3 TYLER SMITH STREET, MON REPOS, SAN FERNANDO.	47	109	64	0	220	946
4025-02	MON REPOS REGIONAL COMPLEX 1-3 TYLER SMITH STREET, MON REPOS, SAN FERNANDO.	60	82	68	1	211	
4030	VISTABELLA REGIONAL COMPLEX NINTH STREET, OFF MANJACK STREET, VISTABELLA.	20	123	25	1	169	392
*4031-01	VISTABELLA REGIONAL COMPLEX NINTH STREET, OFF MANJACK STREET, VISTABELLA.	30	122	31	0	183	815
	TOTALS CARRIED FORWARD	294	654	375	3	1,326	3,521

^{* -} Polling Station where the ballots of Special Electors were intermixed (Rule 93, of the Election (Amendment) Rules, 1986).

ELECTIONS TO THE COUNCIL OF THE SAN FERNANDO CORPORATION, 2013 ELECTORAL DISTRICT OF MARABELLA SOUTH/VISTABELLA

POLLING DIVISION	POLLING STATION	VOTES CAST FOR EACH CANDIDATE			REJECTED BALLOTS	VOTES CAST	ELECTORAL LIST
NUMBER	ADDRESS	LEE SING, RICARDO I.L.P.	MONTANO, PHILLIP STANISLAUS P.N.M.	RAMKHELAWAN, ERICKSON C.O.P.	NUMBER AT EACH POLLING STATION	NUMBER AT EACH POLLING STATION	NUMBER OF NAMES ON LIST BY POLLING DIVISION
	TOTALS BROUGHT FORWARD	294	654	375	3	1,326	3,521
4031-02	VISTABELLA REGIONAL COMPLEX NINTH STREET, OFF MANJACK STREET, VISTABELLA.	43	71	58	1	173	
4035	VISTABELLA REGIONAL COMPLEX NINTH STREET, OFF MANJACK STREET, VISTABELLA.	42	86	42	0	170	391
4036	VISTABELLA PRESBYTERIAN SCHOOL CANE STREET, VISTABELLA.	71	121	97	2	291	654
4115	VISTABELLA REGIONAL COMPLEX NINTH STREET, OFF MANJACK STREET, VISTABELLA.	64	114	77	1	256	554
	TOTALS	514	1,046	649	7	2,216	5,120

I hereby certify that the foregoing is a Statement of the Poll showing the number of votes cast for each Candidate, and do on this 22nd day of October, 2013 declare PHILIP STANISLAUS MONTANO elected.

HUBERT RAMNARINE
Returning Officer
Electoral District of MARABELLA SOUTH/VISTABELLA

POLLING DIVISION	POLLING STATION	VOTES	VOTES CAST FOR EACH CANDIDATE			VOTES CAST	ELECTORAL LIST
NUMBER	ADDRESS	PARRIS, ROBERT P.N.M.	THOMAS, CARL JUNIOR I.L.P.	WEEKES, COLIN C.O.P.	NUMBER AT EACH POLLING STATION	NUMBER AT EACH POLLING STATION	NUMBER OF NAMES ON LIST BY POLLING DIVISION
3892-01	PLEASANTVILLE SECONDARY SCHOOL PLEASANTVILLE CIRCULAR ROAD, PLEASANTVILLE.	188	18	0	0	206	745
3892-02	PLEASANTVILLE SECONDARY SCHOOL PLEASANTVILLE CIRCULAR ROAD, PLEASANTVILLE.	184	20	10	0	214	
4052-01	PLEASANTVILLE SECONDARY SCHOOL PLEASANTVILLE CIRCULAR ROAD, PLEASANTVILLE.	120	14	23	0	157	791
4052-02	PLEASANTVILLE SECONDARY SCHOOL PLEASANTVILLE CIRCULAR ROAD, PLEASANTVILLE.	119	9	27	1	156	
4053	PLEASANTVILLE SECONDARY SCHOOL PLEASANTVILLE CIRCULAR ROAD, PLEASANTVILLE.	238	8	3	0	249	656
4054	PLEASANTVILLE GOVERNMENT SCHOOL PRINCE ALBERT STREET, PLEASANTVILLE.	62	32	58	0	152	335
4056	PLEASANTVILLE SECONDARY SCHOOL PLEASANTVILLE CIRCULAR ROAD, PLEASANTVILLE.	260	18	11	0	289	628
	TOTALS CARRIED FORWARD	1,171	119	132	1	1,423	3,155

ELECTIONS TO THE COUNCIL OF THE SAN FERNANDO CORPORATION, 2013 ELECTORAL DISTRICT OF PLEASANTVILLE

POLLING DIVISION	POLLING STATION	VOTES	VOTES CAST FOR EACH CANDIDATE			VOTES CAST	ELECTORAL LIST
NUMBER	ADDRESS	PARRIS, ROBERT P.N.M.	THOMAS, CARL JUNIOR I.L.P.	WEEKES, COLIN C.O.P.	NUMBER AT EACH POLLING STATION	NUMBER AT EACH POLLING STATION	NUMBER OF NAMES ON LIST BY POLLING DIVISION
	TOTALS BROUGHT FORWARD	1,171	119	132	1	1,423	3,155
4057-01	PLEASANTVILLE SECONDARY SCHOOL PLEASANTVILLE CIRCULAR ROAD, PLEASANTVILLE.	157	13	16	1	187	771
4057-02	PLEASANTVILLE SECONDARY SCHOOL PLEASANTVILLE CIRCULAR ROAD, PLEASANTVILLE.	139	11	24	0	174	
4058	SAN FERNANDO EAST SECONDARY SCHOOL PLEASANTVILLE, SAN FERNANDO.	302	23	10	2	337	696
4059	SAN FERNANDO EAST SECONDARY SCHOOL PLEASANTVILLE, SAN FERNANDO.	317	20	5	0	342	720
*4062	SAN FERNANDO EAST SECONDARY SCHOOL PLEASANTVILLE, SAN FERNANDO.	155	20	45	0	220	263
	TOTALS	2,241	206	232	4	2,683	5,605

^{* -} Polling Station where the ballots of Special Electors were intermixed (Rule 93, of the Election (Amendment) Rules, 1986).

I hereby certify that the foregoing is a Statement of the Poll showing the number of votes cast for each Candidate, and do on this 22nd day of October, 2013 declare ROBERT PARRIS elected.

BARBARA RAYMOND
Returning Officer
Electoral District of PLEASANTVILLE

ELECTIONS TO THE COUNCIL OF THE SAN FERNANDO CORPORATION, 2013 ELECTORAL DISTRICT OF COCOYEA/TAROUBA

POLLING DIVISION	POLLING STATION	VOTES	CAST FOR EACH CAN	DIDATE	REJECTED BALLOTS	VOTES CAST	ELECTORAL LIST
NUMBER	ADDRESS	DONAWA, RONDELL ADRIAN P.N.M.	DOUGLAS, LEIBA I.L.P.	HEERALAL, TERRENCE C.O.P.	NUMBER AT EACH POLLING STATION	NUMBER AT EACH POLLING STATION	NUMBER OF NAMES ON LIST BY POLLING DIVISION
3886	COCOYEA GOVERNMENT SCHOOL FORRES AVENUE, COCOYEA.	129	12	21	0	162	376
3887	COCOYEA GOVERNMENT SCHOOL FORRES AVENUE, COCOYEA.	152	13	14	0	179	420
*3888	COCOYEA GOVERNMENT SCHOOL FORRES AVENUE, COCOYEA.	212	46	55	1	314	604
3889-01	PLEASANTVILLE SECONDARY SCHOOL PLEASANTVILLE CIRCULAR ROAD, PLEASANTVILLE.	125	26	46	0	197	951
3889-02	PLEASANTVILLE SECONDARY SCHOOL PLEASANTVILLE CIRCULAR ROAD, PLEASANTVILLE.	121	33	57	2	213	
3980	MARABELLA GOV'T PRIMARY SCHOOL FAHEY AVENUE, UNION PARK EAST, MARABELLA.	28	26	115	0	169	386
3985	MARABELLA GOV'T PRIMARY SCHOOL FAHEY AVENUE, UNION PARK EAST, MARABELLA.	41	50	71	0	162	427
	TOTALS CARRIED FORWARD	808	206	379	3	1,396	3,164

^{* -} Polling Station where the ballots of Special Electors were intermixed (Rule 93, of the Election (Amendment) Rules, 1986).

ELECTIONS TO THE COUNCIL OF THE SAN FERNANDO CORPORATION, 2013 ELECTORAL DISTRICT OF COCOYEA/TAROUBA

POLLING DIVISION	POLLING STATION	VOTES CAST FOR EACH CANDIDATE			REJECTED BALLOTS	VOTES CAST	ELECTORAL LIST
NUMBER	ADDRESS	DONAWA, RONDELL ADRIAN P.N.M.	DOUGLAS, LEIBA I.L.P.	HEERALAL, TERRENCE C.O.P.	NUMBER AT EACH POLLING STATION	NUMBER AT EACH POLLING STATION	NUMBER OF NAMES ON LIST BY POLLING DIVISION
	TOTALS BROUGHT FORWARD	808	206	379	3	1,396	3,164
3986-01	MARABELLA GOV'T PRIMARY SCHOOL FAHEY AVENUE, UNION PARK EAST, MARABELLA.	75	35	99	0	209	860
3986-02	MARABELLA GOV'T PRIMARY SCHOOL FAHEY AVENUE, UNION PARK EAST, MARABELLA.	43	42	106	0	191	
3987-01	MARABELLA FAMILY CRISIS CENTRE 62 UNION PARK, MARABELLA.	170	30	233	0	433	1,431
3987-02	MARABELLA FAMILY CRISIS CENTRE 62 UNION PARK, MARABELLA.	140	42	260	0	442	
4012	COCOYEA GOVERNMENT SCHOOL FORRES AVENUE, COCOYEA.	249	28	33	2	312	672
	TOTALS	1,485	383	1,110	5	2,983	6,127

I hereby certify that the foregoing is a Statement of the Poll showing the number of votes cast for each Candidate, and do on this 22nd day of October, 2013 declare RONDELL ADRIAN DONAWA elected.

BARBARA RAYMOND
Returning Officer
Electoral District of COCOYEA/TAROUBA

ELECTIONS TO THE COUNCIL OF THE SAN FERNANDO CORPORATION, 2013 ELECTORAL DISTRICT OF MON REPOS/NAVET

POLLING DIVISION	POLLING STATION	VOTES CAST FOR	EACH CANDIDATE	REJECTED BALLOTS	VOTES CAST	ELECTORAL LIST
NUMBER	ADDRESS	JAGESSAR, BENISON JARED C.O.P.	JOSEPH, SHAKA DANIEL P.N.M.	NUMBER AT EACH POLLING STATION	NUMBER AT EACH POLLING STATION	NUMBER OF NAMES ON LIST BY POLLING DIVISION
4010	COCOYEA COMMUNITY CENTRE ST. ANDREWS PARK WEST, COCOYEA.	18	231	1	250	564
4013	COCOYEA GOVERNMENT PRIMARY SCHOOL FORRES AVENUE, COCOYEA.	13	78	0	91	200
4015	COCOYEA COMMUNITY CENTRE ST. ANDREWS PARK WEST, COCOYEA.	20	164	0	184	520
4020	COCOYEA COMMUNITY CENTRE ST. ANDREWS PARK WEST, COCOYEA.	38	250	0	288	608
4040	LION'S CIVIC CENTRE CORNER CIRCULAR RD. & MC GILLIVERY ST., MON REPOS, SAN FERNANDO.	26	129	1	156	380
4041	LION'S CIVIC CENTRE CORNER CIRCULAR RD. & MC GILLIVERY ST., MON REPOS, SAN FERNANDO.	21	149	1	171	413
	TOTALS CARRIED FORWARD	136	1,001	3	1,140	2,685

ELECTIONS TO THE COUNCIL OF THE SAN FERNANDO CORPORATION, 2013 ELECTORAL DISTRICT OF MON REPOS/NAVET

POLLING DIVISION	POLLING STATION	VOTES CAST FOR	EACH CANDIDATE	REJECTED BALLOTS	VOTES CAST	ELECTORAL LIST
NUMBER	ADDRESS	JAGESSAR, BENISON JARED C.O.P.	JOSEPH, SHAKA DANIEL P.N.M.	NUMBER AT EACH POLLING STATION	NUMBER AT EACH POLLING STATION	NUMBER OF NAMES ON LIST BY POLLING DIVISION
	TOTALS BROUGHT FORWARD	136	1,001	3	1,140	2,685
4045	MON REPOS R.C. SCHOOL TORRANCE STREET, MON REPOS, SAN FERNANDO.	49	86	1	136	369
4046	MON REPOS R.C. SCHOOL TORRANCE STREET, MON REPOS, SAN FERNANDO.	17	61	0	78	179
4049	MON REPOS R.C. SCHOOL TORRANCE STREET, MON REPOS, SAN FERNANDO.	23	123	0	146	345
4050	MON REPOS R.C. SCHOOL TORRANCE STREET, MON REPOS, SAN FERNANDO.	20	262	2	284	698
4051	SAN FERNANDO EAST SECONDARY SCHOOL PLEASANTVILLE, SAN FERNANDO.	36	224	2	262	728
*4100	PRESENTATION COLLEGE CARIB STREET, SAN FERNANDO.	37	110	0	147	217
	TOTALS	318	1,867	8	2,193	5,221

^{* -} Polling Station where the ballots of Special Electors were intermixed (Rule 93, of the Election (Amendment) Rules, 1986).

ELECTIONS TO THE COUNCIL OF THE SAN FERNANDO CORPORATION, 2013 ELECTORAL DISTRICT OF MON REPOS/NAVET

POLLING DIVISION	POLLING STATION	VOTES CAST FOR	REJECTED BALLOTS	VOTES CAST	ELECTORAL LIST	
NUMBER	ADDRESS	JAGESSAR, JOSEPH, BENISON JARED SHAKA DANIEL C.O.P. P.N.M.		NUMBER AT EACH POLLING STATION	NUMBER AT EACH POLLING STATION	NUMBER OF NAMES ON LIST BY POLLING DIVISION
	TOTALS BROUGHT FORWARD	318	1,867	8	2,193	5,221
4101	PRESENTATION COLLEGE CARIB STREET, SAN FERNANDO.	53	105	0	158	392
4105	PRESENTATION COLLEGE CARIB STREET, SAN FERNANDO.	43	152	1	196	412
	TOTALS	414	2,124	9	2,547	6,025

I hereby certify that the foregoing is a Statement of the Poll showing the number of votes cast for each Candidate, and do on this 22nd day of October, 2013 declare SHAKA DANIEL JOSEPH elected.

BARBARA RAYMOND
Returning Officer
Electoral District of MON REPOS/NAVET

ELECTIONS TO THE COUNCIL OF THE SAN FERNANDO CORPORATION, 2013 ELECTORAL DISTRICT OF SPRINGVALE/PARADISE

POLLING DIVISION	POLLING STATION	VOTES	VOTES CAST FOR EACH CANDIDATE			VOTES CAST	ELECTORAL LIST
NUMBER	ADDRESS	DES VIGNES, NATALIE I.L.P.	JOSEPH, NAIGUM DUMAS P.N.M.	LANS-ZURCHER, PATRICIA N.M. C.O.P.	NUMBER AT EACH POLLING STATION	NUMBER AT EACH POLLING STATION	NUMBER OF NAMES ON LIST BY POLLING DIVISION
4110	VISTABELLA PRESBYTERIAN SCHOOL CANE FARM, VISTABELLA.	49	148	52	2	251	628
4120	SAN FERNANDO METHODIST PRIMARY SCHOOL MON CHAGRIN STREET, SAN FERNANDO.	54	128	97	2	281	603
4125	SAN FERNANDO METHODIST PRIMARY SCHOOL MON CHAGRIN STREET, SAN FERNANDO.	42	156	80	1	279	625
*4130	TRINZUELA TECHNICAL AND VOCATIONAL COLLEGE BUILDING F, ADMINISTRATION, 75-79 CHACON ST. SAN FERNANDO.	18	101	15	1	135	201
4135	TRINZUELA TECHNICAL AND VOCATIONAL COLLEGE BUILDING C, ADMINISTRATION, 74 CHACON ST. SAN FERNANDO.	39	92	24	0	155	289
4140	SAN FERNANDO METHODIST PRIMARY SCHOOL MON CHAGRIN STREET, SAN FERNANDO.	10	28	27	1	66	161
	TOTALS CARRIED FORWARD	212	653	295	7	1,167	2,507

^{* -} Polling Station where the ballots of Special Electors were intermixed (Rule 93, of the Election (Amendment) Rules, 1986).

ELECTIONS TO THE COUNCIL OF THE SAN FERNANDO CORPORATION, 2013 ELECTORAL DISTRICT OF SPRINGVALE/PARADISE

POLLING DIVISION	POLLING STATION	VOTES	VOTES CAST FOR EACH CANDIDATE			VOTES CAST	ELECTORAL LIST
NUMBER	ADDRESS	DES VIGNES, NATALIE I.L.P.	JOSEPH, NAIGUM DUMAS P.N.M.	LANS-ZURCHER, PATRICIA N.M. C.O.P.	NUMBER AT EACH POLLING STATION	NUMBER AT EACH POLLING STATION	NUMBER OF NAMES ON LIST BY POLLING DIVISION
	TOTALS BROUGHT FORWARD	212	653	295	7	1,167	2,507
4145	SAN FERNANDO BOYS' R.C. SCHOOL HARRIS PROMENADE, SAN FERNANDO.	6	7	4	0	17	49
4150	SAN FERNANDO BOYS' R.C. SCHOOL HARRIS PROMENADE, SAN FERNANDO.	15	16	12	2	45	97
4151-01	SAN FERNANDO GIRLS' ANGLICAN SCHOOL POUCHET STREET, (OFF RUSHWORTH STREET), SAN FERNANDO.	32	230	33	0	295	1,837
4151-02	SAN FERNANDO GIRLS' ANGLICAN SCHOOL POUCHET STREET, (OFF RUSHWORTH STREET), SAN FERNANDO.	59	257	17	0	333	
4151-03	SAN FERNANDO GIRLS' ANGLICAN SCHOOL POUCHET STREET, (OFF RUSHWORTH STREET), SAN FERNANDO.	57	246	19	0	322	
4155	SAN FERNANDO BOYS' R.C. SCHOOL HARRIS PROMENADE, SAN FERNANDO.	17	42	42	1	102	283
	TOTALS	398	1,451	422	10	2,281	4,773

ELECTIONS TO THE COUNCIL OF THE SAN FERNANDO CORPORATION, 2013 ELECTORAL DISTRICT OF SPRINGVALE/PARADISE

POLLING DIVISION	POLLING STATION	VOTES CAST FOR EACH CANDIDATE			REJECTED BALLOTS	VOTES CAST	ELECTORAL LIST
NUMBER	ADDRESS	DES VIGNES, NATALIE I.L.P.	JOSEPH, NAIGUM DUMAS P.N.M.	LANS-ZURCHER, PATRICIA N.M. C.O.P.	NUMBER AT EACH POLLING STATION	NUMBER AT EACH POLLING STATION	NUMBER OF NAMES ON LIST BY POLLING DIVISION
	TOTALS BROUGHT FORWARD	398	1,451	422	10	2,281	4,773
4160	SAN FERNANDO BOYS' R.C. SCHOOL HARRIS PROMENADE, SAN FERNANDO.	32	47	60	0	139	333
4175	SAN FERNANDO S.D.A. PRIMARY SCHOOL POUCHET STREET, SAN FERNANDO.	26	45	60	1	132	319
	TOTALS	456	1,543	542	11	2,552	5,425

I hereby certify that the foregoing is a Statement of the Poll showing the number of votes cast for each Candidate, and do on this 22nd day of October, 2013 declare NAIGUM DUMAS JOSEPH elected.

EDDISON RAMDEEN
Returning Officer
Electoral District of SPRINGVALE/PARADISE

ELECTIONS TO THE COUNCIL OF THE SAN FERNANDO CORPORATION, 2013 ELECTORAL DISTRICT OF LES EFFORTS WEST/LA ROMAIN

POLLING DIVISION	POLLING STATION	VOTES CAST FOR EACH CANDIDATE			REJECTED BALLOTS	VOTES CAST	ELECTORAL LIST
NUMBER	ADDRESS	RAGHUNANAN, JANKEE C.O.P.	SITAHAL, ANDRE I.L.P.	WILLIAMS, ANDERSON ANDELL A. JR. P.N.M.	NUMBER AT EACH POLLING STATION	NUMBER AT EACH POLLING STATION	NUMBER OF NAMES ON LIST BY POLLING DIVISION
3766	WATERMAN'S PREPARATORY SCHOOL 47-50 MUSKIT CIRCULAR DRIVE, LA ROMAINE.	73	34	43	0	150	308
3786-01	LA ROMAINE R.C. SCHOOL VICTORIA STREET EXT., LA ROMAINE (OPPOSITE HEALTH CENTRE).	54	38	68	0	160	823
3786-02	LA ROMAINE R.C. SCHOOL VICTORIA STREET EXT., LA ROMAINE (OPPOSITE HEALTH CENTRE).	89	25	66	0	180	
3875	SAN FERNANDO CENTRAL SECONDARY SCHOOL (MODERN SEC.) TODD STREET, SAN FERNANDO.	126	30	118	2	276	566
3876	GULF VIEW COMMUNITY CENTRE RECREATON AVENUE, GULF VIEW, LA ROMAINE.	105	67	100	1	273	494
3878	SAN FERNANDO CENTRAL SECONDARY SCHOOL (MODERN SEC.) TODD STREET, SAN FERNANDO.	53	36	111	0	200	440
	TOTALS CARRIED FORWARD	500	230	506	3	1,239	2,631

ELECTIONS TO THE COUNCIL OF THE SAN FERNANDO CORPORATION, 2013 ELECTORAL DISTRICT OF LES EFFORTS WEST/LA ROMAIN

POLLING DIVISION	POLLING STATION	VOTES	CAST FOR EACH CAN	IDIDATE	REJECTED BALLOTS	VOTES CAST	ELECTORAL LIST
NUMBER	ADDRESS	RAGHUNANAN, JANKEE C.O.P.	SITAHAL, ANDRE I.L.P.	WILLIAMS, ANDERSON ANDELL A. JR. P.N.M.	NUMBER AT EACH POLLING STATION	NUMBER AT EACH POLLING STATION	NUMBER OF NAMES ON LIST BY POLLING DIVISION
	TOTALS BROUGHT FORWARD	500	230	506	3	1,239	2,631
3879	SAN FERNANDO CENTRAL SECONDARY SCHOOL (MODERN SEC.) TODD STREET, SAN FERNANDO.	137	57	53	0	247	519
3880	GULF VIEW COMMUNITY CENTRE RECREATON AVENUE, GULF VIEW, LA ROMAINE.	136	43	117	0	296	612
3881	GULF VIEW COMMUNITY CENTRE RECREATON AVENUE, GULF VIEW, LA ROMAINE.	144	71	63	1	279	573
*4180	SAN FERNANDO WEST SECONDARY SCHOOL FARAH STREET, SAN FERNANDO.	22	16	48	0	86	182
4181-01	SAN FERNANDO WEST SECONDARY SCHOOL FARAH STREET, SAN FERNANDO.	41	46	84	0	171	740
4181-02	SAN FERNANDO WEST SECONDARY SCHOOL FARAH STREET, SAN FERNANDO.	45	31	87	2	165	
	TOTALS	1,025	494	958	6	2,483	5,257

^{* -} Polling Station where the ballots of Special Electors were intermixed (Rule 93, of the Election (Amendment) Rules, 1986).

ELECTIONS TO THE COUNCIL OF THE SAN FERNANDO CORPORATION, 2013 ELECTORAL DISTRICT OF LES EFFORTS WEST/LA ROMAIN

POLLING DIVISION	POLLING STATION	VOTES	CAST FOR EACH CAN	REJECTED BALLOTS	VOTES CAST	ELECTORAL LIST	
NUMBER	ADDRESS	RAGHUNANAN, JANKEE C.O.P.	SITAHAL, ANDRE I.L.P.	NUMBER AT EACH POLLING STATION	NUMBER AT EACH POLLING STATION	NUMBER OF NAMES ON LIST BY POLLING DIVISION	
4182	TOTALS BROUGHT FORWARD SAN FERNANDO WEST SECONDARY SCHOOL FARAH STREET, SAN FERNANDO.	1,025 30	6 0	2,483 113	5,257 312		
	TOTALS	1,055	518	1,017	6	2,596	5,569

I hereby certify that the foregoing is a Statement of the Poll showing the number of votes cast for each Candidate, and do on this 22nd day of October, 2013 declare JANKEE RAGHUNANAN elected.

EDDISON RAMDEEN
Returning Officer
Electoral District of LES EFFORTS WEST/LA ROMAIN

ELECTIONS TO THE COUNCIL OF THE SAN FERNANDO CORPORATION, 2013 ELECTORAL DISTRICT OF LES EFFORTS EAST/CIPERO

POLLING DIVISION	POLLING STATION	VOTES CA	AST FOR EACH CAND	IDATE	REJECTED BALLOTS	VOTES CAST	ELECTORAL LIST
NUMBER	ADDRESS	ALI, SHERRIE HAMIDAN LORNA P.N.M.	BISNATH, JUNIOR C.O.P.	DOPSON, MARLON SEAN HILARY I.L.P.	NUMBER AT EACH POLLING STATION	NUMBER AT EACH POLLING STATION	NUMBER OF NAMES ON LIST BY POLLING DIVISION
4055	COFFEE BOYS' A.C. SCHOOL 29, COOPER STREET, SAN FERNANDO.	141	33	31	2	207	515
4060	COFFEE BOYS' A.C. SCHOOL 29, COOPER STREET, SAN FERNANDO.	64	18	12	0	94	225
4061	COFFEE BOYS' A.C. SCHOOL 29, COOPER STREET, SAN FERNANDO.	82	7	24	0	113	267
4065	ANSTEY MEMORIAL GIRLS' A.C. SCHOOL DRAYTON STREET, SAN FERNANDO.	113	28	32	0	173	376
4070	ANSTEY MEMORIAL GIRLS' A.C. SCHOOL DRAYTON STREET, SAN FERNANDO.	52	47	27	0	126	285
4075	SAN FERNANDO GIRLS' GOV'T SCHOOL 84, RUSHWORTH STREET, SAN FERNANDO.	109	42	32	0	183	446
	TOTALS CARRIED FORWARD	561	175	158	2	896	2,114

ELECTIONS TO THE COUNCIL OF THE SAN FERNANDO CORPORATION, 2013 ELECTORAL DISTRICT OF LES EFFORTS EAST/CIPERO

POLLING DIVISION	POLLING STATION	VOTES CA	AST FOR EACH CAND	IDATE	REJECTED BALLOTS	VOTES CAST	ELECTORAL LIST
NUMBER	ADDRESS	ALI, BISNATH, DOPSON, SHERRIE HAMIDAN LORNA JUNIOR MARLON SEAN HILARY P.N.M. C.O.P. I.L.P.		NUMBER AT EACH POLLING STATION	NUMBER AT EACH POLLING STATION	NUMBER OF NAMES ON LIST BY POLLING DIVISION	
	TOTALS BROUGHT FORWARD	561	175	158	2	896	2,114
4080	SAN FERNANDO GIRLS' GOV'T SCHOOL 84, RUSHWORTH STREET, SAN FERNANDO.	48	16	9	0	73	171
4085	GRANT MEMORIAL PRESBYTERIAN SCHOOL COFFEE STREET, SAN FERNANDO.	93	25	13	0	131	273
4090	GRANT MEMORIAL PRESBYTERIAN SCHOOL COFFEE STREET, SAN FERNANDO.	119	22	22	2	165	348
*4165	GRANT MEMORIAL PRESBYTERIAN SCHOOL COFFEE STREET, SAN FERNANDO.	59	46	15	0	120	191
4170	SAN FERNANDO GIRLS' GOV'T SCHOOL 84, RUSHWORTH STREET, SAN FERNANDO.	61	74	28		163	349
4185	ASJA GIRLS' COLLEGE TODD STREET, SAN FERNANDO.	34	82	30	2	148	281
	TOTALS	975	440	275	6	1,696	3,727

^{* -} Polling Station where the ballots of Special Electors were intermixed (Rule 93, of the Election (Amendment) Rules, 1986).

ELECTIONS TO THE COUNCIL OF THE SAN FERNANDO CORPORATION, 2013 ELECTORAL DISTRICT OF LES EFFORTS EAST/CIPERO

POLLING DIVISION	POLLING STATION	VOTES CA	AST FOR EACH CAND	IDATE	REJECTED BALLOTS	VOTES CAST	ELECTORAL LIST
NUMBER	ADDRESS	ALI, BISNATH, DOPSON, MARLON SEAN HILARY P.N.M. C.O.P. I.L.P.		NUMBER AT EACH POLLING STATION	NUMBER AT EACH POLLING STATION	NUMBER OF NAMES ON LIST BY POLLING DIVISION	
	TOTALS BROUGHT FORWARD	975	440	275	6	1,696	3,727
4186	ASJA GIRLS' COLLEGE TODD STREET, SAN FERNANDO.	38	56	31	1	126	273
4190	SAN FERNANDO BOYS' GOVERNMENT SCHOOL CRICHLOW STREET SAN FERNANDO.	77	55	29	0	161	358
4191	SAN FERNANDO BOYS' GOVERNMENT SCHOOL CRICHLOW STREET SAN FERNANDO.	70	85	37	1	193	490
4195	SAN FERNANDO BOYS' GOVERNMENT SCHOOL CRICHLOW STREET SAN FERNANDO.	39 32 1		14	0	85	204
	TOTALS	1,199	668	386	8	2,261	5,052

I hereby certify that the foregoing is a Statement of the Poll showing the number of votes cast for each Candidate, and do on this 22nd day of October, 2013 declare SHERRIE HAMIDAN LORNA ALI elected.

EDDISON RAMDEEN
Returning Officer
Electoral District of Les Efforts East/Cipero

POLLING DIVISION	POLLING STATION	VOTES	CAST FOR EACH CAN	DIDATE	REJECTED BALLOTS	VOTES CAST	ELECTORAL LIST
NUMBER	ADDRESS	CASTELLANO, MICHAEL P.N.M.	HOLLINGSWORTH, MARTIN C.O.P.	JENNINGS, DONNA I.L.P.	NUMBER AT EACH POLLING STATION	NUMBER AT EACH POLLING STATION	NUMBER OF NAMES ON LIST BY POLLING DIVISION
1936-01	HOLY CROSS COLLEGE FARIA AVENUE, CALVARY HILL, ARIMA.	91	25	65	1	182	846
1936-02	HOLY CROSS COLLEGE FARIA AVENUE, CALVARY HILL, ARIMA.	96	96 32 48		1	177	
1938	HOLY CROSS COLLEGE FARIA AVENUE, CALVARY HILL, ARIMA.	113	33	42	1	189	398
1946	HOLY CROSS COLLEGE FARIA AVENUE, CALVARY HILL, ARIMA.	56	40	42	0	138	359
1995	ARIMA GIRLS' GOVERNMENT SCHOOL ST. JOSEPH STREET, ARIMA.	136	19	48	0	203	535
1996	ARIMA GIRLS' GOVERNMENT SCHOOL ST. JOSEPH STREET, ARIMA.	134 29 44		1	208	514	
	TOTALS	626	178	289	4	1,097	2,652

ELECTIONS TO THE COUNCIL OF THE ARIMA CORPORATION, 2013 ELECTORAL DISTRICT OF CALVARY

POLLING DIVISION	POLLING STATION	VOTES	CAST FOR EACH CAN	IDIDATE	REJECTED BALLOTS	VOTES CAST	ELECTORAL LIST
NUMBER	ADDRESS	CASTELLANO, MICHAEL P.N.M.	HOLLINGSWORTH, MARTIN C.O.P.	JENNINGS, DONNA I.L.P.	NUMBER AT EACH POLLING STATION	NUMBER AT EACH POLLING STATION	NUMBER OF NAMES ON LIST BY POLLING DIVISION
	TOTALS BOUGHT FORWARD	626	178	4	1,097	2,652	
*2000-01	ARIMA GIRLS' GOVERNMENT SCHOOL ST. JOSEPH STREET, ARIMA.	118	41	50	2	211	867
2000-02	ARIMA GIRLS' GOVERNMENT SCHOOL ST. JOSEPH STREET, ARIMA.	78	1	173	e e		
	TOTALS	822	246	406	7	1,481	3,519

^{* -} Polling Station where the ballots of Special Electors were intermixed (Rule 93, of the Election (Amendment) Rules, 1986).

I hereby certify that the foregoing is a Statement of the Poll showing the number of votes cast for each Candidate, and do on this 22nd day of October, 2013 declare MICHAEL CASTELLANO elected.

DAPHNE MOORE
Returning Officer
Electoral District of CALVARY

ELECTIONS TO THE COUNCIL OF THE ARIMA CORPORATION, 2013 ELECTORAL DISTRICT OF ARIMA NORTHEAST

POLLING DIVISION	POLLING STATION	VOTES	CAST FOR EACH CANE	DIDATE	REJECTED BALLOTS	VOTES CAST	ELECTORAL LIST
NUMBER	ADDRESS	ALLEYNE, ALLISON CHRISTINA I.L.P.	BERNARD, JULIET HILARY P.N.M.	CEDENO-METIVIER, PATRICIA C.O.P.	NUMBER AT EACH POLLING STATION	NUMBER AT EACH POLLING STATION	NUMBER OF NAMES ON LIST BY POLLING DIVISION
1937	HOLY CROSS COLLEGE FARIA AVENUE, CALVARY HILL, ARIMA.	77	120	52	1	250	522
2005	ARIMA BOYS' R.C. SCHOOL SANCHEZ STREET, ARIMA.	48	116	85	0	249	571
2010	ARIMA BOYS' R.C. SCHOOL SANCHEZ STREET, ARIMA.	12	57	33	0	102	262
2015	ARIMA GIRLS' R.C. PRIMARY SCHOOL CORNER CHURCH AND WOODFORD STREETS, ARIMA.	16	22	15	0	53	179
2020	ARIMA GIRLS' R.C. PRIMARY SCHOOL CORNER CHURCH AND WOODFORD STREETS, ARIMA.	29	86	23	2	140	354
*2025	ARIMA BOYS' R.C. SCHOOL SANCHEZ STREET, ARIMA.	23	43	31	0	97	162
2030	ARIMA HINDU PRIMARY SCHOOL TEMPLE STREET, ARIMA.	29	89	54	1	173	430
	TOTALS CARRIED FORWARD	234	533	293	4	1,064	2,480

^{* -} Polling Station where the ballots of Special Electors were intermixed (Rule 93, of the Election (Amendment) Rules, 1986).

ELECTIONS TO THE COUNCIL OF THE ARIMA CORPORATION, 2013 ELECTORAL DISTRICT OF ARIMA NORTHEAST

POLLING DIVISION	POLLING STATION	VOTES	S CAST FOR EACH CANE	DIDATE	REJECTED BALLOTS	VOTES CAST	ELECTORAL LIST
NUMBER	ADDRESS	ALLEYNE, ALLISON CHRISTINA I.L.P.	NUMBER AT EACH POLLING STATION	NUMBER AT EACH POLLING STATION	NUMBER OF NAMES ON LIST BY POLLING DIVISION		
2040 2096-01	TOTALS BOUGHT FORWARD ARIMA CENTRAL SECONDARY SCHOOL ROBERT STREET, ARIMA. ARIMA CENTENARY GOV'T PRIMARY SCHOOL EL CARMEN STREET, ARIMA.	234 51 39	533 137 114	293 66 42	4 0	1,064 254 196	2,480 549 1,010
2096-02	ARIMA. ARIMA CENTENARY GOV'T PRIMARY SCHOOL EL CARMEN STREET, ARIMA.	50	0	224			
	TOTALS	374	886	473	5	1,738	4,039

I hereby certify that the foregoing is a Statement of the Poll showing the number of votes cast for each Candidate, and do on this 22nd day of October, 2013 declare JULIET HILARY BERNARD elected.

DAPHNE MOORE
Returning Officer
Electoral District of ARIMA NORTHEAST

ELECTIONS TO THE COUNCIL OF THE ARIMA CORPORATION, 2013 ELECTORAL DISTRICT OF ARIMA WEST/O'MEARA

POLLING DIVISION	POLLING STATION	VOTE	S CAST FOR EACH CAN	DIDATE	REJECTED BALLOTS	VOTES CAST	ELECTORAL LIST
NUMBER	ADDRESS	CUPID, WAYNE ANTON C.O.P.	DAVIS, RICHARDSON-SPENCER, JOANN ROSALINE P.N.M. I.L.P.		NUMBER AT EACH POLLING STATION	NUMBER AT EACH POLLING STATION	NUMBER OF NAMES ON LIST BY POLLING DIVISION
1961-01	MALABAR R.C. PRIMARY SCHOOL SUBERO STREET, ARIMA.	39	95	69	2	205	1,073
1961-02	MALABAR R.C. PRIMARY SCHOOL SUBERO STREET, ARIMA.	40	93	71	0	204	
1979-01	MALABAR R.C. PRIMARY SCHOOL SUBERO STREET, ARIMA.	53	77	66	1	197	919
1979-02	MALABAR R.C. PRIMARY SCHOOL SUBERO STREET, ARIMA.	68	82	40	0	190	
1985-01	ARIMA BOYS' GOV'T PRIMARY SCHOOL KING STREET, ARIMA.	39	92	33	0	164	746
1985-02	ARIMA BOYS' GOV'T PRIMARY SCHOOL KING STREET, ARIMA.	33	77	44	0	154	
1990	ARIMA NORTH SECONDARY SCHOOL ARIMA OLD ROAD, ARIMA.	20	236	64	0	320	678
	TOTALS CARRIED FORWARD	292	752	387	3	1,434	3,416

ELECTIONS TO THE COUNCIL OF THE ARIMA CORPORATION, 2013 ELECTORAL DISTRICT OF ARIMA WEST/O'MEARA

POLLING DIVISION	POLLING STATION	VOTE	S CAST FOR EACH CAN	DIDATE	REJECTED BALLOTS	VOTES CAST	ELECTORAL LIST
NUMBER	ADDRESS	CUPID, WAYNE ANTON C.O.P.	DAVIS, ANTHONY P.N.M.	NUMBER AT EACH POLLING STATION	NUMBER AT EACH POLLING STATION	NUMBER OF NAMES ON LIST BY POLLING DIVISION	
*1991	TOTALS BOUGHT FORWARD ARIMA NORTH SECONDARY SCHOOL ARIMA OLD ROAD, ARIMA.	292 23	752 124	3	1,434 187	3,416 426	
	TOTALS	315	876	427	3	1,621	3,842

^{* -} Polling Station where the ballots of Special Electors were intermixed (Rule 93, of the Election (Amendment) Rules, 1986).

I hereby certify that the foregoing is a Statement of the Poll showing the number of votes cast for each Candidate, and do on this 22nd day of October, 2013 declare ANTHONY DAVIS elected.

DAPHNE MOORE
Returning Officer
Electoral District of ARIMA WEST / O'MEARA

ELECTIONS TO THE COUNCIL OF THE ARIMA CORPORATION, 2013 ELECTORAL DISTRICT OF ARIMA CENTRAL

POLLING DIVISION	POLLING STATION		VOTES CAST FOR	EACH CANDIDATE		REJECTED BALLOTS	VOTES CAST	ELECTORAL LIST
NUMBER	ADDRESS	JENNINGS, CLINTON I.L.P.	MAHABIR, VEDYA C.O.P.	MORRIS-JULIAN, LISA ROXANNE P.N.M.	VIDALE, AKINS M.S.J.	NUMBER AT EACH POLLING STATION	NUMBER AT EACH POLLING STATION	NUMBER OF NAMES ON LIST BY POLLING DIVISION
1975	ARIMA REGIONAL LIFE CENTRE MALABAR ROAD, ARIMA.	52	64	118	7	0	241	502
*1976-01	ARIMA NEW GOVERNMENT SCHOOL BUENA VISTA BOULEVARD, ARIMA.	43	35	130	3	2	213	787
1976-02	ARIMA NEW GOVERNMENT SCHOOL BUENA VISTA BOULEVARD, ARIMA.	44	19	85	2	0	150	
1980	ARIMA NEW GOVERNMENT SCHOOL BUENA VISTA BOULEVARD, ARIMA.	71	79	104	6	0	260	658
1981	MALABAR R.C. PRIMARY SCHOOL SUBERO STREET, ARIMA.	66	130	90	7	2	295	578
1982	ARIMA NEW GOVERNMENT SCHOOL BUENA VISTA BOULEVARD, ARIMA.	44	42	155	5	0	246	655
	TOTALS	320	369	682	30	4	1,405	3,180

^{* -} Polling Station where the ballots of Special Electors were intermixed (Rule 93, of the Election (Amendment) Rules, 1986).

ELECTIONS TO THE COUNCIL OF THE ARIMA CORPORATION, 2013 ELECTORAL DISTRICT OF ARIMA CENTRAL

POLLING DIVISION	POLLING STATION		VOTES CAST FOR	EACH CANDIDATE		REJECTED BALLOTS	VOTES CAST	ELECTORAL LIST
NUMBER	ADDRESS	JENNINGS, CLINTON I.L.P.	MAHABIR, VEDYA C.O.P.	MORRIS-JULIAN, LISA ROXANNE P.N.M.	VIDALE, AKINS M.S.J.	NUMBER AT EACH POLLING STATION	NUMBER AT EACH POLLING STATION	NUMBER OF NAMES ON LIST BY POLLING DIVISION
	TOTALS BOUGHT FORWARD	320	369	682	30	4	1,405	3,180
2041-01	ARIMA CENTRAL SECONDARY SCHOOL ROBERT STREET, ARIMA.	43	38	93	3	1	178	888
2041-02	ARIMA CENTRAL SECONDARY SCHOOL ROBERT STREET, ARIMA.	34	40	123	2	0	199	
	TOTALS	397	447	898	35	5	1,782	4,068

I hereby certify that the foregoing is a Statement of the Poll showing the number of votes cast for each Candidate, and do on this 22nd day of October, 2013 declare LISA ROXANNE MORRIS-JULIAN elected.

DAPHNE MOORE
Returning Officer
Electoral District of ARIMA CENTRAL

ELECTIONS TO THE COUNCIL OF THE ARIMA CORPORATION, 2013 ELECTORAL DISTRICT OF MALABAR NORTH

POLLING DIVISION	POLLING STATION	VOTES	CAST FOR EACH CAN	IDIDATE	REJECTED BALLOTS	VOTES CAST	ELECTORAL LIST
NUMBER	ADDRESS	EDWARDS, KIERON C.O.P.	MARCELLE, ANGELO MARVIN I.L.P.	SHAFFIE-RAMCHARAN, LINETTE P.N.M.	NUMBER AT EACH POLLING STATION	NUMBER AT EACH POLLING STATION	NUMBER OF NAMES ON LIST BY POLLING DIVISION
1965-01	UPPER MALABAR COMMUNITY CENTRE MALABAR ROAD, ARIMA.	37	25	130	1	193	864
1965-02	UPPER MALABAR COMMUNITY CENTRE MALABAR ROAD, ARIMA.	21	45	104	1	171	
1971-01	MALABAR PHASE IV COMMUNITY CENTRE HOLLY BETAUDIER PLACE, MALABAR, ARIMA.	19	24	146	0	189	862
1971-02	MALABAR PHASE IV COMMUNITY CENTRE HOLLY BETAUDIER PLACE, MALABAR, ARIMA.	26	32	157	0	215	
1972	MALABAR PHASE IV COMMUNITY CENTRE HOLLY BETAUDIER PLACE, MALABAR, ARIMA.	25	20	152	2	199	422
1977-01	ARIMA REGIONAL LIFE CENTRE MALABAR ROAD, ARIMA.	57	32	69	0	158	793
1977-02	ARIMA REGIONAL LIFE CENTRE MALABAR ROAD, ARIMA.	54	33	67	0	154	
	TOTALS	239	211	825	4	1,279	2,941

ELECTIONS TO THE COUNCIL OF THE ARIMA CORPORATION, 2013 ELECTORAL DISTRICT OF MALABAR NORTH

POLLING DIVISION	POLLING STATION	VOTES	VOTES CAST FOR EACH CANDIDATE			VOTES CAST	ELECTORAL LIST
NUMBER	ADDRESS	EDWARDS, KIERON C.O.P.	MARCELLE, ANGELO MARVIN I.L.P.	SHAFFIE-RAMCHARAN, LINETTE P.N.M.	NUMBER AT EACH POLLING STATION	NUMBER AT EACH POLLING STATION	NUMBER OF NAMES ON LIST BY POLLING DIVISION
	TOTALS BOUGHT FORWARD	239	211	825	4	1,279	2,941
1978-01	UPPER MALABAR COMMUNITY CENTRE MALABAR ROAD, ARIMA.	79	43	96	1	219	1,034
*1978-02	UPPER MALABAR COMMUNITY CENTRE MALABAR ROAD, ARIMA.	87	81	113	1	282	
	TOTALS	405	335	1,034	6	1,780	3,975

^{* -} Polling Station where the ballots of Special Electors were intermixed (Rule 93, of the Election (Amendment) Rules, 1986).

I hereby certify that the foregoing is a Statement of the Poll showing the number of votes cast for each Candidate, and do on this 22nd day of October, 2013 declare LINETTE SHAFFIE-RAMCHARAN elected.

EDMUND ALEXANDER
Returning Officer
Electoral District of MALABAR NORTH

ELECTIONS TO THE COUNCIL OF THE ARIMA CORPORATION, 2013 ELECTORAL DISTRICT OF MALABAR SOUTH

POLLING DIVISION	POLLING STATION		VOTES CAST FOR	EACH CANDIDATE		REJECTED BALLOTS	VOTES CAST	ELECTORAL LIST
NUMBER	ADDRESS	CALEB, JULIA M.S.J.	EDWARDS, KIZZY ANN C.O.P.	GARCIA, ANTHONY P.N.M.	LEWIS, GISSELE I.L.P.	NUMBER AT EACH POLLING STATION	NUMBER AT EACH POLLING STATION	NUMBER OF NAMES ON LIST BY POLLING DIVISION
1967	LARRY GOMES STADIUM NUTONES BOULEVARD, MALABAR, ARIMA.	1	56	206	56	4	323	645
*1968	MALABAR SECONDARY SCHOOL FLAMINGO BOULEVARD, PHASE 4, SECTION 2, MALABAR.	3	30	240	56	0	329	542
1969-01	MALABAR SECONDARY SCHOOL FLAMINGO BOULEVARD, PHASE 4, SECTION 2, MALABAR.	2	17	229	44	1	293	1,042
1969-02	MALABAR SECONDARY SCHOOL FLAMINGO BOULEVARD, PHASE 4, SECTION 2, MALABAR.	5	23	188	44	4	264	
1970-01	MALABAR SECONDARY SCHOOL FLAMINGO BOULEVARD, PHASE 4, SECTION 2, MALABAR.	4	8	232	36	0	280	1,044
1970-02	MALABAR SECONDARY SCHOOL FLAMINGO BOULEVARD, PHASE 4, SECTION 2, MALABAR.	1	13	212	38	0	264	
	TOTALS CARRIED FORWARD	16	147	1,307	274	9	1,753	3,273

^{* -} Polling Station where the ballots of Special Electors were intermixed (Rule 93, of the Election (Amendment) Rules, 1986).

ELECTIONS TO THE COUNCIL OF THE ARIMA CORPORATION, 2013 ELECTORAL DISTRICT OF MALABAR SOUTH

POLLING DIVISION	POLLING STATION		VOTES CAST FOR	EACH CANDIDATE		REJECTED BALLOTS	VOTES CAST	ELECTORAL LIST
NUMBER	ADDRESS	CALEB, JULIA M.S.J.	EDWARDS, KIZZY ANN C.O.P.	GARCIA, ANTHONY P.N.M.	LEWIS, GISSELE I.L.P.	NUMBER AT EACH POLLING STATION	NUMBER AT EACH POLLING STATION	NUMBER OF NAMES ON LIST BY POLLING DIVISION
	TOTALS BROUGHT FORWARD	16	147	1,307	274	9	1,753	3,273
1973	MALABAR SECONDARY SCHOOL FLAMINGO BOULEVARD, PHASE 4, SECTION 2, MALABAR.	2	21	166	30	1	220	559
1983	MALABAR SECONDARY SCHOOL FLAMINGO BOULEVARD, PHASE 4, SECTION 2, MALABAR.	6	47	203	35	0	291	686
	TOTALS	24	215	1,676	339	10	2,264	4,518

I hereby certify that the foregoing is a Statement of the Poll showing the number of votes cast for each Candidate, and do on this 22nd day of October, 2013 declare ANTHONY GARCIA elected.

EDMUND ALEXANDER
Returning Officer
Electoral District of MALABAR SOUTH

ELECTIONS TO THE COUNCIL OF THE ARIMA CORPORATION, 2013 ELECTORAL DISTRICT OF TUMPUNA

POLLING DIVISION	POLLING STATION	,	VOTES CAST FOR	EACH CANDIDATE	Ē	REJECTED BALLOTS	VOTES CAST	ELECTORAL LIST
NUMBER	ADDRESS	BAILEY, PATRICIA C.O.P.	BOBB, LINCOLN P.N.M.	MC CARTHY, CARLENE M.S.J.	RUIZ, JEAN I.L.P.	NUMBER AT EACH POLLING STATION	NUMBER AT EACH POLLING STATION	NUMBER OF NAMES ON LIST BY POLLING DIVISION
1966-01	ARIMA PRESBYTERIAN PRIMARY SCHOOL TUMPUNA ROAD, ARIMA.	29	91	13	43	0	176	934
1966-02	ARIMA PRESBYTERIAN PRIMARY SCHOOL TUMPUNA ROAD, ARIMA.	66	86	7	34	0	193	
2035-01	ARIMA HINDU PRIMARY SCHOOL TEMPLE STREET, ARIMA.	23	44	3	69	2	141	816
2035-02	ARIMA HINDU PRIMARY SCHOOL TEMPLE STREET, ARIMA.	29	76	2	77	1	185	
*2045	ARIMA NEW GOVERNMENT SCHOOL BUENA VISTA BOULEVARD, OFF TUMPUNA ROAD, ARIMA.	31	240	4	55	0	330	700
2046	ARIMA PRESBYTERIAN PRIMARY SCHOOL TUMPUNA ROAD, ARIMA.	36	124	3	39	1	203	423
	TOTALS	214	661	32	317	4	1,228	2,873

^{* -} Polling Station where the ballots of Special Electors were intermixed (Rule 93, of the Election (Amendment) Rules, 1986).

ELECTIONS TO THE COUNCIL OF THE ARIMA CORPORATION, 2013 ELECTORAL DISTRICT OF TUMPUNA

POLLING DIVISION	POLLING STATION	,	VOTES CAST FOR	EACH CANDIDATE	:	REJECTED BALLOTS	VOTES CAST	ELECTORAL LIST
NUMBER	ADDRESS	BAILEY, PATRICIA C.O.P.	BOBB, LINCOLN P.N.M.	MC CARTHY, CARLENE M.S.J.	RUIZ, JEAN I.L.P.	NUMBER AT EACH POLLING STATION	NUMBER AT EACH POLLING STATION	NUMBER OF NAMES ON LIST BY POLLING DIVISION
	TOTALS BROUGHT FORWARD	214	661	32	317	4	1,228	2,873
2047	ARIMA PRESBYTERIAN PRIMARY SCHOOL TUMPUNA ROAD, ARIMA.	69	100	13	74	0	256	684
2091	ARIMA NEW GOVERNMENT SCHOOL BUENA VISTA BOULEVARD, OFF TUMPUNA ROAD, ARIMA.	28	127	7	62	0	224	543
	TOTALS	311	888	52	453	4	1,708	4,100

I hereby certify that the foregoing is a Statement of the Poll showing the number of votes cast for each Candidate, and do on this 22nd day of October, 2013 declare LINCOLN BOBB elected.

EDMUND ALEXANDER
Returning Officer
Electoral District of TUMPUNA

ELECTIONS TO THE COUNCIL OF THE POINT FORTIN CORPORATION, 2013 ELECTORAL DISTRICT OF TECHIER/GUAPO

POLLING DIVISION	POLLING STATION		VOTES CAS	T FOR EACH CANDIDATE		REJECTED BALLOTS	VOTES CAST	ELECTORAL LIST
NUMBER	ADDRESS	ARNASALAM, ANDREA I.L.P.	MARCELLE, RUDY N.J.A.C.	SCANTERBURY-RICHARDS, MELINA M.S.J.	ST. HILLAIRE, SHERWIN MARLON P.N.M.	NUMBER AT EACH POLLING STATION	NUMBER AT EACH POLLING STATION	NUMBER OF NAMES ON LIST BY POLLING DIVISION
4676	GUAPO GOVERNMENT PRIMARY SCHOOL SOUTHERN MAIN ROAD, GUAPO.	3	2	0	9	0	14	48
4695	GUAPO GOVERNMENT PRIMARY SCHOOL SOUTHERN MAIN ROAD, GUAPO.	26	7	7	141	2	183	417
*4696	GUAPO GOVERNMENT PRIMARY SCHOOL SOUTHERN MAIN ROAD, GUAPO.	13	13	6	161	3	196	561
4697	GUAPO GOVERNMENT PRIMARY SCHOOL SOUTHERN MAIN ROAD, GUAPO.	43	24	11	132	2	212	519
4700	POINT FORTIN EAST SECONDARY SCHOOL MAIN ROAD, POINT FORTIN.	46	13	5	121	3	188	421
4715	TECHIER COMMUNITY CENTRE EASTERN AVENUE, TECHIER.	40	9	5	157	1	212	374
4720	TECHIER COMMUNITY CENTRE EASTERN AVENUE, TECHIER.	55	10	10	163	3	241	500
	TOTALS	171	68	34	721	11	1,005	2,340

^{* -} Polling Station where the ballots of Special Electors were intermixed (Rule 93, of the Election (Amendment) Rules, 1986).

ELECTIONS TO THE COUNCIL OF THE POINT FORTIN CORPORATION, 2013 ELECTORAL DISTRICT OF TECHIER/GUAPO

POLLING DIVISION	POLLING STATION		VOTES CAS	T FOR EACH CANDIDATE		REJECTED BALLOTS	VOTES CAST	ELECTORAL LIST
NUMBER	ADDRESS	ARNASALAM, ANDREA I.L.P.	MARCELLE, RUDY N.J.A.C.	SCANTERBURY-RICHARDS, MELINA M.S.J.	ST. HILLAIRE, SHERWIN MARLON P.N.M.	NUMBER AT EACH POLLING STATION	NUMBER AT EACH POLLING STATION	NUMBER OF NAMES ON LIST BY POLLING DIVISION
4720	TOTALS BROUGHT FORWARD TECHIER COMMUNITY CENTRE EASTERN AVENUE, TECHIER.	171 55	68 10	34 10	721 163	11 3	1,005 241	2,340 500
	TOTALS	226	78	44	884	14	1,246	2,840

I hereby certify that the foregoing is a Statement of the Poll showing the number of votes cast for each Candidate, and do on this 22nd day of October, 2013 declare SHERWIN MARLON ST. HILLAIRE elected.

PATRICK PHILLIP
Returning Officer
Electoral District of TECHIER/GUAPO

ELECTIONS TO THE COUNCIL OF THE POINT FORTIN CORPORATION, 2013 ELECTORAL DISTRICT OF NEWLANDS/MAHAICA

POLLING DIVISION	POLLING STATION	,	VOTES CAST FOR	EACH CANDIDATE		REJECTED BALLOTS	VOTES CAST	ELECTORAL LIST
NUMBER	ADDRESS	BOWEN JOSEPH, KAYPRESS N.J.A.C.	FREDERICK, NEVILLE I.L.P.	ST. HILAIRE, JANELLE P.N.M.	VALENTINE, STUART M.S.J.	NUMBER AT EACH POLLING STATION	NUMBER AT EACH POLLING STATION	NUMBER OF NAMES ON LIST BY POLLING DIVISION
4710	POINT FORTIN ANGLICAN PRIMARY SCHOOL SCHOOL STREET, POINT FORTIN.	10	22	101	6	1	140	341
4725	POINT FORTIN R.C. PRIMARY SCHOOL MODESTE ROAD, MAHAICA, POINT FORTIN.	7	22	105	6	1	141	339
4730	POINT FORTIN R.C. PRIMARY SCHOOL MODESTE ROAD, MAHAICA, POINT FORTIN.	2	9	104	6	0	121	335
*4735	POINT FORTIN VOCATIONAL SCHOOL VOLUNTEER ROAD, MAHAICA, POINT FORTIN.	8	43	126	15	2	194	363
4740	POINT FORTIN VOCATIONAL SCHOOL VOLUNTEER ROAD, MAHAICA, FANNY VILLAGE.	14	18	49	5	0	86	207
4745	POINT FORTIN A.S.J.A. SCHOOL BRYCE ROAD, POINT FORTIN.	4	14	51	5	0	74	185
4750	POINT FORTIN A.S.J.A. SCHOOL BRYCE ROAD, MAHAICA, POINT FORTIN.	20	43	145	23	3	234	543
	TOTAL CARRIED FORWARD	65	171	681	66	7	990	2,313

^{* -} Polling Station where the ballots of Special Electors were intermixed (Rule 93, of the Election (Amendment) Rules, 1986).

ELECTIONS TO THE COUNCIL OF THE POINT FORTIN CORPORATION, 2013 ELECTORAL DISTRICT OF NEWLANDS/MAHAICA

POLLING DIVISION	POLLING STATION		VOTES CAST FOR	EACH CANDIDATE		REJECTED BALLOTS	VOTES CAST	ELECTORAL LIST
NUMBER	ADDRESS	BOWEN JOSEPH, KAYPRESS N.J.A.C.	FREDERICK, NEVILLE I.L.P.	ST. HILAIRE, JANELLE P.N.M.	VALENTINE, STUART M.S.J.	NUMBER AT EACH POLLING STATION	NUMBER AT EACH POLLING STATION	NUMBER OF NAMES ON LIST BY POLLING DIVISION
4770	TOTALS BROUGHT FORWARD FANNY VILLAGE GOV'T PRIMARY SCHOOL L.P. NO. 55-2H STREET, DAM ROAD, FANNY VILLAGE, POINT FORTIN.	65 13	171 50	681 105	66 11	7	990 180	2,313 448
	TOTAL CARRIED FORWARD	78	221	786	77	8	1,170	2,761

I hereby certify that the foregoing is a Statement of the Poll showing the number of votes cast for each Candidate, and do on this 22nd day of October, 2013 declare JANELLE ST. HILAIRE elected.

PATRICK PHILLIP
Returning Officer
Electoral District of NEWLANDS / MAHAICA

ELECTIONS TO THE COUNCIL OF THE POINT FORTIN CORPORATION, 2013 ELECTORAL DISTRICT OF EGYPT

POLLING DIVISION	POLLING STATION		VOTES CAST FOR	EACH CANDIDATE		REJECTED BALLOTS	VOTES CAST	ELECTORAL LIST
NUMBER	ADDRESS	ADAMS, RONNY S.B. M.S.J.	CORNWALL, SHELDON K. I.L.P.	THOMAS, KWESI P.N.M.	WEARS, VANDALY NURITA N.J.A.C.	NUMBER AT EACH POLLING STATION	NUMBER AT EACH POLLING STATION	NUMBER OF NAMES ON LIST BY POLLING DIVISION
*4706	EGYPT GOVERNMENT PRIMARY SCHOOL MAIN ROAD, EGYPT VILLAGE, POINT FORTIN.	17	62	163	5	1	248	396
4755-01	POINT FORTIN WEST SECONDARY SCHOOL REID ROAD, POINT FORTIN.	11	61	147	5	0	224	946
4755-02	POINT FORTIN WEST SECONDARY SCHOOL REID ROAD, POINT FORTIN.	4	54	121	6	2	187	
4756	POINT FORTIN WEST SECONDARY SCHOOL REID ROAD, POINT FORTIN.	4	26	46	8	0	84	235
4757	POINT FORTIN WEST SECONDARY SCHOOL REID ROAD, POINT FORTIN.	20	74	137	17	1	249	641
4768	POINT FORTIN WEST SECONDARY SCHOOL REID ROAD, POINT FORTIN.	18	37	105	6	1	167	412
	TOTALS	74	314	719	47	5	1,159	2,630

^{* -} Polling Station where the ballots of Special Electors were intermixed (Rule 93, of the Election (Amendment) Rules, 1986).

ELECTIONS TO THE COUNCIL OF THE POINT FORTIN CORPORATION, 2013 ELECTORAL DISTRICT OF EGYPT

POLLING DIVISION	POLLING STATION		VOTES CAST FOR	EACH CANDIDATE		REJECTED BALLOTS	VOTES CAST	ELECTORAL LIST
NUMBER	ADDRESS	ADAMS, RONNY S.B. M.S.J.	CORNWALL, SHELDON K. I.L.P.	NUMBER AT EACH POLLING STATION	NUMBER AT EACH POLLING STATION	NUMBER OF NAMES ON LIST BY POLLING DIVISION		
4769	TOTALS BROUGHT FORWARD POINT FORTIN WEST SECONDARY SCHOOL REID ROAD, POINT FORTIN.	74 5	314 55	719 126	47 0	5 0	1,159 186	2,630 427
	TOTALS	79	369	845	47	5	1,345	3,057

I hereby certify that the foregoing is a Statement of the Poll showing the number of votes cast for each Candidate, and do on this 22nd day of October, 2013 declare KWESI THOMAS elected.

PATRICK PHILLIP Returning Officer Electoral District of EGYPT

ELECTIONS TO THE COUNCIL OF THE POINT FORTIN CORPORATION, 2013 ELECTORAL DISTRICT OF CAP-DE-VILLE/FANNY VILLAGE

POLLING DIVISION	POLLING STATION		VOTES CAST FOR	R EACH CANDIDATE		REJECTED BALLOTS	VOTES CAST	ELECTORAL LIST
NUMBER	ADDRESS	BHARAT, PETER P.N.M.	GEORGE, DANIEL ELISHA M.S.J.	GOOLCHARAN, CHARLES I.L.P.	RAMNARINESINGH, MARILYN N.J.A.C.	NUMBER AT EACH POLLING STATION	NUMBER AT EACH POLLING STATION	NUMBER OF NAMES ON LIST BY POLLING DIVISION
4592-01	CAP-DE-VILLE GOVERNMENT SCHOOL LP 122 ERIN ROAD, CAP-DE-VILLE.	121	6	42	27	0	196	752
4592-02	CAP-DE-VILLE GOVERNMENT SCHOOL LP 122 ERIN ROAD, CAP-DE-VILLE.	81	7	38	38	0	164	
4593	CAP-DE-VILLE GOVERNMENT SCHOOL LP 122 ERIN ROAD, CAP-DE-VILLE.	187	7	51	77	1	323	627
4780	FANNY VILLAGE GOV'T PRIMARY SCHOOL LP 55-2 H STREET, DAM ROAD, FANNY VILLAGE, POINT FORTIN.	78	18	21	27	2	146	343
*4781	FANNY VILLAGE GOV'T PRIMARY SCHOOL LP 55-2 H STREET, DAM ROAD, FANNY VILLAGE, POINT FORTIN.	123	123 3 34 21				181	301
	TOTALS	590	41	186	190	3	1,010	2,023

^{* -} Polling Station where the ballots of Special Electors were intermixed (Rule 93, of the Election (Amendment) Rules, 1986).

POLLING DIVISION	POLLING STATION		VOTES CAST FOR	EACH CANDIDATE		REJECTED BALLOTS	VOTES CAST	ELECTORAL LIST
NUMBER	ADDRESS	BHARAT, PETER P.N.M.	GEORGE, DANIEL ELISHA M.S.J.	NUMBER AT EACH POLLING STATION	NUMBER AT EACH POLLING STATION	NUMBER OF NAMES ON LIST BY POLLING DIVISION		
4782	TOTALS BROUGHT FORWARD FANNY VILLAGE GOV'T PRIMARY SCHOOL LP 55-2 H STREET, DAM ROAD, FANNY VILLAGE, POINT FORTIN.	590 149						2,023 584
	TOTALS	739	48	252	259	3	1,301	2,607

I hereby certify that the foregoing is a Statement of the Poll showing the number of votes cast for each Candidate, and do on this 22nd day of October, 2013 declare PETER BHARAT elected.

PATRICIA BRADSHAW

Returning Officer
Electoral District of CAP-DE-VILLE/FANNY VILLAGE

ELECTIONS TO THE COUNCIL OF THE POINT FORTIN CORPORATION, 2013 ELECTORAL DISTRICT OF HOLLYWOOD

POLLING DIVISION	POLLING STATION		VOTES CAST FOR	EACH CANDIDATE	!	REJECTED BALLOTS	VOTES CAST	ELECTORAL LIST
NUMBER	ADDRESS	BAILEY, STACEY-ANN N.J.A.C.	THOMPSON-COOPER, MAVIS M.S.J.	RICHARDS, KENNEDY P.N.M.	QUASHIE, ELIZABETH MERLYN I.L.P.	NUMBER AT EACH POLLING STATION	NUMBER AT EACH POLLING STATION	NUMBER OF NAMES ON LIST BY POLLING DIVISION
4765	POINT FORTIN WEST SEC. SCHOOL REID ROAD, POINT FORTIN.	17	4	229	39	0	289	644
4766	POINT FORTIN WEST SEC. SCHOOL REID ROAD, POINT FORTIN.	5	11	153	60	0	229	529
*4767	POINT FORTIN WEST SEC. SCHOOL REID ROAD, POINT FORTIN.	6	7	139	71	2	225	474
4775	FANNY VILLAGE GOV'T PRIMARY SCHOOL L.P. NO. 55-2H STREET, DAM ROAD, FANNY VILLAGE, POINT FORTIN.	32	10	119	65	1	227	582
4776	FANNY VILLAGE GOV'T PRIMARY SCHOOL L.P. NO. 55-2H STREET, DAM ROAD, FANNY VILLAGE, POINT FORTIN.	37	37 5 91 26				159	368
	TOTALS	97	37	731	261	3	1,129	2,597

^{* -} Polling Station where the ballots of Special Electors were intermixed (Rule 93, of the Election (Amendment) Rules, 1986).

I hereby certify that the foregoing is a Statement of the Poll showing the number of votes cast for each Candidate, and do on this 22nd day of October, 2013 declare KENNEDY RICHARDS elected.

PATRICIA BRADSHAW
Returning Officer
Electoral District of HOLLYWOOD

ELECTIONS TO THE COUNCIL OF THE POINT FORTIN CORPORATION, 2013 ELECTORAL DISTRICT OF NEW VILLAGE

POLLING DIVISION	POLLING STATION	VOTES	CAST FOR EACH CAN	IDIDATE	REJECTED BALLOTS	VOTES CAST	ELECTORAL LIST
NUMBER	ADDRESS	LEWIS, KASHEA I.L.P.	PERREIRA, GERARD N.J.A.C.	SIMON, KRISCIA P.N.M.	NUMBER AT EACH POLLING STATION	NUMBER AT EACH POLLING STATION	NUMBER OF NAMES ON LIST BY POLLING DIVISION
4591	CAP-DE-VILLE GOVERNMENT SCHOOL (YARD) LP 122 ERIN ROAD, CAP-DE-VILLE	58	31	118	1	208	562
*4705	POINT FORTIN EAST SECONDARY SCHOOL MAIN ROAD, POINT FORTIN.	41	15	96	2	154	319
4707	POINT FORTIN EAST SECONDARY SCHOOL MAIN ROAD, POINT FORTIN.	102	23	164	1	290	720
4760-01	EGYPT GOVERNMENT PRIMARY SCHOOL MAIN ROAD, EGYPT VILLAGE, POINT FORTIN.	107	10	151	4	272	1,039
4760-02	EGYPT GOVERNMENT PRIMARY SCHOOL MAIN ROAD, EGYPT VILLAGE, POINT FORTIN.	85	85 11 127			224	
	TOTALS	393	90	656	9	1,148	2,640

^{* -} Polling Station where the ballots of Special Electors were intermixed (Rule 93, of the Election (Amendment) Rules, 1986).

I hereby certify that the following is a Statement of the Poll showing the number of votes cast for each Candidate, and do on this 22nd day of October, 2013 declare KRISCIA SIMON elected.

PATRICIA BRADSHAW
Returning Officer
Electoral District of NEW VILLAGE

ELECTIONS TO THE COUNCIL OF THE CHAGUANAS CORPORATION, 2013 ELECTORAL DISTRICT OF FELICITY/ENDEAVOUR

POLLING DIVISION	POLLING STATION	VOTES	CAST FOR EACH CAN	DIDATE	REJECTED BALLOTS	VOTES CAST	ELECTORAL LIST
NUMBER	ADDRESS	BHOLANSINGH, BHIMSINGH I.L.P.	LONDON, SHERRY MESERETH P.N.M.	MANICK, DEBIDEEN U.N.C.	NUMBER AT EACH POLLING STATION	NUMBER AT EACH POLLING STATION	NUMBER OF NAMES ON LIST BY POLLING DIVISION
2890-01	PRESENTATION COLLEGE ST. IVES STREET, CHAGUANAS.	71	32	50	1	154	757
2890-02	PRESENTATION COLLEGE ST. IVES STREET, CHAGUANAS.	94	45	49	0	188	
2905-01	MONTROSE VEDIC SCHOOL 38-40 ELEANOR STREET, CHAGUANAS.	75	31	53	0	159	774
2905-02	MONTROSE VEDIC SCHOOL 38-40 ELEANOR STREET, CHAGUANAS.	89	15	89	0	193	
*2906	MONTROSE VEDIC SCHOOL 38-40 ELEANOR STREET, CHAGUANAS.	46	19	38	0	103	174
2910	MONTROSE VEDIC SCHOOL 38-40 ELEANOR STREET, CHAGUANAS.	96	87	66	0	249	498
	TOTALS CARRIED FORWARD	471	229	345	1	1,046	2,203

^{* -} Polling Station where the ballots of Special Electors were intermixed (Rule 93, of the Election (Amendment) Rules, 1986).

ELECTIONS TO THE COUNCIL OF THE CHAGUANAS CORPORATION, 2013 ELECTORAL DISTRICT OF FELICITY/ENDEAVOUR

POLLING DIVISION	POLLING STATION	VOTES	CAST FOR EACH CAN	DIDATE	REJECTED BALLOTS	VOTES CAST	ELECTORAL LIST
NUMBER	ADDRESS	BHOLANSINGH, BHIMSINGH I.L.P.	LONDON, SHERRY MESERETH P.N.M.	MANICK, DEBIDEEN U.N.C.	NUMBER AT EACH POLLING STATION	NUMBER AT EACH POLLING STATION	NUMBER OF NAMES ON LIST BY POLLING DIVISION
	TOTALS BROUGHT FORWARD	471	229	345	1	1,046	2,203
2920	FELICITY PRESBYTERIAN SCHOOL CACANDEE ROAD, FELICITY.	167	14	218	1	400	677
2925-01	FELICITY PRESBYTERIAN SCHOOL CACANDEE ROAD, FELICITY.	130	5	167	1	303	970
2925-02	FELICITY PRESBYTERIAN SCHOOL CACANDEE ROAD, FELICITY.	136	0	134	0	270	
2926-01	FELICITY PRESBYTERIAN SCHOOL CACANDEE ROAD, FELICITY.	139	2	149	0	290	967
2926-02	FELICITY PRESBYTERIAN SCHOOL CACANDEE ROAD, FELICITY.	133	6	188	1	328	
2930-01	FELICITY S.D.M.S. SCHOOL CACANDEE ROAD, FELICITY.	168	1	133	0	302	963
	TOTALS	1,344	257	1,334	4	2,939	5,780

ELECTIONS TO THE COUNCIL OF THE CHAGUANAS CORPORATION, 2013 ELECTORAL DISTRICT OF FELICITY/ENDEAVOUR

POLLING DIVISION	POLLING STATION	VOTES	CAST FOR EACH CAN	DIDATE	REJECTED BALLOTS	VOTES CAST	ELECTORAL LIST
NUMBER	ADDRESS	BHOLANSINGH, BHIMSINGH I.L.P.	BHOLANSINGH, LONDON, MANICK, AT BHIMSINGH SHERRY MESERETH DEBIDEEN ST		NUMBER AT EACH POLLING STATION	NUMBER AT EACH POLLING STATION	NUMBER OF NAMES ON LIST BY POLLING DIVISION
	TOTALS BROUGHT FORWARD	1,344	257	1,334	4	2,939	5,780
2930-02	FELICITY S.D.M.S. SCHOOL CACANDEE ROAD, FELICITY.	125	0	156	0	281	
2935-01	FELICITY S.D.M.S. SCHOOL CACANDEE ROAD, FELICITY.	132	2	116	0	250	847
2935-02	FELICITY S.D.M.S. SCHOOL CACANDEE ROAD, FELICITY.	122	1	131	2	256	-
2975-01	CHAGUANAS COMMUNITY CENTRE MARC STREET, CHAGUANAS.	91	51	67	0	209	901
2975-02	CHAGUANAS COMMUNITY CENTRE MARC STREET, CHAGUANAS.	69	27	102	0	198	
	TOTALS	1,883	338	1,906	6	4,133	7,528

I hereby certify that the foregoing is a Statement of the Poll showing the number of votes cast for each Candidate, and do on this 22nd day of October, 2013 declare DEBIDEEN MANICK elected.

WILLIAM MARK
Returning Officer
Electoral District of FELICITY/ENDEAVOUR

ELECTIONS TO THE COUNCIL OF THE CHAGUANAS CORPORATION, 2013 ELECTORAL DISTRICT OF EDINBURGH/LONGDENVILLE

POLLING DIVISION	POLLING STATION		VOTES CAST FOR	EACH CANDIDATE	E	REJECTED BALLOTS	VOTES CAST	ELECTORAL LIST
NUMBER	ADDRESS	BAPTISTE, REZA ELICIA M.S.J.	JOE, JANELLE P.N.M.	JOHN, JOSEPH BILLY U.N.C.	SINGH, DWARKA I.L.P.	NUMBER AT EACH POLLING STATION	NUMBER AT EACH POLLING STATION	NUMBER OF NAMES ON LIST BY POLLING DIVISION
2800-01	LONGDENVILLE GOV'T PRIMARY SCHOOL BRASSO CAPARO VALLEY ROAD, LONGDENVILLE.	0	62	101	146		309	1,299
2800-02	LONGDENVILLE GOV'T PRIMARY SCHOOL BRASSO CAPARO VALLEY ROAD, LONGDENVILLE.	3	37	95	140	1	276	
2835-01	LONGDENVILLE GOV'T PRIMARY SCHOOL BRASSO CAPARO VALLEY ROAD, LONGDENVILLE.	1	122	61	139	1	324	1,477
2835-02	LONGDENVILLE GOV'T PRIMARY SCHOOL BRASSO CAPARO VALLEY ROAD, LONGDENVILLE.	2	122	80	114	1	319	
2840	EDINBURGH GOV'T PRIMARY SCHOOL KESTRAL BOULEVARD, EDINBURGH 500.	1	172	44	73	2	292	598
2842-01	EDINBURGH GOV'T PRIMARY SCHOOL KESTRAL BOULEVARD, EDINBURGH 500.	1	162	5	55	0	223	821
	TOTALS CARRIED FORWARD	8	677	386	667	5	1,743	4,195

ELECTIONS TO THE COUNCIL OF THE CHAGUANAS CORPORATION, 2013 ELECTORAL DISTRICT OF EDINBURGH/LONGDENVILLE

POLLING DIVISION	POLLING STATION		VOTES CAST FOR	EACH CANDIDATE	:	REJECTED BALLOTS	VOTES CAST	ELECTORAL LIST
NUMBER	ADDRESS	BAPTISTE, REZA ELICIA M.S.J.	JOE, JANELLE P.N.M.	JOHN, JOSEPH BILLY U.N.C.	SINGH, DWARKA I.L.P.	NUMBER AT EACH POLLING STATION	NUMBER AT EACH POLLING STATION	NUMBER OF NAMES ON LIST BY POLLING DIVISION
	TOTALS BROUGHT FORWARD	8	677	386	667	5	1,743	4,195
2842-02	EDINBURGH GOV'T PRIMARY SCHOOL KESTRAL BOULEVARD, EDINBURGH 500.	1	143	3	53	0	200	
2843	EDINBURGH GOV'T PRIMARY SCHOOL KESTRAL BOULEVARD, EDINBURGH 500.	3	207	20	59	0	289	526
*2844-01	EDINBURGH GOV'T PRIMARY SCHOOL KESTRAL BOULEVARD, EDINBURGH 500.	5	207	13	60	0	285	758
2844-02	EDINBURGH GOV'T PRIMARY SCHOOL KESTRAL BOULEVARD, EDINBURGH 500.	4	113	8	33	0	158	
2845-01	CHAGUANAS SOUTH SECONDARY SCHOOL HELEN STREET, LANGE PARK, CHAGUANAS.	2	97	86	127	0	312	1,433
2845-02	CHAGUANAS SOUTH SECONDARY SCHOOL HELEN STREET, LANGE PARK, CHAGUANAS.	3	80	119	114	0	316	
	TOTALS	26	1,524	635	1,113	5	3,303	6,912

^{* -} Polling Station where the ballots of Special Electors were intermixed (Rule 93, of the Election (Amendment) Rules, 1986).

ELECTIONS TO THE COUNCIL OF THE CHAGUANAS CORPORATION, 2013 ELECTORAL DISTRICT OF EDINBURGH/LONGDENVILLE

POLLING DIVISION	POLLING STATION		VOTES CAST FOR	EACH CANDIDATE		REJECTED BALLOTS	VOTES CAST	ELECTORAL LIST
NUMBER	ADDRESS	BAPTISTE, REZA ELICIA M.S.J.	JOE, JANELLE P.N.M.	JOHN, JOSEPH BILLY U.N.C.	SINGH, DWARKA I.L.P.	NUMBER AT EACH POLLING STATION	NUMBER AT EACH POLLING STATION	NUMBER OF NAMES ON LIST BY POLLING DIVISION
	TOTALS BROUGHT FORWARD	26	1,524	635	1,113	5	3,303	6,912
2846	EDINBURGH GOV'T PRIMARY SCHOOL KESTRAL BOULEVARD, EDINBURGH 500.	2	168	11	49	0	230	485
2847	EDINBURGH GOV'T PRIMARY SCHOOL KESTRAL BOULEVARD, EDINBURGH 500.	3	205	23	73	0	304	575
2848	EDINBURGH GOV'T PRIMARY SCHOOL KESTRAL BOULEVARD, EDINBURGH 500.	8	160	15	84	1	268	553
2849	EDINBURGH GOV'T PRIMARY SCHOOL KESTRAL BOULEVARD, EDINBURGH 500.	8	180	36	53	0	277	589
	TOTALS	47	2,237	720	1,372	6	4,382	9,114

I hereby certify that the foregoing is a Statement of the Poll showing the number of votes cast for each Candidate, and do on this 22nd day of October, 2013 declare JANELLE JOE elected.

WILLIAM MARK
Returning Officer
Electoral District of EDINBURGH/LONGDENVILLE

POLLING DIVISION	POLLING STATION	VOTES (CAST FOR EACH CAN	IDIDATE	REJECTED BALLOTS	VOTES CAST	ELECTORAL LIST
NUMBER	ADDRESS	HOSEIN, MOMEENA U.N.C.	KOWLESSAR, KELLMAN P.N.M.	RAMDHAN, RAMESH I.L.P.	NUMBER AT EACH POLLING STATION	NUMBER AT EACH POLLING STATION	NUMBER OF NAMES ON LIST BY POLLING DIVISION
2814	CHAGUANAS SOUTH SECONDARY SCHOOL HELEN STREET, LANGE PARK, CHAGUANAS.	43	148	25	2	218	379
2819	CHAGUANAS SOUTH SECONDARY SCHOOL HELEN STREET, LANGE PARK, CHAGUANAS.	32	155	68	0	255	523
2821	CHAGUANAS SOUTH SECONDARY SCHOOL HELEN STREET, LANGE PARK, CHAGUANAS.	68	33	72	0	173	411
2826-01	CHAGUANAS SOUTH SECONDARY SCHOOL HELEN STREET, LANGE PARK, CHAGUANAS.	62	209	67	0	338	1,339
2826-02	CHAGUANAS SOUTH SECONDARY SCHOOL HELEN STREET, LANGE PARK, CHAGUANAS.	104	108	106	0	318	
2850	CHAGUANAS SOUTH SECONDARY SCHOOL HELEN STREET, LANGE PARK, CHAGUANAS.	79	64	112	2	257	554
	TOTALS CARRIED FORWARD	388	717	450	4	1,559	3,206

ELECTIONS TO THE COUNCIL OF THE CHAGUANAS CORPORATION, 2013 ELECTORAL DISTRICT OF MONTROSE

POLLING DIVISION	POLLING STATION	VOTES	CAST FOR EACH CAN	IDIDATE	REJECTED BALLOTS	VOTES CAST	ELECTORAL LIST
NUMBER	ADDRESS	HOSEIN, MOMEENA U.N.C.	KOWLESSAR, KELLMAN P.N.M.	RAMDHAN, RAMESH I.L.P.	NUMBER AT EACH POLLING STATION	NUMBER AT EACH POLLING STATION	NUMBER OF NAMES ON LIST BY POLLING DIVISION
	TOTALS BROUGHT FORWARD	388	717	450	4	1,559	3,206
2851	MONTROSE GOVERNMENT PRIMARY SCH. LA CLAVE STREET, LANGE PARK, CHAGUANAS.	132	65	154	0	351	682
2852	MONTROSE GOVERNMENT PRIMARY SCH. LA CLAVE STREET, LANGE PARK, CHAGUANAS.	117	82	108	3	310	589
2853	MONTROSE GOVERNMENT PRIMARY SCH. LA CLAVE STREET, LANGE PARK, CHAGUANAS.	85	46	85	0	216	441
2855-01	MONTROSE GOVERNMENT PRIMARY SCH. LA CLAVE STREET, LANGE PARK, CHAGUANAS.	125	16	104	1	246	865
2855-02	MONTROSE GOVERNMENT PRIMARY SCH. LA CLAVE STREET, LANGE PARK, CHAGUANAS.	148	11	119	1	279	
*2856	MONTROSE GOVERNMENT PRIMARY SCH. LA CLAVE STREET, LANGE PARK, CHAGUANAS.	153	10	85	0	248	379
	TOTALS	1,148	947	1,105	9	3,209	6,162

^{* -} Polling Station where the ballots of Special Electors were intermixed (Rule 93, of the Election (Amendment) Rules, 1986).

ELECTIONS TO THE COUNCIL OF THE CHAGUANAS CORPORATION, 2013 ELECTORAL DISTRICT OF MONTROSE

POLLING DIVISION	POLLING STATION	VOTES (CAST FOR EACH CAN	DIDATE	REJECTED BALLOTS	VOTES CAST	ELECTORAL LIST
NUMBER	ADDRESS	HOSEIN, MOMEENA U.N.C.	KOWLESSAR, KELLMAN P.N.M.	RAMDHAN, RAMESH I.L.P.	NUMBER AT EACH POLLING STATION	NUMBER AT EACH POLLING STATION	NUMBER OF NAMES ON LIST BY POLLING DIVISION
	TOTALS BROUGHT FORWARD	1,148	947	1,105	9	3,209	6,162
2857	MONTROSE GOVERNMENT PRIMARY SCH. LA CLAVE STREET, LANGE PARK, CHAGUANAS.	61	93	75	0	229	577
2858	MONTROSE GOVERNMENT PRIMARY SCH. LA CLAVE STREET, LANGE PARK, CHAGUANAS.	63	110	80	0	253	534
2900	SEEREERAM MEMORIAL (APS) VEDIC SCHOOL OLD SOUTHERN MAIN ROAD, MONTROSE, CHAGUANAS.	158	42	99	1	300	597
	TOTALS	1,430	1,192	1,359	10	3,991	7,870

I hereby certify that the foregoing is a Statement of the Poll showing the number of votes cast for each Candidate, and do on this 22nd day of October, 2013 declare MOMEENA HOSEIN elected.

WILLIAM MARK
Returning Officer
Electoral District of MONTROSE

ELECTIONS TO THE COUNCIL OF THE CHAGUANAS CORPORATION, 2013 ELECTORAL DISTRICT OF CUNUPIA

POLLING DIVISION	POLLING STATION	VOTES CA	AST FOR EACH CAND	REJECTED BALLOTS	VOTES CAST	ELECTORAL LIST	
NUMBER	ADDRESS	LOCHAN, ANGELEA MICHELLE C. I.L.P.	MOHIT, VANDANA U.N.C.	SMITH, ANDY P.N.M.	NUMBER AT EACH POLLING STATION	NUMBER AT EACH POLLING STATION	NUMBER OF NAMES ON LIST BY POLLING DIVISION
2705-01	CUNUPIA GOVERNMENT PRIMARY SCHOOL CHIN CHIN ROAD, CUNUPIA.	59	76	59	1	195	954
2705-02	CUNUPIA GOVERNMENT PRIMARY SCHOOL CHIN CHIN ROAD, CUNUPIA.	87	108	34	0	229	
2715-01	CUNUPIA GOVERNMENT PRIMARY SCHOOL CHIN CHIN ROAD, CUNUPIA.	75	106	23	0	204	1,012
2715-02	CUNUPIA GOVERNMENT PRIMARY SCHOOL CHIN CHIN ROAD, CUNUPIA.	96	162	16	0	274	
2716	CUNUPIA GOVERNMENT PRIMARY SCHOOL CHIN CHIN ROAD, CUNUPIA.	97	109	30	0	236	470
*2718	CUNUPIA GOVERNMENT PRIMARY SCHOOL CHIN CHIN ROAD, CUNUPIA.	81	94	46	0	221	383
	TOTALS CARRIED FORWARD	495	655	208	1	1,359	2,819

^{* -} Polling Station where the ballots of Special Electors were intermixed (Rule 93, of the Election (Amendment) Rules, 1986).

ELECTIONS TO THE COUNCIL OF THE CHAGUANAS CORPORATION, 2013 ELECTORAL DISTRICT OF CUNUPIA

POLLING DIVISION	POLLING STATION	VOTES CA	AST FOR EACH CAND	DIDATE	REJECTED BALLOTS	VOTES CAST	ELECTORAL LIST
NUMBER	ADDRESS	LOCHAN, ANGELEA MICHELLE C. I.L.P.	MOHIT, VANDANA U.N.C.	SMITH, ANDY P.N.M.	NUMBER AT EACH POLLING STATION	NUMBER AT EACH POLLING STATION	NUMBER OF NAMES ON LIST BY POLLING DIVISION
	TOTALS BROUGHT FORWARD	495	655	208	1	1,359	2,819
2719	CUNUPIA GOVERNMENT PRIMARY SCHOOL CHIN CHIN ROAD, CUNUPIA.	100	152	68	0	320	703
2770	JERNINGHAM GOVERNMENT PRIMARY SCHOOL HASSARATH ROAD EXTENSION, CUNUPIA.	74	105	97	1	277	582
2771	JERNINGHAM GOVERNMENT PRIMARY SCHOOL HASSARATH ROAD EXTENSION, CUNUPIA.	104	201	37	1	343	616
2772	JERNINGHAM GOVERNMENT PRIMARY SCHOOL HASSARATH ROAD EXTENSION, CUNUPIA.	117	86	101	0	304	624
2815	CUNUPIA SECONDARY SCHOOL HASSARATH ROAD EXTENSION, CUNUPIA.	83	93	97	0	273	542
2816	CUNUPIA SECONDARY SCHOOL HASSARATH ROAD EXTENSION, CUNUPIA.	47	95	66	2	210	394
	TOTALS	1,020	1,387	674	5	3,086	6,280

ELECTIONS TO THE COUNCIL OF THE CHAGUANAS CORPORATION, 2013 ELECTORAL DISTRICT OF CUNUPIA

POLLING DIVISION	POLLING STATION	VOTES CA	AST FOR EACH CAND	REJECTED BALLOTS	VOTES CAST	ELECTORAL LIST	
NUMBER	ADDRESS	LOCHAN, ANGELEA MICHELLE C. I.L.P.	MOHIT, VANDANA U.N.C.	SMITH, ANDY P.N.M.	NUMBER AT EACH POLLING STATION	NUMBER AT EACH POLLING STATION	NUMBER OF NAMES ON LIST BY POLLING DIVISION
	TOTALS BROUGHT FORWARD	1,020	1,387	674	5	3,086	6,280
2817-01	CUNUPIA SECONDARY SCHOOL HASSARATH ROAD EXTENSION, CUNUPIA.	53	52	76	0	181	866
2817-02	CUNUPIA SECONDARY SCHOOL HASSARATH ROAD EXTENSION, CUNUPIA.	52	77	72	0	201	
2818	CUNUPIA SECONDARY SCHOOL HASSARATH ROAD EXTENSION, CUNUPIA.	82	164	3	0	249	484
	TOTALS	1,207	1,680	825	5	3,717	7,630

I hereby certify that the foregoing is a Statement of the Poll showing the number of votes cast for each Candidate, and do on this 22nd day of October, 2013 declare VANDANA MOHIT elected.

GARVIN SEECHARAN
Returning Officer
Electoral District of CUNUPIA

ELECTIONS TO THE COUNCIL OF THE CHAGUANAS CORPORATION, 2013 ELECTORAL DISTRICT OF ENTERPRISE NORTH/ESMERALDA

POLLING DIVISION	POLLING STATION	VOTES	CAST FOR EACH CAN	DIDATE	REJECTED BALLOTS	VOTES CAST	ELECTORAL LIST
NUMBER	ADDRESS	ALI, RASHEED U.N.C.	CASSIRAM, PRADEEP I.L.P.	HOLDER, LISA RACHAEL P.N.M.	NUMBER AT EACH POLLING STATION	NUMBER AT EACH POLLING STATION	NUMBER OF NAMES ON LIST BY POLLING DIVISION
2700-01	DARUL ULOOM GIRLS' COLLEGE CHURCH STREET EAST, SOUTHERN MAIN ROAD, CUNUPIA.	109	78	62	1	250	1,061
2700-02	DARUL ULOOM GIRLS' COLLEGE CHURCH STREET EAST, SOUTHERN MAIN ROAD, CUNUPIA.	158	71	60	1	290	
2781-01	ENTERPRISE GOV'T PRIMARY SCHOOL CEDAR DRIVE, HOMELAND GARDENS, CUNUPIA.	56	71	49	0	176	763
*2781-02	ENTERPRISE GOV'T PRIMARY SCHOOL CEDAR DRIVE, HOMELAND GARDENS, CUNUPIA.	110	74	78	0	262	
2810-01	LENDORE HUNDU SCHOOL COR. ENTERPRISE AND SCHOOL STREETS, ENTERPRISE.	77	88	132	0	297	1,367
2810-02	LENDORE HUNDU SCHOOL COR. ENTERPRISE AND SCHOOL STREETS, ENTERPRISE.	112	92	122	2	328	
	TOTALS CARRIED FORWARD	622	474	503	4	1,603	3,191

^{* -} Polling Station where the ballots of Special Electors were intermixed (Rule 93, of the Election (Amendment) Rules, 1986).

ELECTIONS TO THE COUNCIL OF THE CHAGUANAS CORPORATION, 2013 ELECTORAL DISTRICT OF ENTERPRISE NORTH/ESMERALDA

POLLING DIVISION	POLLING STATION	VOTES	CAST FOR EACH CAN	DIDATE	REJECTED BALLOTS	VOTES CAST	ELECTORAL LIST
NUMBER	ADDRESS	ALI, RASHEED U.N.C.	CASSIRAM, PRADEEP I.L.P.	HOLDER, LISA RACHAEL P.N.M.	NUMBER AT EACH POLLING STATION	NUMBER AT EACH POLLING STATION	NUMBER OF NAMES ON LIST BY POLLING DIVISION
	TOTALS BROUGHT FORWARD	622	474	503	4	1,603	3,191
2820-01	ENTERPRISE GOV'T PRIMARY SCHOOL CEDAR DRIVE, HOMELAND GARDENS, CUNUPIA.	23	45	149	1	218	818
2820-02	ENTERPRISE GOV'T PRIMARY SCHOOL CEDAR DRIVE, HOMELAND GARDENS, CUNUPIA.	38	38	130	1	207	
2822-01	CHAGUANAS NORTH SECONDARY SCHOOL HELEN STREET, LANGE PARK, CHAGUANAS.	17	48	174	1	240	2,208
2822-02	CHAGUANAS NORTH SECONDARY SCHOOL HELEN STREET, LANGE PARK, CHAGUANAS.	13	56	178	0	247	
2822-03	CHAGUANAS NORTH SECONDARY SCHOOL HELEN STREET, LANGE PARK, CHAGUANAS.	32	54	157	1	244	
2822-04	CHAGUANAS NORTH SECONDARY SCHOOL HELEN STREET, LANGE PARK, CHAGUANAS.	27	76	118	0	221	
	TOTALS	772	791	1,409	8	2,980	6,217

ELECTIONS TO THE COUNCIL OF THE CHAGUANAS CORPORATION, 2013 ELECTORAL DISTRICT OF ENTERPRISE NORTH/ESMERALDA

POLLING DIVISION	POLLING STATION	VOTES	CAST FOR EACH CAN	DIDATE	REJECTED BALLOTS	VOTES CAST	ELECTORAL LIST
NUMBER	ADDRESS	ALI, RASHEED U.N.C.	CASSIRAM, PRADEEP I.L.P.	HOLDER, LISA RACHAEL P.N.M.	NUMBER AT EACH POLLING STATION	NUMBER AT EACH POLLING STATION	NUMBER OF NAMES ON LIST BY POLLING DIVISION
	TOTALS BROUGHT FORWARD	772	791	1,409	8	2,980	6,217
2823-01	ENTERPRISE GOV'T PRIMARY SCHOOL CEDAR DRIVE, HOMELAND GARDENS, CUNUPIA.	10	38	151	2	201	762
2823-02	ENTERPRISE GOV'T PRIMARY SCHOOL CEDAR DRIVE, HOMELAND GARDENS, CUNUPIA.	20	37	118	1	176	
2824	ENTERPRISE GOV'T PRIMARY SCHOOL CEDAR DRIVE, HOMELAND GARDENS, CUNUPIA.	34	34	133	0	201	551
2827-01	ENTERPRISE GOV'T PRIMARY SCHOOL CEDAR DRIVE, HOMELAND GARDENS, CUNUPIA.	87	55	112	0	254	1,007
2827-02	ENTERPRISE GOV'T PRIMARY SCHOOL CEDAR DRIVE, HOMELAND GARDENS, CUNUPIA.	67	60	81	1	209	
	TOTALS	990	1,015	2,004	12	4,021	8,537

I hereby certify that the foregoing is a Statement of the Poll showing the number of votes cast for each Candidate, and do on this 22nd day of October, 2013 declare LISA RACHAEL HOLDER elected.

GARVIN SEECHARAN
Returning Officer
Electoral District of ENTERPRISE NORTH/ESMERALDA

ELECTIONS TO THE COUNCIL OF THE CHAGUANAS CORPORATION, 2013 ELECTORAL DISTRICT OF ENTERPRISE SOUTH

POLLING DIVISION	POLLING STATION	VOTES	CAST FOR EACH CAN	REJECTED BALLOTS	VOTES CAST	ELECTORAL LIST	
NUMBER	ADDRESS	HARRY, ERICA MARGARET I.L.P.	HEERA, RONALD HERMAN P.N.M.	TEWARI, MALINDA MERVINA U.N.C.	NUMBER AT EACH POLLING STATION	NUMBER AT EACH POLLING STATION	NUMBER OF NAMES ON LIST BY POLLING DIVISION
2825-01	CHAGUANAS NORTH SECONDARY SCHOOL HELEN STREET, LANGE PARK, CHAGUANAS.	55	184	40	1	280	1,934
2825-02	CHAGUANAS NORTH SECONDARY SCHOOL HELEN STREET, LANGE PARK, CHAGUANAS.	67	189	39	1	296	
2825-03	CHAGUANAS NORTH SECONDARY SCHOOL HELEN STREET, LANGE PARK, CHAGUANAS.	79	180	53	4	316	
2828-01	LENDORE HINDU SCHOOL COR. ENTERPRISE AND SCHOOL STREETS, ENTERPRISE.	62	215	32	0	309	1,240
2828-02	LENDORE HINDU SCHOOL COR. ENTERPRISE AND SCHOOL STREETS, ENTERPRISE.	101	149	59	1	310	
2829-01	LENDORE HINDU SCHOOL COR. ENTERPRISE AND SCHOOL STREETS, ENTERPRISE.	79	148	54	0	281	1,862
	TOTALS CARRIED FORWARD	443	1,065	277	7	1,792	5,036

ELECTIONS TO THE COUNCIL OF THE CHAGUANAS CORPORATION, 2013 ELECTORAL DISTRICT OF ENTERPRISE SOUTH

POLLING DIVISION	POLLING STATION	VOTES	CAST FOR EACH CAN	REJECTED BALLOTS	VOTES CAST	ELECTORAL LIST	
NUMBER	ADDRESS	HARRY, ERICA MARGARET I.L.P.	HEERA, RONALD HERMAN P.N.M.	TEWARI, MALINDA MERVINA U.N.C.	NUMBER AT EACH POLLING STATION	NUMBER AT EACH POLLING STATION	NUMBER OF NAMES ON LIST BY POLLING DIVISION
	TOTALS BROUGHT FORWARD	443	1,065	277	7	1,792	5,036
2829-02	LENDORE HINDU SCHOOL COR. ENTERPRISE AND SCHOOL STREETS, ENTERPRISE.	72	177	49	0	298	
2829-03	LENDORE HINDU SCHOOL COR. ENTERPRISE AND SCHOOL STREETS, ENTERPRISE.	60	141	53	0	254	
2830-01	LONGDENVILLE GOV'T PRIMARY SCHOOL BRASSO CAPARO VALLEY ROAD, LONGDENVILLE.	50	76	68	0	194	796
*2830-02	LONGDENVILLE GOV'T PRIMARY SCHOOL BRASSO CAPARO VALLEY ROAD, LONGDENVILLE.	76	93	82	1	252	
2831-01	CHAGUANAS NORTH SECONDARY SCHOOL HELEN STREET, LANGE PARK, CHAGUANAS.	96	67	69	0	232	1,048
2831-02	CHAGUANAS NORTH SECONDARY SCHOOL HELEN STREET, LANGE PARK, CHAGUANAS.	117	49	114	1	281	
	TOTALS	914	1,668	712	9	3,303	6,880

^{* -} Polling Station where the ballots of Special Electors were intermixed (Rule 93, of the Election (Amendment) Rules, 1986).

POLLING DIVISION	POLLING STATION	VOTES	REJECTED BALLOTS	VOTES CAST	ELECTORAL LIST		
NUMBER	ADDRESS	HARRY, ERICA MARGARET I.L.P.	HEERA, RONALD HERMAN P.N.M.	TEWARI, MALINDA MERVINA U.N.C.	NUMBER AT EACH POLLING STATION	NUMBER AT EACH POLLING STATION	NUMBER OF NAMES ON LIST BY POLLING DIVISION
	TOTALS BROUGHT FORWARD	914	1,668	712	9	3,303	6,880
2832-01	CHAGUANAS NORTH SECONDARY SCHOOL HELEN STREET, LANGE PARK, CHAGUANAS.	43	142	31	0	216	1,066
2832-02	CHAGUANAS NORTH SECONDARY SCHOOL HELEN STREET, LANGE PARK, CHAGUANAS.	59	143	46	1	249	
	TOTALS	1,016	1,953	789	10	3,768	7,946

ELECTIONS TO THE COUNCIL OF THE CHAGUANAS CORPORATION, 2013 ELECTORAL DISTRICT OF ENTERPRISE SOUTH

I hereby certify that the foregoing is a Statement of the Poll showing the number of votes cast for each Candidate, and do on this 22nd day of October, 2013 declare RONALD HERMAN HEERA elected.

> **GARVIN SEECHARAN** Returning Officer Electoral District of ENTERPRISE SOUTH

POLLING DIVISION	POLLING STATION	VOTES	CAST FOR EACH CAN	IDIDATE	REJECTED BALLOTS	VOTES CAST	ELECTORAL LIST
NUMBER	ADDRESS	BOODHRAM, TELIAH P.N.M.	MAHABIR, SATYANAND U.N.C.	MOHAMMED, FAAIQ SALEEL I.L.P.	NUMBER AT EACH POLLING STATION	NUMBER AT EACH POLLING STATION	NUMBER OF NAMES ON LIST BY POLLING DIVISION
2750-01	FELICITY (SDMS) SCHOOL CACANDEE ROAD, FELICITY.	6	156	134	0	296	1,730
2750-02	FELICITY (SDMS) SCHOOL CACANDEE ROAD, FELICITY.	5	158	132	0	295	
2750-03	FELICITY (SDMS) SCHOOL CACANDEE ROAD, FELICITY.	6	215	168	0	389	
2755-01	CHARLIEVILLE PRESBYTERIAN SCHOOL CARONI SAVANNAH ROAD, CHARLIEVILLE.	5	96	190	0	291	1,606
2755-02	CHARLIEVILLE PRESBYTERIAN SCHOOL CARONI SAVANNAH ROAD, CHARLIEVILLE.	5	147	160	0	312	
2755-03	CHARLIEVILLE PRESBYTERIAN SCHOOL CARONI SAVANNAH ROAD, CHARLIEVILLE.	4	153	122	0	279	
	TOTALS CARRIED FORWARD	31	925	906	0	1,862	3,336

ELECTIONS TO THE COUNCIL OF THE CHAGUANAS CORPORATION, 2013 ELECTORAL DISTRICT OF CHARLIEVILLE

POLLING DIVISION	POLLING STATION	VOTES	CAST FOR EACH CAN	REJECTED BALLOTS	VOTES CAST	ELECTORAL LIST	
NUMBER	ADDRESS	BOODHRAM, TELIAH P.N.M.	MAHABIR, SATYANAND U.N.C.	MOHAMMED, FAAIQ SALEEL I.L.P.	NUMBER AT EACH POLLING STATION	NUMBER AT EACH POLLING STATION	NUMBER OF NAMES ON LIST BY POLLING DIVISION
	TOTALS BROUGHT FORWARD	31	925	906	0	1,862	3,336
2875-01	CHAGUANAS R.C. SCHOOL HENDERSON STREET, CHAGUANAS.	51	81	140	1	273	1,806
2875-02	CHAGUANAS R.C. SCHOOL HENDERSON STREET, CHAGUANAS.	43	100	168	0	311	
2875-03	CHAGUANAS R.C. SCHOOL HENDERSON STREET, CHAGUANAS.	34	100	134	0	268	
2880-01	CHAGUANAS GOV'T PRIMARY SCHOOL 10TH AVENUE, ORCHARD GARDENS, CHAGUANAS.	67	90	162	1	320	1,353
2880-02	CHAGUANAS GOV'T PRIMARY SCHOOL 10TH AVENUE, ORCHARD GARDENS, CHAGUANAS.	43	172	145	1	361	
*2885	CHAGUANAS GOV'T PRIMARY SCHOOL 10TH AVENUE, ORCHARD GARDENS, CHAGUANAS.	39	45	98	1	183	271
	TOTALS	308	1,513	1,753	4	3,578	6,766

^{* -} Polling Station where the ballots of Special Electors were intermixed (Rule 93, of the Election (Amendment) Rules, 1986).

ELECTIONS TO THE COUNCIL OF THE CHAGUANAS CORPORATION, 2013 ELECTORAL DISTRICT OF CHARLIEVILLE

POLLING DIVISION	POLLING STATION	VOTES	CAST FOR EACH CAN	REJECTED BALLOTS	VOTES CAST	ELECTORAL LIST	
NUMBER	ADDRESS	BOODHRAM, TELIAH P.N.M.	NUMBER AT EACH POLLING STATION	NUMBER AT EACH POLLING STATION	NUMBER OF NAMES ON LIST BY POLLING DIVISION		
	TOTALS BROUGHT FORWARD	308	1,513	1,753	4	3,578	6,766
2915-01	CHAGUANAS R.C. SCHOOL HENDERSON STREET, CHAGUANAS.	42	80	100	1	223	948
2915-02	CHAGUANAS R.C. SCHOOL HENDERSON STREET, CHAGUANAS.	34	75	102	0	211	
	TOTALS	384	1,668	1,955	5	4,012	7,714

I hereby certify that the foregoing is a Statement of the Poll showing the number of votes cast for each Candidate, and do on this 22nd day of October, 2013 declare FAAIQ SALEEL MOHAMMED elected.

SONNILAL RAMSAROOP Returning Officer Electoral District of CHARLIEVILLE

ELECTIONS TO THE COUNCIL OF THE CHAGUANAS CORPORATION, 2013 ELECTORAL DISTRICT OF MUNROE ROAD/CARONI SAVANNAH

POLLING DIVISION	POLLING STATION		VOTES CAST FOR	R EACH CANDIDATE		REJECTED BALLOTS	VOTES CAST	ELECTORAL LIST
NUMBER	ADDRESS	DASS, ANTHONY L. U.N.C.	HASRANAH, LYNCIA P.N.M.	MAHABIR, SIMEON TIMOTHY I.L.P.	RAMKISSOON, KRISHNA IND.	NUMBER AT EACH POLLING STATION	NUMBER AT EACH POLLING STATION	NUMBER OF NAMES ON LIST BY POLLING DIVISION
2760	CHARLIEVILLE PRESBYTERIAN PRIMARY SCH. CARONI SAVANNAH ROAD, CHARLIEVILLE.	111	1	193	6	1	312	663
*2761	CHARLIEVILLE PRESBYTERIAN PRIMARY SCH. CARONI SAVANNAH ROAD, CHARLIEVILLE.	85	4	128	5	1	223	355
2762	CHARLIEVILLE PRESBYTERIAN PRIMARY SCH. CARONI SAVANNAH ROAD, CHARLIEVILLE.	182	3	199	4	0	388	685
2765-01	MUNROE ROAD GOV'T PRIMARY SCHOOL SCHOOL LANE, MUNROE ROAD, CUNUPIA.	156	6	139	3	0	304	1,870
2765-02	MUNROE ROAD GOV'T PRIMARY SCHOOL SCHOOL LANE, MUNROE ROAD, CUNUPIA.	105	5	194	7	1	312	
2765-03	MUNROE ROAD GOV'T PRIMARY SCHOOL SCHOOL LANE, MUNROE ROAD, CUNUPIA.	150	0	164	6	0	320	
	TOTALS CARRIED FORWARD	789	19	1,017	31	3	1,859	3,573

^{* -} Polling Station where the ballots of Special Electors were intermixed (Rule 93, of the Election (Amendment) Rules, 1986).

ELECTIONS TO THE COUNCIL OF THE CHAGUANAS CORPORATION, 2013 ELECTORAL DISTRICT OF MUNROE ROAD/CARONI SAVANNAH

POLLING DIVISION	POLLING STATION		VOTES CAST FOR	R EACH CANDIDATE		REJECTED BALLOTS	VOTES CAST	ELECTORAL LIST
NUMBER	ADDRESS	DASS, ANTHONY L. U.N.C.	HASRANAH, LYNCIA P.N.M.	MAHABIR, SIMEON TIMOTHY I.L.P.	RAMKISSOON, KRISHNA IND.	NUMBER AT EACH POLLING STATION	NUMBER AT EACH POLLING STATION	NUMBER OF NAMES ON LIST BY POLLING DIVISION
	TOTALS BROUGHT FORWARD	789	19	1,017	31	3	1,859	3,573
2860-01	ENDEAVOUR HINDU SCHOOL RODNEY ROAD, ENDEAVOUR, CHAGUANAS.	102	8	121	0	3	234	751
2860-02	ENDEAVOUR HINDU SCHOOL RODNEY ROAD, ENDEAVOUR, CHAGUANAS.	94	1	103	0		198	
2865-01	CHARLIEVILLE ASJA PRIMARY SCHOOL ASJA AVENUE, CARONI SAVANNAH ROAD, ST. CHARLES VILLAGE.	92	5	121	8	o	226	842
2865-02	CHARLIEVILLE ASJA PRIMARY SCHOOL ASJA AVENUE, CARONI SAVANNAH ROAD, ST. CHARLES VILLAGE.	84	0	84	8	0	176	
2866	ASJA BOYS' COLLEGE ASJA AVENUE, CARONI SAVANNAH ROAD, ST. CHARLES VILLAGE.	125	17	191	8	0	341	650
2867	SARASWATTIE GIRLS' COLLEGE NEW SETTLEMENT ROAD, CHAGUANAS.	106	17	134	3	0	260	571
	TOTALS	1,392	67	1,771	58	6	3,294	6,387

ELECTIONS TO THE COUNCIL OF THE CHAGUANAS CORPORATION, 2013 ELECTORAL DISTRICT OF MUNROE ROAD/CARONI SAVANNAH

POLLING DIVISION	POLLING STATION		VOTES CAST FOR		REJECTED BALLOTS	VOTES CAST	ELECTORAL LIST	
NUMBER	ADDRESS	DASS, ANTHONY L. U.N.C.	HASRANAH, LYNCIA P.N.M.	NUMBER AT EACH POLLING STATION	NUMBER AT EACH POLLING STATION	NUMBER OF NAMES ON LIST BY POLLING DIVISION		
	TOTALS BROUGHT FORWARD	1,392	67	1,771	58	6	3,294	6,387
2870	CHARLIEVILLE ASJA PRIMARY SCHOOL ASJA AVENUE, CARONI SAVANNAH ROAD, ST. CHARLES VILLAGE.	150	1	265	4	1	421	734
2871	ASJA BOYS' COLLEGE ASJA AVENUE, CARONI SAVANNAH ROAD, ST. CHARLES VILLAGE.	115	2	125	15	0	257	491
	TOTALS	1,657	70	2,161	77	7	3,972	7,612

I hereby certify that the foregoing is a Statement of the Poll showing the number of votes cast for each Candidate, and do on this 22nd day of October, 2013 declare SIMEON MAHABIR elected.

SONNILAL RAMSAROOP
Returning Officer
Electoral District of MUNROE ROAD/CARONI SAVANNAH

ELECTIONS TO THE COUNCIL OF THE DIEGO MARTIN CORPORATION, 2013 ELECTORAL DISTRICT OF CHAGUARAMAS/POINT CUMANA

POLLING DIVISION	POLLING STATION		VOTES CAST FOR EACH CANDIDATE								VOTES CAST	ELECTORAL LIST
NUMBER	ADDRESS	BRADLEY, MARLON ANTHONY N.N.V.	DAVID, ZAYD I.L.P.	FRANCIS, ROGER IND.	JOB, JONATHAN KEVIN IND.	JOSEPH, CHERRYL SEERS TEAM	VANESSA	MONSEGUE, KIZZY AYESHA M.S.J.	SLATER, ENROY P.N.M.	NUMBER AT EACH POLLING STATION	NUMBER AT EACH POLLING STATION	NUMBER OF NAMES ON LIST BY POLLING DIVISION
*0005	GOVERNMENT TRAINING UNIT WESTERN MAIN ROAD, CHAGUARAMAS.	0	10	4	0	1	7	3	59	1	85	119
0010-01	CARENAGE COMMUNITY REGIONAL COMPLEX CROWN TRACE, OFF HAIG STREET, CARENAGE.	5	14	11	1	1	3	0	103	0	138	887
0010-02	CARENAGE COMMUNITY REGIONAL COMPLEX CROWN TRACE, OFF HAIG STREET, CARENAGE.	3	9	7	1	0	0	0	94	0	114	
0011	CARENAGE COMMUNITY REGIONAL COMPLEX CROWN TRACE, OFF HAIG STREET, CARENAGE.	3	4	0	0	0	1	2	44	0	54	187
0015	CARENAGE COMMUNITY REGIONAL COMPLEX CROWN TRACE, OFF HAIG STREET, CARENAGE.	5	31	3	0	0	7	0	160	3	209	530
0020	CARENAGE BOYS' GOV'T SCHOOL SCHOOL STREET, CARENAGE.	15	17	6	0	0	3	4	94	0	139	379
0021	CARENAGE BOYS' GOV'T SCHOOL SCHOOL STREET, CARENAGE.	24	9	4	2	2	6	1	103	0	151	461
	TOTALS CARRIED FORWARD	55	94	35	4	4	27	10	657	4	890	2,563

^{* -} Polling Station where the ballots of Special Electors were intermixed (Rule 93, of the Election (Amendment) Rules, 1986).

ELECTIONS TO THE COUNCIL OF THE DIEGO MARTIN CORPORATION, 2013 ELECTORAL DISTRICT OF CHAGUARAMAS/POINT CUMANA

POLLING DIVISION	POLLING STATION		VOTES CAST FOR EACH CANDIDATE								VOTES CAST	ELECTORAL LIST
NUMBER	ADDRESS	BRADLEY, MARLON ANTHONY N.N.V.	DAVID, ZAYD I.L.P.	FRANCIS, ROGER IND.	JOB, JONATHAN KEVIN IND.	JOSEPH, CHERRYL SEERS TEAM	JOSEPH, VANESSA C.O.P.	MONSEGUE, KIZZY AYESHA M.S.J.	SLATER, ENROY P.N.M.	NUMBER AT EACH POLLING STATION	NUMBER AT EACH POLLING STATION	NUMBER OF NAMES ON LIST BY POLLING DIVISION
	TOTALS BROUGHT FORWARD	79	236	61	7	9	114	27	1,736	5	2,274	6,405
0033	POINT CUMANA GOV'T PRIMARY SCHOOL FITZALLEN STREET, POINT CUMANA.	0	15	2	0	2	17	2	57	0	95	313
0034	POINT CUMANA GOV'T PRIMARY SCHOOL FITZALLEN STREET, POINT CUMANA.	0	31	2	0	4	4	5	93	0	139	497
0035-01	POINT CUMANA GOV'T PRIMARY SCHOOL FITZALLEN STREET, POINT CUMANA.	0	28	5	3	0	8	2	133	0	179	986
0035-02	POINT CUMANA GOV'T PRIMARY SCHOOL FITZALLEN STREET, POINT CUMANA.	2	29	5	2	0	7	3	138	0	186	
0036	POINT CUMANA GOV'T PRIMARY SCHOOL FITZALLEN STREET, POINT CUMANA.	1	34	2	1	0	39	3	98	2	180	542
	TOTALS	82	373	77	13	15	189	42	2,255	7	3,053	8,743

I hereby certify that the foregoing is a Statement of the Poll showing the number of votes cast for each Candidate, and do on this 22nd day of October, 2013 declare ENROY SLATER elected.

LUNA WRIGHT
Returning Officer
Electoral District of CHAGUARAMAS/PT. CUMANA

ELECTIONS TO THE COUNCIL OF THE DIEGO MARTIN CORPORATION, 2013 ELECTORAL DISTRICT OF GLENCOE/GOODWOOD/LA PUERTA

POLLING DIVISION	POLLING STATION	VOTES	REJECTED BALLOTS	VOTES CAST	ELECTORAL DISTRICT		
NUMBER	ADDRESS	ALI, ANGELO C.O.P.	ALONZO, MICHAEL P.N.M.	GOODRIDGE, PENELOPE NATALIE I.L.P.	NUMBER AT EACH POLLING STATION	NUMBER AT EACH POLLING STATION	NUMBER OF NAMES ON LIST BY POLLING DIVISION
*0040	THE INT'L SCHOOL OF PORT OF SPAIN 1, INTERNATIONAL DRIVE, WESTMOORINGS.	25	131	20	0	176	409
0041	THE INT'L SCHOOL OF PORT OF SPAIN 1, INTERNATIONAL DRIVE, WESTMOORINGS.	49	109	37	2	197	620
0042	THE INT'L SCHOOL OF PORT OF SPAIN 1, INTERNATIONAL DRIVE, WESTMOORINGS.	47	62	37	0	146	465
0043-01	THE INT'L SCHOOL OF PORT OF SPAIN 1, INTERNATIONAL DRIVE, WESTMOORINGS.	63	57	37	1	158	768
0043-02	THE INT'L SCHOOL OF PORT OF SPAIN 1, INTERNATIONAL DRIVE, WESTMOORINGS.	46	42	23	0	111	
0045	THE INT'L SCHOOL OF PORT OF SPAIN 1, INTERNATIONAL DRIVE, WESTMOORINGS.	50	71	51	3	175	577
0046	THE INT'L SCHOOL OF PORT OF SPAIN 1, INTERNATIONAL DRIVE, WESTMOORINGS.	70	66	53	5	194	677
	TOTALS CARRIED FORWARD	350	538	258	11	1,157	3,516

^{* -} Polling Station where the ballots of Special Electors were intermixed (Rule 93, of the Election (Amendment) Rules, 1986).

ELECTIONS TO THE COUNCIL OF THE DIEGO MARTIN CORPORATION, 2013 ELECTORAL DISTRICT OF GLENCOE/GOODWOOD/LA PUERTA

POLLING DIVISION	POLLING STATION	VOTES	CAST FOR EACH CAN	REJECTED BALLOTS	VOTES CAST	ELECTORAL DISTRICT	
NUMBER	ADDRESS	ALI, ANGELO C.O.P.	ALONZO, MICHAEL P.N.M.	GOODRIDGE, PENELOPE NATALIE I.L.P.	NUMBER AT EACH POLLING STATION	NUMBER AT EACH POLLING STATION	NUMBER OF NAMES ON LIST BY POLLING DIVISION
	TOTALS BROUGHT FORWARD	350	538	258	11	1,157	3,516
0047	THE INT'L SCHOOL OF PORT OF SPAIN 1, INTERNATIONAL DRIVE, WESTMOORINGS.	88	79	83	1	251	705
0070-01	LA PUERTA GOVERNMENT PRIMARY SCHOOL BROOME STREET, DIEGO MARTIN.	30	130	14	1	175	1,033
0070-02	LA PUERTA GOVERNMENT PRIMARY SCHOOL BROOME STREET, DIEGO MARTIN.	29	123	18	1	171	,
0071-01	LA PUERTA GOVERNMENT PRIMARY SCHOOL BROOME STREET, DIEGO MARTIN.	16	83	15	2	116	827
0071-02	LA PUERTA GOVERNMENT PRIMARY SCHOOL BROOME STREET, DIEGO MARTIN.	31	92	24	1	148	
0072	LA PUERTA GOVERNMENT PRIMARY SCHOOL BROOME STREET, DIEGO MARTIN.	21	129	7	2	159	495
0075-01	LA PUERTA GOVERNMENT PRIMARY SCHOOL BROOME STREET, DIEGO MARTIN.	45	104	14	0	163	826
	TOTALS CARRIED FORWARD	610	1,278	433	19	2,340	7,402

ELECTIONS TO THE COUNCIL OF THE DIEGO MARTIN CORPORATION, 2013 ELECTORAL DISTRICT OF GLENCOE/GOODWOOD/LA PUERTA

POLLING DIVISION	POLLING STATION	VOTES	CAST FOR EACH CAN	DIDATE	REJECTED BALLOTS	VOTES CAST	ELECTORAL DISTRICT
NUMBER	ADDRESS	ALI, ANGELO C.O.P.	ALONZO, MICHAEL P.N.M.	GOODRIDGE, PENELOPE NATALIE I.L.P.	NUMBER AT EACH POLLING STATION	NUMBER AT EACH POLLING STATION	NUMBER OF NAMES ON LIST BY POLLING DIVISION
	TOTALS BROUGHT FORWARD	610	1,278	433	19	2,340	7,402
0075-02	LA PUERTA GOVERNMENT PRIMARY SCHOOL BROOME STREET, DIEGO MARTIN.	25	94	20	0	139	
0076	LA PUERTA GOVERNMENT PRIMARY SCHOOL BROOME STREET, DIEGO MARTIN.	40	134	11	0	185	537
0077	LA PUERTA GOVERNMENT PRIMARY SCHOOL BROOME STREET, DIEGO MARTIN.	15	85	29	0	129	413
0080	DIEGO NARTIN CENTRAL SECONDARY SCHOOL WENDY FITZWILLIAM BOULEVARD, DIAMONDVALE, DIEGO MARTIN.	39	85	31	0	155	444
0081	DIEGO NARTIN CENTRAL SECONDARY SCHOOL WENDY FITZWILLIAM BOULEVARD, DIAMONDVALE, DIEGO MARTIN.	4	166	34	0	204	721
	TOTALS	733	1,842	558	19	3,152	9,517

I hereby certify that the foregoing is a Statement of the Poll showing the number of votes cast for each Candidate, and do on this 22nd day of October, 2013 declare MICHAEL ALONZO elected.

LUNA WRIGHT
Returning Officer
Electoral District of GLENCOE/GOODWOOD/LA PUERTA

ELECTIONS TO THE COUNCIL OF THE DIEGO MARTIN CORPORATION, 2013 ELECTORAL DISTRICT OF COVIGNE/RICHPLAIN

POLLING DIVISION	POLLING STATION	VOTES	CAST FOR EACH CAN	DIDATE	REJECTED BALLOTS	VOTES CAST	ELECTORAL LIST
NUMBER	ADDRESS	CHRISTOPHER, KATTY-ANN P.N.M.	HENRY, HILTON C.O.P.	LAWRENCE, ANGELA I.L.P.	NUMBER AT EACH POLLING STATION	NUMBER AT EACH POLLING STATION	NUMBER OF NAMES ON LIST BY POLLING DIVISION
0082	DIEGO MARTIN CENTRAL SECONDARY SCHOOL WENDY FITZWILLIAM BOULEVARD, DIAMOND VALE, DIEGO MARTIN.	112	25	69	1	207	614
0083	DIEGO MARTIN CENTRAL SECONDARY SCHOOL WENDY FITZWILLIAM BOULEVARD, DIAMOND VALE, DIEGO MARTIN.	129	13	46	0	188	593
*0084-01	DIEGO MARTIN CENTRAL SECONDARY SCHOOL WENDY FITZWILLIAM BOULEVARD, DIAMOND VALE, DIEGO MARTIN.	162	10	29	1	202	742
0084-02	DIEGO MARTIN CENTRAL SECONDARY SCHOOL WENDY FITZWILLIAM BOULEVARD, DIAMOND VALE, DIEGO MARTIN.	103	4	18	1	126	
0105-01	ST. JOHN'S GIRLS R.C. SCHOOL L.P. NO. 51 CHURCH STREET, DIEGO MARTIN.	83	11	29	0	123	826
0105-02	ST. JOHN'S GIRLS R.C. SCHOOL L.P. NO. 51 CHURCH STREET, DIEGO MARTIN.	70	20	22	0	112	
0106	ST. JOHN'S GIRLS R.C. SCHOOL L.P. NO. 51 CHURCH STREET, DIEGO MARTIN.	39	0	9	0	48	206
	TOTALS CARRIED FORWARD	698	83	222	3	1,006	2,981

^{* -} Polling Station where the ballots of Special Electors were intermixed (Rule 93, of the Election (Amendment) Rules, 1986).

ELECTIONS TO THE COUNCIL OF THE DIEGO MARTIN CORPORATION, 2013 ELECTORAL DISTRICT OF COVIGNE/RICHPLAIN

POLLING DIVISION	POLLING STATION	VOTES	CAST FOR EACH CAN	IDIDATE	REJECTED BALLOTS	VOTES CAST	ELECTORAL LIST
NUMBER	ADDRESS	CHRISTOPHER, KATTY-ANN P.N.M.	HENRY, HILTON C.O.P.	LAWRENCE, ANGELA I.L.P.	NUMBER AT EACH POLLING STATION	NUMBER AT EACH POLLING STATION	NUMBER OF NAMES ON LIST BY POLLING DIVISION
	TOTALS BROUGHT FORWARD	698	83	222	3	1,006	2,981
0107-01	ST. JOHN'S GIRLS R.C. SCHOOL L.P. NO. 51 CHURCH STREET, DIEGO MARTIN.	99	11	19	1	130	742
0107-02	ST. JOHN'S GIRLS R.C. SCHOOL L.P. NO. 51 CHURCH STREET, DIEGO MARTIN.	87	12	29	0	128	
0108-01	DIEGO MARTIN GOV'T PRIMARY SCHOOL L.P. NO. 135, DIEGO MARTIN MAIN ROAD, DIEGO MARTIN.	95	9	21	2	127	756
0108-02	DIEGO MARTIN GOV'T PRIMARY SCHOOL L.P. NO. 135, DIEGO MARTIN MAIN ROAD, DIEGO MARTIN.	74	10	12	0	96	
0109	DIEGO MARTIN GOV'T PRIMARY SCHOOL L.P. NO. 135, DIEGO MARTIN MAIN ROAD, DIEGO MARTIN.	128	10	36	0	174	512
0115	DIEGO MARTIN BOYS' R.C. SCHOOL L.P. NO. 51 CHURCH STREET, DIEGO MARTIN.	193	11	36	2	242	712
0120	DIEGO MARTIN BOYS' R.C. SCHOOL L.P. NO. 51 CHURCH STREET, DIEGO MARTIN.	181	19	21	0	221	612
	TOTALS	1,555	165	396	8	1,661	6,315

ELECTIONS TO THE COUNCIL OF THE DIEGO MARTIN CORPORATION, 2013 ELECTORAL DISTRICT OF COVIGNE/RICHPLAIN

POLLING DIVISION	POLLING STATION	VOTES	CAST FOR EACH CAN	REJECTED BALLOTS	VOTES CAST	ELECTORAL LIST	
NUMBER	ADDRESS	CHRISTOPHER, KATTY-ANN P.N.M.	HENRY, HILTON C.O.P.	LAWRENCE, ANGELA I.L.P.	NUMBER AT EACH POLLING STATION	NUMBER AT EACH POLLING STATION	NUMBER OF NAMES ON LIST BY POLLING DIVISION
	TOTALS BROUGHT FORWARD	1,555	165	396	8	1,661	6,315
0121-01	DIEGO MARTIN BOYS' R.C. SCHOOL L.P. NO. 51 CHURCH STREET, DIEGO MARTIN.	96	6	31	0	133	860
0121-02	DIEGO MARTIN BOYS' R.C. SCHOOL L.P. NO. 51 CHURCH STREET, DIEGO MARTIN.	105	11	21	1	138	
0122	DIEGO MARTIN BOYS' R.C. SCHOOL L.P. NO. 51 CHURCH STREET, DIEGO MARTIN.	95	6	42	2	145	547
0123	DIEGO MARTIN BOYS' R.C. SCHOOL L.P. NO. 51 CHURCH STREET, DIEGO MARTIN.	181	13	37	2	233	622
0124	DIEGO MARTIN BOYS' R.C. SCHOOL L.P. NO. 51 CHURCH STREET, DIEGO MARTIN.	98	14	30	0	142	481
	TOTALS CARRIED FORWARD	2,130	215	557	13	2,915	8,825

I hereby certify that the foregoing is a Statement of the Poll showing the number of votes cast for each Candidate, and do on this 22nd day of October, 2013 declare KATTY ANN CHRISTOPHER elected.

LUNA WRIGHT
Returning Officer
Electoral District of COVIGNE/RICHPLAIN

ELECTIONS TO THE COUNCIL OF THE DIEGO MARTIN CORPORATION, 2013 ELECTORAL DISTRICT OF DIAMONDVALE

POLLING DIVISION	POLLING STATION	VOTES	CAST FOR EACH CAN	IDIDATE	REJECTED BALLOTS	VOTES CAST	ELECTORAL LIST
NUMBER	ADDRESS	BEARD, KIRK G. I.L.P.	LA TOUCHE, GAIL DONNA P.N.M.	MARS, ROCKEY C.O.P.	NUMBER AT EACH POLLING STATION	NUMBER AT EACH POLLING STATION	NUMBER OF NAMES ON LIST BY POLLING DIVISION
*0100-01	DIEGO MARTIN CENTRAL SECONDARY SCHOOL WENDY FITZWILLIAM BOULEVARD, DIAMOND VALE, DIEGO MARTIN.	25	111	16	1	153	742
0100-02	DIEGO MARTIN CENTRAL SECONDARY SCHOOL WENDY FITZWILLIAM BOULEVARD, DIAMOND VALE, DIEGO MARTIN.	24	91	28	0	143	
0102	DIEGO MARTIN CENTRAL SECONDARY SCHOOL WENDY FITZWILLIAM BOULEVARD, DIAMOND VALE, DIEGO MARTIN.	44	186	19	0	249	655
0103-01	DIEGO MARTIN CENTRAL SECONDARY SCHOOL WENDY FITZWILLIAM BOULEVARD, DIAMOND VALE, DIEGO MARTIN.	36	153	21	2	212	897
0103-02	DIEGO MARTIN CENTRAL SECONDARY SCHOOL WENDY FITZWILLIAM BOULEVARD, DIAMOND VALE, DIEGO MARTIN.	27	145	14	0	186	
0104	DIEGO MARTIN CENTRAL SECONDARY SCHOOL WENDY FITZWILLIAM BOULEVARD, DIAMOND VALE, DIEGO MARTIN.	39	173	30	1	243	632
0110	DIAMONDVALE GOV'T PRIMARY SCHOOL AQUAMARINE DRIVE, DIAMONDVALE, DIEGO MARTIN.	45	180	20	1	246	590
	TOTALS CARRIED FORWARD	240	1,039	148	5	1,432	3,516

^{* -} Polling Station where the ballots of Special Electors were intermixed (Rule 93, of the Election (Amendment) Rules, 1986).

ELECTIONS TO THE COUNCIL OF THE DIEGO MARTIN CORPORATION, 2013 ELECTORAL DISTRICT OF DIAMONDVALE

POLLING DIVISION	POLLING STATION	VOTES	CAST FOR EACH CAN	REJECTED BALLOTS	VOTES CAST	ELECTORAL LIST	
NUMBER	ADDRESS	BEARD, KIRK G. I.L.P.	LA TOUCHE, GAIL DONNA P.N.M.	MARS, ROCKEY C.O.P.	NUMBER AT EACH POLLING STATION	NUMBER AT EACH POLLING STATION	NUMBER OF NAMES ON LIST BY POLLING DIVISION
	TOTALS BROUGHT FORWARD	240	1,039	148	5	1,432	3,516
0111-01	DIEGO MARTIN GOV'T PRIMARY SCHOOL 135, DIEGO MARTIN MAIN ROAD, DIEGO MARTIN.	26	127	12	0	165	869
0111-02	DIEGO MARTIN GOV'T PRIMARY SCHOOL 135, DIEGO MARTIN MAIN ROAD, DIEGO MARTIN.	23	103	23	0	149	
0112	DIAMONDVALE GOV'T PRIMARY SCHOOL AQUAMARINE DRIVE, DIAMONDVALE, DIEGO MARTIN.	32	191	17	3	243	595
0113	DIAMONDVALE GOV'T PRIMARY SCHOOL AQUAMARINE DRIVE, DIAMONDVALE, DIEGO MARTIN.	28	209	19	0	256	617
0114-01	DIAMONDVALE GOV'T PRIMARY SCHOOL AQUAMARINE DRIVE, DIAMONDVALE, DIEGO MARTIN.	37	155	19	1	212	929
0114-02	DIAMONDVALE GOV'T PRIMARY SCHOOL AQUAMARINE DRIVE, DIAMONDVALE, DIEGO MARTIN.	46	138	20	0	204	
0116	DIAMONDVALE GOV'T PRIMARY SCHOOL AQUAMARINE DRIVE, DIAMONDVALE, DIEGO MARTIN.	33	184	13	1	231	456
	TOTALS CARRIED FORWARD	465	2,146	271	10	2,892	6,982

ELECTIONS TO THE COUNCIL OF THE DIEGO MARTIN CORPORATION, 2013 ELECTORAL DISTRICT OF DIAMONDVALE

POLLING DIVISION	POLLING STATION	VOTES CAST FOR EACH CANDIDATE			REJECTED BALLOTS	VOTES CAST	ELECTORAL LIST
NUMBER	ADDRESS	BEARD, KIRK G. I.L.P.	LA TOUCHE, GAIL DONNA P.N.M.	MARS, ROCKEY C.O.P.	NUMBER AT EACH POLLING STATION	NUMBER AT EACH POLLING STATION	NUMBER OF NAMES ON LIST BY POLLING DIVISION
	TOTALS BROUGHT FORWARD	465	2,146	271	10	2,892	6,982
0117	DIEGO MARTIN NORTH SECONDARY SCHOOL 8, ST. LUCIEN ROAD, DIEGO MARTIN.	54	92	57	0	203	515
0118	DIEGO MARTIN NORTH SECONDARY SCHOOL 8, ST. LUCIEN ROAD, DIEGO MARTIN.	42	79	70	1	192	561
	TOTALS	561	2,317	398	11	3,287	8,058

I hereby certify that the foregoing is a Statement of the Poll showing the number of votes cast for each Candidate, and do on this 22nd day of October, 2013 declare GAIL DONNA LA TOUCHE elected.

MARVA CARTER
Returning Officer
Electoral District of DIAMONDVALE

ELECTIONS TO THE COUNCIL OF THE DIEGO MARTIN CORPORATION, 2013 ELECTORAL DISTRICT OF BAGATELLE/BLUE BASIN

POLLING DIVISION	POLLING STATION	VOTES	CAST FOR EACH CAN	NDIDATE	REJECTED BALLOTS	VOTES CAST	ELECTORAL LIST
NUMBER	ADDRESS	LEWIS, JOSEPH P.N.M.	MARAJ, LISA C.O.P.	STEWART, WILLIAM MICHAEL I.L.P.	NUMBER AT EACH POLLING STATION	NUMBER AT EACH POLLING STATION	NUMBER OF NAMES ON LIST BY POLLING DIVISION
*0125	DIEGO MARTIN NORTH SECONDARY SCHOOL 8, ST. LUCIEN ROAD, DIEGO MARTIN.	156	21	53	2	232	579
0126	PATNA/RIVER ESTATE COMMUNITY CENTRE NORTH POST ROAD, PATNA VILLAGE.	127	83	52	1	263	700
0127	PATNA/RIVER ESTATE COMMUNITY CENTRE NORTH POST ROAD, PATNA VILLAGE.	89	77	33	0	199	555
0128-01	DIEGO MARTIN NORTH SECONDARY SCHOOL 8, ST. LUCIEN ROAD, DIEGO MARTIN.	91	7	54	0	152	764
0128-02	DIEGO MARTIN NORTH SECONDARY SCHOOL 8, ST. LUCIEN ROAD, DIEGO MARTIN.	77	7	43	0	127	
0129	DIEGO MARTIN NORTH SECONDARY SCHOOL 8, ST. LUCIEN ROAD, DIEGO MARTIN.	106	32	49	0	187	526
0131	PATNA/RIVER ESTATE COMMUNITY CENTRE NORTH POST ROAD, PATNA VILLAGE.	46	41	13	1	101	309
	TOTALS CARRIED FORWARD	692	268	297	4	1,261	3,433

^{* -} Polling Station where the ballots of Special Electors were intermixed (Rule 93, of the Election (Amendment) Rules, 1986).

POLLING

DIVISION

0135

POLLING STATION

PATNA/RIVER ESTATE GOV'T PRIMARY SCHOOL

TOTALS CARRIED FORWARD

NORTH POST ROAD, PATNA VILLAGE.

LEWIS,

176

1,703

VOTES CAST FOR EACH CANDIDATE

MARAJ,

REJECTED

BALLOTS

NUMBER

AT EACH

2

14

240

2,652

STEWART,

42

506

VOTES

CAST

NUMBER

AT EACH

ELECTORAL

LIST

NUMBER OF

NAMES ON LIST

659

7,194

20

429

ELECTIONS TO THE COUNCIL OF THE DIEGO MARTIN CORPORATION, 2013 ELECTORAL DISTRICT OF BAGATELLE/BLUE BASIN

POLLING DIVISION	POLLING STATION	VOTES CAST FOR EACH CANDIDATE			REJECTED BALLOTS	VOTES CAST	ELECTORAL LIST
NUMBER	ADDRESS	LEWIS, JOSEPH P.N.M.	MARAJ, LISA C.O.P.	STEWART, WILLIAM MICHAEL I.L.P.	NUMBER AT EACH POLLING STATION	NUMBER AT EACH POLLING STATION	NUMBER OF NAMES ON LIST BY POLLING DIVISION
	TOTALS BROUGHT FORWARD	1,703	429	506	14	2,652	7,194
0136-01	DIEGO MARTIN NORTH SECONDARY SCHOOL 8, ST. LUCIEN ROAD, DIEGO MARTIN.	85	62	40	0	187	
0136-02	DIEGO MARTIN NORTH SECONDARY SCHOOL 8, ST. LUCIEN ROAD, DIEGO MARTIN.	94	60	32	1	187	1,167
0137	PATNA/RIVER ESTATE COMMUNITY CENTRE NORTH POST ROAD, PATNA VILLAGE.	144	66	34	3	247	693
	TOTALS	2,026	617	612	18	3,273	9,054

I hereby certify that the foregoing is a Statement of the Poll showing the number of votes cast for each Candidate, and do on this 22nd day of October, 2013 declare JOSEPH LEWIS elected.

MARVA CARTER
Returning Officer
Electoral District of BAGATELLE/BLUE BASIN

ELECTIONS TO THE COUNCIL OF THE DIEGO MARTIN CORPORATION, 2013 ELECTORAL DISTRICT OF ST. LUCIEN/CAMERON HILL

POLLING DIVISION	POLLING STATION	VOTES CAS	VOTES CAST FOR EACH CANDIDATE			VOTES CAST	ELECTORAL LIST
NUMBER	ADDRESS	EVANGELIST-HUGGINS, MARGARET C.O.P.	LETREN, ANNE I.L.P.	MENDEZ, CATHERINE P.N.M.	NUMBER AT EACH POLLING STATION	NUMBER AT EACH POLLING STATION	NUMBER OF NAMES ON LIST BY POLLING DIVISION
0085	CRYSTAL STREAM GOV'T PRIMARY SCH. GLORIA AVENUE, CRYSTAL STREAM, DIEGO MARTIN.	36	49	97	1	183	603
0086-01	CRYSTAL STREAM GOV'T PRIMARY SCH. GLORIA AVENUE, CRYSTAL STREAM, DIEGO MARTIN.	49	58	81	1	189	1,086
0086-02	CRYSTAL STREAM GOV'T PRIMARY SCH. GLORIA AVENUE, CRYSTAL STREAM, DIEGO MARTIN.	37	68	91	0	196	
0090	PETIT VALLEY BOYS' R.C. SCHOOL MORNE COCO ROAD, PETIT VALLEY.	30	66	166	0	262	697
*0095-01	WESTPORT PRIMARY SDA SCHOOL CHOW QUAN AVENUE, DIEGO MARTIN.	22	41	139	0	202	1,055
0095-02	WESTPORT PRIMARY SDA SCHOOL CHOW QUAN AVENUE, DIEGO MARTIN.	29	46	138	0	213	
0130	DIEGO MARTIN NORTH SEC. SCHOOL 8, ST. LUCIEN ROAD, DIEGO MARTIN.	45	48	60	0	153	487
	TOTALS CARRIED FORWARD	248	376	772	2	1,398	3,928

^{* -} Polling Station where the ballots of Special Electors were intermixed (Rule 93, of the Election (Amendment) Rules, 1986).

ELECTIONS TO THE COUNCIL OF THE DIEGO MARTIN CORPORATION, 2013 ELECTORAL DISTRICT OF ST. LUCIEN/CAMERON HILL

POLLING DIVISION	POLLING STATION	VOTES CAST FOR EACH CANDIDATE			REJECTED BALLOTS	VOTES CAST	ELECTORAL LIST
NUMBER	ADDRESS	EVANGELIST-HUGGINS, MARGARET C.O.P.	LETREN, ANNE I.L.P.	MENDEZ, CATHERINE P.N.M.	NUMBER AT EACH POLLING STATION	NUMBER AT EACH POLLING STATION	NUMBER OF NAMES ON LIST BY POLLING DIVISION
	TOTALS BROUGHT FORWARD	248	376	772	2	1,398	3,928
0150-01	PARAMIN R.C. SCHOOL PARAMIN VILLAGE, MARAVAL.	7	24	86	0	117	786
0150-02	PARAMIN R.C. SCHOOL PARAMIN VILLAGE, MARAVAL.	5	39	113	2	159	
0151-01	PARAMIN R.C. SCHOOL PARAMIN VILLAGE, MARAVAL.	9	45	133	1	188	942
0151-02	PARAMIN R.C. SCHOOL PARAMIN VILLAGE, MARAVAL.	12	33	128	2	175	
0152	PARAMIN R.C. SCHOOL PARAMIN VILLAGE, MARAVAL.	7	45	136	2	190	593
0153	PARAMIN R.C. SCHOOL PARAMIN VILLAGE, MARAVAL.	4	33	96	0	133	484
0155-01	PETIT VALLEY BOYS' R.C. SCHOOL MORNE COCO ROAD, PETIT VALLEY.	13	36	127	0	176	899
	TOTALS CARRIED FORWARD	305	631	1,591	9	2,536	7,632

ELECTIONS TO THE COUNCIL OF THE DIEGO MARTIN CORPORATION, 2013 ELECTORAL DISTRICT OF ST. LUCIEN/CAMERON HILL

POLLING DIVISION	POLLING STATION	VOTES CAST FOR EACH CANDIDATE			REJECTED BALLOTS	VOTES CAST	ELECTORAL LIST
NUMBER	ADDRESS	EVANGELIST-HUGGINS, MARGARET C.O.P.	NUMBER AT EACH POLLING STATION	NUMBER AT EACH POLLING STATION	NUMBER OF NAMES ON LIST BY POLLING DIVISION		
	TOTALS BROUGHT FORWARD	305	631	1,591	9	2,536	7,632
0155-02	PETIT VALLEY BOYS' R.C. SCHOOL MORNE COCO ROAD, PETIT VALLEY.	12	19	124	0	155	
0156	PETIT VALLEY BOYS' R.C. SCHOOL MORNE COCO ROAD, PETIT VALLEY.	47	65	146	1	259	657
0157	PETIT VALLEY BOYS' R.C. SCHOOL MORNE COCO ROAD, PETIT VALLEY.	35	41	129	1	206	574
	TOTALS	399	756	1,990	11	3,156	8,863

I hereby certify that the foregoing is a Statement of the Poll showing the number of votes cast for each Candidate, and do on this 22nd day of October, 2013 declare CATHERINE MENDEZ elected.

CLAUDIA LEWIS
Returning Officer
Electoral District of ST. LUCIEN/CAMERON HILL

ELECTIONS TO THE COUNCIL OF THE DIEGO MARTIN CORPORATION, 2013 ELECTORAL DISTRICT OF MOKA/BOISSIERE NO. 2

POLLING DIVISION	POLLING STATION	VOTES (CAST FOR EACH CANDID	ATE	REJECTED BALLOTS	VOTES CAST	ELECTORAL LIST
NUMBER	ADDRESS	CUNNINGHAM-MARSHALL, JOANNE R. C.O.P.	LETREN, BERNADETTE PAULA I.L.P.	MENDEZ, RICHARD P.N.M.	NUMBER AT EACH POLLING STATION	NUMBER AT EACH POLLING STATION	NUMBER OF NAMES ON LIST BY POLLING DIVISION
0140	PARAMIN R.C. SCHOOL PARAMIN VILLAGE, MARAVAL.	2	81	99	1	183	504
0141	PARAMIN R.C. SCHOOL PARAMIN VILLAGE, MARAVAL.	5	107	141	4	257	641
0145-01	MARAVAL COMMUNITY CENTRE MORNE COCO ROAD, MARAVAL.	29	19	80	0	128	878
0145-02	MARAVAL COMMUNITY CENTRE MORNE COCO ROAD, MARAVAL.	25	17	93	1	136	
*0146	MARAVAL COMMUNITY CENTRE MORNE COCO ROAD, MARAVAL.	53	45	92	2	192	485
0165	LA SEIVA R.C. SCHOOL 85, SADDLE ROAD, MARAVAL.	8	15	127	0	150	655
0166	LA SEIVA R.C. SCHOOL 85, SADDLE ROAD, MARAVAL.	60	32	63	1	156	482
	TOTALS CARRIED FORWARD	182	316	695	9	1,202	3,645

^{* -} Polling Station where the ballots of Special Electors were intermixed (Rule 93, of the Election (Amendment) Rules, 1986).

ELECTIONS TO THE COUNCIL OF THE DIEGO MARTIN CORPORATION, 2013 ELECTORAL DISTRICT OF MOKA/BOISSIERE NO. 2

POLLING DIVISION	POLLING STATION	VOTES (CAST FOR EACH CANDID	PATE	REJECTED BALLOTS	VOTES CAST	ELECTORAL LIST
NUMBER	ADDRESS	CUNNINGHAM-MARSHALL, JOANNE R. C.O.P.	LETREN, BERNADETTE PAULA I.L.P.	MENDEZ, RICHARD P.N.M.	NUMBER AT EACH POLLING STATION	NUMBER AT EACH POLLING STATION	NUMBER OF NAMES ON LIST BY POLLING DIVISION
	TOTALS BROUGHT FORWARD	182	316	695	9	1,202	3,645
0167	LA SEIVA R.C. SCHOOL 85 SADDLE ROAD, MARAVAL.	55	30	73	1	159	463
0168	LA SEIVA R.C. SCHOOL 85 SADDLE ROAD, MARAVAL.	53	30	81	1	165	409
0170-01	MARAVAL R.C. SCHOOL SADDLE ROAD, MARAVAL.	8	20	97	0	125	765
0170-02	MARAVAL R.C. SCHOOL SADDLE ROAD, MARAVAL.	12	20	76	3	111	
0171	MARAVAL R.C. SCHOOL SADDLE ROAD, MARAVAL.	5	35	157	0	197	675
0175	MARAVAL COMMUNITY CENTRE MORNE COCO ROAD, MARAVAL.	11	26	65	0	102	353
0176	MARAVAL R.C. SCHOOL SADDLE ROAD, MARAVAL.	14	42	147	0	203	734
	TOTALS CARRIED FORWARD	340	519	1,391	14	2,264	7,044

ELECTIONS TO THE COUNCIL OF THE DIEGO MARTIN CORPORATION, 2013 ELECTORAL DISTRICT OF MOKA/BOISSIERE NO. 2

POLLING DIVISION	POLLING STATION	VOTES (CAST FOR EACH CANDID	PATE	REJECTED BALLOTS	VOTES CAST	ELECTORAL LIST
NUMBER	ADDRESS	CUNNINGHAM-MARSHALL, JOANNE R. C.O.P.	LETREN, BERNADETTE PAULA I.L.P.	MENDEZ, RICHARD P.N.M.	NUMBER AT EACH POLLING STATION	NUMBER AT EACH POLLING STATION	NUMBER OF NAMES ON LIST BY POLLING DIVISION
0180-01	TOTALS BROUGHT FORWARD MARAVAL R.C. SCHOOL SADDLE ROAD, MARAVAL.	340 19	519 31	1,391 82	14 0	2,264 132	7,044 899
0180-02	MARAVAL R.C. SCHOOL SADDLE ROAD, MARAVAL.	30	25	78	0	133	
0185	LA SEIVA R.C. SCHOOL 85, SADDLE ROAD, MARAVAL.	94	35	53	0	182	559
	TOTALS	483	610	1,604	14	2,711	8,502

I hereby certify that the foregoing is a Statement of the Poll showing the number of votes cast for each Candidate, and do on this 22nd day of October, 2013 declare RICHARD MENDEZ elected.

CLAUDIA LEWIS
Returning Officer
Electoral District of MOKA/BOISSIERE NO. 2

ELECTIONS TO THE COUNCIL OF THE DIEGO MARTIN CORPORATION, 2013 ELECTORAL DISTRICT OF MORNE COCO/ALYCE GLEN

POLLING DIVISION	POLLING STATION	VOTES CAST FOR EACH CANDIDATE			REJECTED BALLOTS	VOTES CAST	ELECTORAL LIST
NUMBER	ADDRESS	BATTOO, EDWARD WILLIAM C.O.P.	BENOIT, ROBERT ERNEST P.N.M.	MURRAY, PHILLIP I.L.P.	NUMBER AT EACH POLLING STATION	NUMBER AT EACH POLLING STATION	NUMBER OF NAMES ON LIST BY POLLING DIVISION
0055	FOUR ROADS GOV'T PRIMARY SCHOOL UNION ROAD, FOUR ROADS, DIEGO MARTIN.	12	144	34	0	190	534
0060-01	MARIA GORETTI PREP. SCHOOL 73, MORNE COCO ROAD, PETIT VALLEY.	57	133	45	2	237	1,196
0060-02	MARIA GORETTI PREP. SCHOOL 73, MORNE COCO ROAD, PETIT VALLEY.	58	114	35	0	207	
0065	MARIA GORETTI PREP. SCHOOL 73, MORNE COCO ROAD, PETIT VALLEY.	71	80	62	1	214	586
0067	MARIA GORETTI PREP. SCHOOL 73, MORNE COCO ROAD, PETIT VALLEY.	65	109	50	0	224	616
0158-01	PETIT VALLEY GIRLS' RC SCHOOL MORNE COCO ROAD, PETIT VALLEY.	31	84	29	2	146	802
	TOTALS CARRIED FORWARD	294	664	255	5	1,218	3,734

ELECTIONS TO THE COUNCIL OF THE DIEGO MARTIN CORPORATION, 2013 ELECTORAL DISTRICT OF MORNE COCO/ALYCE GLEN

POLLING DIVISION	POLLING STATION	VOTES CAST FOR EACH CANDIDATE			REJECTED BALLOTS	VOTES CAST	ELECTORAL LIST
NUMBER	ADDRESS	BATTOO, EDWARD WILLIAM C.O.P.	BENOIT, ROBERT ERNEST P.N.M.	MURRAY, PHILLIP I.L.P.	NUMBER AT EACH POLLING STATION	NUMBER AT EACH POLLING STATION	NUMBER OF NAMES ON LIST BY POLLING DIVISION
	TOTALS BROUGHT FORWARD	294	664	255	5	1,218	3,734
0158-02	PETIT VALLEY GIRLS' RC SCHOOL MORNE COCO ROAD, PETIT VALLEY.	28	101	22	0	151	
0159	PETIT VALLEY GIRLS' RC SCHOOL MORNE COCO ROAD, PETIT VALLEY.	21	168	36	1	226	694
0160	PETIT VALLEY GIRLS' RC SCHOOL MORNE COCO ROAD, PETIT VALLEY.	17	137	30	0	184	691
0161-01	PETIT VALLEY GIRLS' RC SCHOOL MORNE COCO ROAD, PETIT VALLEY.	8	128	23	0	159	920
0161-02	PETIT VALLEY GIRLS' RC SCHOOL MORNE COCO ROAD, PETIT VALLEY.	11	107	23	1	142	
0162	BRYN MAWR PRIVATE PRIMARY SCHOOL MORNE COCO ROAD, PETIT VALLEY.	33	203	23	0	259	699
	TOTALS	412	1,508	412	7	2,339	6,738

ELECTIONS TO THE COUNCIL OF THE DIEGO MARTIN CORPORATION, 2013 ELECTORAL DISTRICT OF MORNE COCO/ALYCE GLEN

POLLING DIVISION	POLLING STATION	VOTES CAST FOR EACH CANDIDATE			REJECTED BALLOTS	VOTES CAST	ELECTORAL LIST
NUMBER	ADDRESS	BATTOO, EDWARD WILLIAM C.O.P.	BENOIT, ROBERT ERNEST P.N.M.	MURRAY, PHILLIP I.L.P.	NUMBER AT EACH POLLING STATION	NUMBER AT EACH POLLING STATION	NUMBER OF NAMES ON LIST BY POLLING DIVISION
	TOTALS BROUGHT FORWARD	412	1,508	412	7	2,339	6,738
*0163-01	BRYN MAWR PRIVATE PRIMARY SCHOOL MORNE COCO ROAD, PETIT VALLEY.	9	197	47	1	254	937
0163-02	BRYN MAWR PRIVATE PRIMARY SCHOOL MORNE COCO ROAD, PETIT VALLEY.	2	112	17	2	133	
0164	BRYN MAWR PRIVATE PRIMARY SCHOOL MORNE COCO ROAD, PETIT VALLEY.	24	155	24	0	203	550
	TOTALS	447	1,972	500	10	2,929	8,225

^{* -} Polling Station where the ballots of Special Electors were intermixed (Rule 93, of the Election (Amendment) Rules, 1986).

I hereby certify that the foregoing is a Statement of the Poll showing the number of votes cast for each Candidate, and do on this 22nd day of October, 2013 declare ROBERT ERNEST BENOIT elected.

HEADLEY SMITH
Returning Officer
Electoral District of MORNE COCO/ALYCE GLEN

ELECTIONS TO THE COUNCIL OF THE DIEGO MARTIN CORPORATION, 2013 ELECTORAL DISTRICT OF PETIT VALLEY/COCORITE

POLLING DIVISION	POLLING STATION	VOTES	CAST FOR EACH CAN	NDIDATE	REJECTED BALLOTS	VOTES CAST	ELECTORAL LIST
NUMBER	ADDRESS	JONES, KATHY ANN C.O.P.	LONG, ROXANNE P.N.M.	REID, RICHARD I.L.P.	NUMBER AT EACH POLLING STATION	NUMBER AT EACH POLLING STATION	NUMBER OF NAMES ON LIST BY POLLING DIVISION
0050-01	LA PUERTA GOVERNMENT PRIMARY SCHOOL L.P. NO. 10 BROOME STREET, LA PUERTA, DIEGO MARTIN.	42	51	39	1	133	1,011
0050-02	LA PUERTA GOVERNMENT PRIMARY SCHOOL L.P. NO. 10 BROOME STREET, LA PUERTA, DIEGO MARTIN.	53	48	55	0	156	
0051	FOUR ROADS GOV'T PRIMARY SCHOOL UNION ROAD, FOUR ROADS, DIEGO MARTIN.	2	124	11	1	138	430
0052	THE INT'L SCHOOL OF PORT OF SPAIN 1, INTERNATIONAL DRIVE, WESTMOORINGS.	68	51	50	0	169	485
0053	FOUR ROADS GOV'T PRIMARY SCHOOL UNION ROAD, FOUR ROADS, DIEGO MARTIN.	11	162	113	1	287	706
0054	FOUR ROADS GOV'T PRIMARY SCHOOL UNION ROAD, FOUR ROADS, DIEGO MARTIN.	17	141	36	0	194	529
*0056	FOUR ROADS GOV'T PRIMARY SCHOOL UNION ROAD, FOUR ROADS, DIEGO MARTIN.	9	135	17	0	161	332
	TOTALS CARRIED FORWARD	202	712	321	3	1,238	3,493

^{* -} Polling Station where the ballots of Special Electors were intermixed (Rule 93, of the Election (Amendment) Rules, 1986).

POLLING DIVISION	POLLING STATION	VOTES	VOTES CAST FOR EACH CANDIDATE			VOTES CAST	ELECTORAL LIST
NUMBER	ADDRESS	JONES, KATHY ANN C.O.P.	LONG, ROXANNE P.N.M.	REID, RICHARD I.L.P.	NUMBER AT EACH POLLING STATION	NUMBER AT EACH POLLING STATION	NUMBER OF NAMES ON LIST BY POLLING DIVISION
	TOTALS BROUGHT FORWARD	202	712	321	3	1,238	3,493
0066-01	SIMEON ROAD COMMUNITY CENTRE SPAROW DRIVE, SIMEON ROAD, PETIT VALLEY.	23	65	26	2	116	774
0066-02	SIMEON ROAD COMMUNITY CENTRE SPAROW DRIVE, SIMEON ROAD, PETIT VALLEY.	25	75	25	0	125	
0226	MUCURAPO BOYS' R.C. SCHOOL 19, GEORGE CABRAL STREET, ST. JAMES.	13	114	28	1	156	554
0227	MUCURAPO BOYS' R.C. SCHOOL 19, GEORGE CABRAL STREET, ST. JAMES.	10	149	30	0	189	602
0228-01	COCORITE GOV'T PRIMARY SCHOOL 5, LADY HOCHOY CIRCULAR ROAD, COCORITE.	3	92	37	1	133	864
0228-02	COCORITE GOV'T PRIMARY SCHOOL 5, LADY HOCHOY CIRCULAR ROAD, COCORITE.	4	122	22	0	148	
0229	COCORITE GOV'T PRIMARY SCHOOL 5, LADY HOCHOY CIRCULAR ROAD, COCORITE.	4	129	36	2	171	551
	TOTALS	284	1,458	525	9	2,276	6,838

ELECTIONS TO THE COUNCIL OF THE DIEGO MARTIN CORPORATION, 2013 ELECTORAL DISTRICT OF PETIT VALLEY/COCORITE

POLLING DIVISION	POLLING STATION	VOTES CAST FOR EACH CANDIDATE			REJECTED BALLOTS	VOTES CAST	ELECTORAL LIST
NUMBER	ADDRESS	JONES, KATHY ANN C.O.P.	LONG, ROXANNE P.N.M.	REID, RICHARD I.L.P.	NUMBER AT EACH POLLING STATION	NUMBER AT EACH POLLING STATION	NUMBER OF NAMES ON LIST BY POLLING DIVISION
	TOTALS BROUGHT FORWARD	284	1,458	525	9	2,276	6,838
0230-01	MUCURAPO BOYS' R.C. SCHOOL GEORGE CABRAL STREET, ST. JAMES.	3	94	51	0	148	884
0230-02	MUCURAPO BOYS' R.C. SCHOOL GEORGE CABRAL STREET, ST. JAMES.	7	129	49	0	185	
0231	COCORITE GOV'T PRIMARY SCHOOL 5 LADY HOCHOY CIRCULAR ROAD, COCORITE.	11	125	34	0	170	492
0232	MUCURAPO BOYS' R.C. SCHOOL GEORGE CABRAL STREET, ST. JAMES.	16	80	9	0	105	390
	TOTALS	321	1,886	668	9	2,884	8,604

I hereby certify that the foregoing is a Statement of the Poll showing the number of votes cast for each Candidate, and do on this 22nd day of October, 2013 declare ROXANNE LONG elected.

HEADLEY SMITH
Returning Officer
Electoral District of PETIT VALLEY/COCORITE

ELECTIONS TO THE COUNCIL OF THE DIEGO MARTIN CORPORATION, 2013 ELECTORAL DISTRICT OF BELLEVUE/BOISSIERE NO. 1

POLLING DIVISION	POLLING STATION	VOTES CAST FOR EACH CANDIDATE			REJECTED BALLOTS	VOTES CAST	ELECTORAL LIST
NUMBER	ADDRESS	RODRIGUEZ, SUSAN ELENIA I.L.P.	SIMMONS, HILLERY C.O.P.	SOLOMON, KERN DEON P.N.M.	NUMBER AT EACH POLLING STATION	NUMBER AT EACH POLLING STATION	NUMBER OF NAMES ON LIST BY POLLING DIVISION
0190-01	BOISSIERE VILLAGE R.C. SCHOOL VALLOT STREET, BOISSIERE NO. 1.	100	84	81	2	267	716
*0195	BOISSIERE VILLAGE R.C. SCHOOL VALLOT STREET, BOISSIERE NO. 1.	26	6	60	2	94	122
0205	BOISSIERE VILLAGE R.C. SCHOOL VALLOT STREET, BOISSIERE NO. 1.	16	35	48	1	100	352
0207-01	LA SEIVA R.C. SCHOOL 85, SADDLE ROAD, MARAVAL.	49	47	89	0	185	1,120
0207-02	LA SEIVA R.C. SCHOOL 85, SADDLE ROAD, MARAVAL.	40	26	53	0	119	
0210-01	ASCENSION ANGLICAN SCHOOL SCHOOL ROAD, BELLEVUE, LONG CIRCULAR.	16	14	80	0	110	775
0210-02	ASCENSION ANGLICAN SCHOOL SCHOOL ROAD, BELLEVUE, LONG CIRCULAR.	23	32	72	0	127	
	TOTALS CARRIED FORWARD	270	244	483	5	1,002	3,085

^{* -} Polling Station where the ballots of Special Electors were intermixed (Rule 93, of the Election (Amendment) Rules, 1986).

ELECTIONS TO THE COUNCIL OF THE DIEGO MARTIN CORPORATION, 2013 ELECTORAL DISTRICT OF BELLEVUE/BOISSIERE NO. 1

POLLING DIVISION	POLLING STATION	VOTES (CAST FOR EACH CA	NDIDATE	REJECTED BALLOTS	VOTES CAST	ELECTORAL LIST
NUMBER	ADDRESS	RODRIGUEZ, SUSAN ELENIA I.L.P.	SIMMONS, HILLERY C.O.P.	SOLOMON, KERN DEON P.N.M.	NUMBER AT EACH POLLING STATION	NUMBER AT EACH POLLING STATION	NUMBER OF NAMES ON LIST BY POLLING DIVISION
	TOTALS BROUGHT FORWARD	270	244	483	5	1,002	3,085
0215	DIBE/BELLEVUE/DUNDONALD HILL COMMUNITY CENTRE, POLE 8, BELLEVUE TERRACE, LONG CIRCULAR.	16	4	176	2	198	627
0216	DIBE/BELLEVUE/DUNDONALD HILL COMMUNITY CENTRE, POLE 8, BELLEVUE TERRACE, LONG CIRCULAR.	26	11	117	0	154	509
0218	ASCENSION ANGLICAN SCHOOL SCHOOL ROAD, BELLEVUE, LONG CIRCULAR.	14	11	139	0	164	407
0219-01	ASCENSION ANGLICAN SCHOOL SCHOOL ROAD, BELLEVUE, LONG CIRCULAR.	16	2	111	2	131	801
0219-02	ASCENSION ANGLICAN SCHOOL SCHOOL ROAD, BELLEVUE, LONG CIRCULAR.	14	7	137	1	159	
0220-01	DIBE/BELLEVUE/DUNDONALD HILL COMMUNITY CENTRE, POLE 8, BELLEVUE TERRACE, LONG CIRCULAR.	9	18	160	0	187	841
0220-02	DIBE/BELLEVUE/DUNDONALD HILL COMMUNITY CENTRE, POLE 8, BELLEVUE TERRACE, LONG CIRCULAR.	5	8	150	0	163	
	TOTALS CARRIED FORWARD	370	305	1,473	10	2,158	6,270

ELECTIONS TO THE COUNCIL OF THE DIEGO MARTIN CORPORATION, 2013 ELECTORAL DISTRICT OF BELLEVUE/BOISSIERE NO. 1

POLLING DIVISION	POLLING STATION	VOTES CAST FOR EACH CANDIDATE			REJECTED BALLOTS	VOTES CAST	ELECTORAL LIST
NUMBER	ADDRESS	RODRIGUEZ, SUSAN ELENIA I.L.P.	SIMMONS, HILLERY C.O.P.	SOLOMON, KERN DEON P.N.M.	NUMBER AT EACH POLLING STATION	NUMBER AT EACH POLLING STATION	NUMBER OF NAMES ON LIST BY POLLING DIVISION
	TOTALS BROUGHT FORWARD	370	305	1,473	10	2,158	6,270
0223	UPPER BOURNES ROAD COMMUNITY CENTRE BACK STREET, UPPER BOURNES ROAD, ST. JAMES.	6	10	75	4	95	262
0224	UPPER BOURNES ROAD COMMUNITY CENTRE BACK STREET, UPPER BOURNES ROAD, ST. JAMES.	11	4	96	0	111	410
0225-01	MUCURAPO WEST SECONDARY SCHOOL 1, MUCURAPO ROAD, ST. JAMES.	10	4	181	0	195	1,198
0225-02	MUCURAPO WEST SECONDARY SCHOOL 1, MUCURAPO ROAD, ST. JAMES.	25	4	127	0	156	
	TOTALS	422	327	1,952	14	2,715	8,140

I hereby certify that the foregoing is a Statement of the Poll showing the number of votes for each candidate, and do on this 22nd day of October, 2013 declare KERN DEON SOLOMON elected.

HEADLEY SMITH
Returning Officer
Electoral District of BELLEVUE/BOISSIERE NO. 1

ELECTIONS TO THE COUNCIL OF THE SAN JUAN/LAVENTILLE CORPORATION, 2013 ELECTORAL DISTRICT OF MARACAS BAY/SANTA CRUZ/LA FILLETTE

POLLING DIVISION	POLLING STATION	VOTES	VOTES CAST FOR EACH CANDIDATE			VOTES CAST	ELECTORAL LIST
NUMBER	ADDRESS	DIAZ, RICHARDSON U.N.C.	LARA, LYNDON P.N.M.	RAMDEEN, GEEWAN I.L.P.	NUMBER AT EACH POLLING STATION	NUMBER AT EACH POLLING STATION	NUMBER OF NAMES ON LIST BY POLLING DIVISION
0920	SANTA CRUZ R.C. PRIMARY SCHOOL SADDLE ROAD, SANTA CRUZ.	90	145	29	2	266	670
0921-01	SANTA CRUZ R.C. PRIMARY SCHOOL SADDLE ROAD, SANTA CRUZ.	16	145	15	1	177	773
0921-02	SANTA CRUZ R.C. PRIMARY SCHOOL SADDLE ROAD, SANTA CRUZ.	21	122	25	1	169	
0922	SANTA CRUZ R.C. PRIMARY SCHOOL SADDLE ROAD, SANTA CRUZ.	12	106	14	1	133	357
0923	SANTA CRUZ R.C. PRIMARY SCHOOL SADDLE ROAD, SANTA CRUZ.	12	97	15	1	125	368
0925-01	LA PASTORA GOVERNMENT PRIMARY SCHOOL SCHOOL ROAD, LA PASTORA MAIN ROAD, SANTA CRUZ.	58	96	60	0	214	1,880
	TOTALS CARRIED FORWARD	209	711	158	6	1,084	4,048

ELECTIONS TO THE COUNCIL OF THE SAN JUAN/LAVENTILLE CORPORATION, 2013 ELECTORAL DISTRICT OF MARACAS BAY/SANTA CRUZ/LA FILLETTE

POLLING DIVISION	POLLING STATION	VOTES	CAST FOR EACH CAN	NDIDATE	REJECTED BALLOTS	VOTES CAST	ELECTORAL LIST
NUMBER	ADDRESS	DIAZ, RICHARDSON U.N.C.	LARA, LYNDON P.N.M.	RAMDEEN, GEEWAN I.L.P.	NUMBER AT EACH POLLING STATION	NUMBER AT EACH POLLING STATION	NUMBER OF NAMES ON LIST BY POLLING DIVISION
	TOTALS BROUGHT FORWARD	209	711	158	6	1,084	4,048
0925-02	LA PASTORA GOVERNMENT PRIMARY SCHOOL SCHOOL ROAD, LA PASTORA MAIN ROAD, SANTA CRUZ.	68	102	41	0	211	
0925-03	LA PASTORA GOVERNMENT PRIMARY SCHOOL SCHOOL ROAD, LA PASTORA MAIN ROAD, SANTA CRUZ.	65	92	51	2	210	
0930	MARACAS BAY COMMUNITY CENTRE SAVANNAH ROAD, VIA GRAND FOND ROAD, MARACAS.	26	46	26	0	98	473
0935-01	LA PASTORA COMMUNITY CENTRE COR. LA PASTORA MAIN ROAD & CAPRIATA ROAD, SANTA CRUZ.	41	123	35	1	200	1,259
0935-02	LA PASTORA COMMUNITY CENTRE COR. LA PASTORA MAIN ROAD & CAPRIATA ROAD, SANTA CRUZ.	44	120	54	1	219	
0940-01	SANTA CRUZ R.C. PRIMARY SCHOOL SADDLE ROAD, SANTA CRUZ.	25	139	37	0	201	989
	TOTALS CARRIED FORWARD	478	1,333	402	10	2,223	6,769

ELECTIONS TO THE COUNCIL OF THE SAN JUAN/LAVENTILLE CORPORATION, 2013 ELECTORAL DISTRICT OF MARACAS BAY/SANTA CRUZ/LA FILLETTE

POLLING DIVISION	POLLING STATION	VOTES	CAST FOR EACH CAI	NDIDATE	REJECTED BALLOTS	VOTES CAST	ELECTORAL LIST
NUMBER	ADDRESS	DIAZ, RICHARDSON U.N.C.	LARA, LYNDON P.N.M.	RAMDEEN, GEEWAN I.L.P.	NUMBER AT EACH POLLING STATION	NUMBER AT EACH POLLING STATION	NUMBER OF NAMES ON LIST BY POLLING DIVISION
	TOTALS BROUGHT FORWARD	478	1,333	402	10	2,223	6,769
0940-02	SANTA CRUZ R.C. PRIMARY SCHOOL SADDLE ROAD, SANTA CRUZ.	33	124	27	0	184	
0945-01	CANTARO COMMUNITY CENTRE CORNER JAMES & CHARLES STREETS, CANTARO VILLAGE, SANTA CRUZ.	21	171	34	1	227	2,072
0945-02	CANTARO COMMUNITY CENTRE CORNER JAMES & CHARLES STREETS, CANTARO VILLAGE, SANTA CRUZ.	23	182	32	3	240	
0945-03	CANTARO COMMUNITY CENTRE CORNER JAMES & CHARLES STREETS, CANTARO VILLAGE, SANTA CRUZ.	19	199	32	0	250	
*0950	SCHOOL FOR THE BLIND LP NO. 159 SADDLE ROAD, PAX VALE, SANTA CRUZ.	26	154	31	0	211	448
0952-01	SCHOOL FOR THE BLIND LP NO. 159 SADDLE ROAD, PAX VALE, SANTA CRUZ.	31	105	22	4	162	865
	TOTALS	631	2,268	580	18	3,497	10,154

^{* -} Polling Station where the ballots of Special Electors were intermixed (Rule 93, of the Election (Amendment) Rules, 1986).

ELECTIONS TO THE COUNCIL OF THE SAN JUAN/LAVENTILLE CORPORATION, 2013 ELECTORAL DISTRICT OF MARACAS BAY/SANTA CRUZ/LA FILLETTE

POLLING DIVISION	POLLING STATION	VOTES	CAST FOR EACH CAI	NDIDATE	REJECTED BALLOTS	VOTES CAST	ELECTORAL LIST
NUMBER	ADDRESS	DIAZ, RICHARDSON U.N.C.	LARA, LYNDON P.N.M.	RAMDEEN, GEEWAN I.L.P.	NUMBER AT EACH POLLING STATION	NUMBER AT EACH POLLING STATION	NUMBER OF NAMES ON LIST BY POLLING DIVISION
	TOTALS BROUGHT FORWARD	631	2,268	580	18	3,497	10,154
0952-02	SCHOOL FOR THE BLIND LP NO. 159 SADDLE ROAD, PAX VALE, SANTA CRUZ.	29	83	28	5	145	
1905	LAS CUEVAS GOVERNMENT SCHOOL VILLAGE ROAD, ST. MICHAEL VILLAGE, LAS CUEVAS.	11	76	27	0	114	629
1910	BLANCHISSEUSE SECONDARY SCHOOL PARIA MAIN ROAD, LA FILLETTE.	2	98	13	0	113	315
	TOTALS	673	2,525	648	23	3,869	11,098

I hereby certify that the foregoing is a Statement of the Poll showing the number of votes cast for each Candidate, and do on this 22nd day of October, 2013 declare LYNDON LARA elected.

CLARENCE LEACH
Returning Officer
Electoral District of MARACAS BAY/SANTA CRUZ/LA FILLETTE

ELECTIONS TO THE COUNCIL OF THE SAN JUAN/LAVENTILLE CORPORATION, 2013 ELECTORAL DISTRICT OF FEBEAU/BOURG MULATRESSE

POLLING DIVISION	POLLING STATION	VOTES	CAST FOR EACH CAN	DIDATE	REJECTED BALLOTS	VOTES CAST	ELECTORAL LIST
NUMBER	ADDRESS	CELESTINE, ROGER CHARLES I.L.P.	COKER, ELDON P.N.M.	WORRELL, GAIL U.N.C.	NUMBER AT EACH POLLING STATION	NUMBER AT EACH POLLING STATION	NUMBER OF NAMES ON LIST BY POLLING DIVISION
*0951	SANTA CRUZ PRESBYTERIAN PRIMARY SCH. SADDLE ROAD, LOWER SANTA CRUZ.	54	199	17	3	273	730
0953-01	SANTA CRUZ PRESBYTERIAN PRIMARY SCH. SADDLE ROAD, LOWER SANTA CRUZ.	26	108	12	4	150	784
0953-02	SANTA CRUZ PRESBYTERIAN PRIMARY SCH. SADDLE ROAD, LOWER SANTA CRUZ.	16	72	12	1	101	
1010-01	SAN JUAN NORTH SECONDARY SCHOOL LP NO. 72 SADDLE ROAD, BOURG MULATRESSE, SAN JUAN.	33	181	4	2	220	2,407
1010-02	SAN JUAN NORTH SECONDARY SCHOOL LP NO. 72 SADDLE ROAD, BOURG MULATRESSE, SAN JUAN.	33	167	6	2	208	
1010-03	SAN JUAN NORTH SECONDARY SCHOOL LP NO. 72 SADDLE ROAD, BOURG MULATRESSE, SAN JUAN.	43	130	5	0	178	
1010-04	SAN JUAN NORTH SECONDARY SCHOOL LP NO. 72 SADDLE ROAD, BOURG MULATRESSE, SAN JUAN.	27	144	5	0	176	
	TOTALS CARRIED FORWARD	232	1,001	61	12	1,306	3,921

^{* -} Polling Station where the ballots of Special Electors were intermixed (Rule 93, of the Election (Amendment) Rules, 1986).

ELECTIONS TO THE COUNCIL OF THE SAN JUAN/LAVENTILLE CORPORATION, 2013 ELECTORAL DISTRICT OF FEBEAU/BOURG MULATRESSE

POLLING DIVISION	POLLING STATION	VOTES	CAST FOR EACH CAN	DIDATE	REJECTED BALLOTS	VOTES CAST	ELECTORAL LIST
NUMBER	ADDRESS	CELESTINE, ROGER CHARLES I.L.P.	COKER, ELDON P.N.M.	WORRELL, GAIL U.N.C.	NUMBER AT EACH POLLING STATION	NUMBER AT EACH POLLING STATION	NUMBER OF NAMES ON LIST BY POLLING DIVISION
	TOTALS BROUGHT FORWARD	232	1,001	61	12	1,306	3,921
1015-01	SAN JUAN NORTH SECONDARY SCHOOL LP NO. 72 SADDLE ROAD, BOURG MULATRESSE, SAN JUAN.	75	164	14	0	253	2,989
1015-02	SAN JUAN NORTH SECONDARY SCHOOL LP NO. 72 SADDLE ROAD, BOURG MULATRESSE, SAN JUAN.	84	142	8	1	235	
1015-03	SAN JUAN NORTH SECONDARY SCHOOL LP NO. 72 SADDLE ROAD, BOURG MULATRESSE, SAN JUAN.	93	112	10	0	215	
1015-04	SAN JUAN NORTH SECONDARY SCHOOL LP NO. 72 SADDLE ROAD, BOURG MULATRESSE, SAN JUAN.	46	78	10	1	135	
1015-05	SAN JUAN NORTH SECONDARY SCHOOL LP NO. 72 SADDLE ROAD, BOURG MULATRESSE, SAN JUAN.	59	105	11	1	176	
1020-01	BOURG MULATRESSE R.C. SCHOOL LP NO. 72 SADDLE ROAD, BOURG MULATRESSE, SAN JUAN.	118	83	7	0	208	1,576
1020-02	BOURG MULATRESSE R.C. SCHOOL, LP NO. 72 SADDLE ROAD, BOURG MULATRESSE, SAN JUAN.	97	70	15	0	182	
	TOTALS CARRIED FORWARD	804	1,755	136	15	2,710	8,486

ELECTIONS TO THE COUNCIL OF THE SAN JUAN/LAVENTILLE CORPORATION, 2013 ELECTORAL DISTRICT OF FEBEAU/BOURG MULATRESSE

POLLING DIVISION	POLLING STATION	VOTES	CAST FOR EACH CAN	DIDATE	REJECTED BALLOTS	VOTES CAST	ELECTORAL LIST
NUMBER	ADDRESS	CELESTINE, ROGER CHARLES I.L.P.	COKER, ELDON P.N.M.	WORRELL, GAIL U.N.C.	NUMBER AT EACH POLLING STATION	NUMBER AT EACH POLLING STATION	NUMBER OF NAMES ON LIST BY POLLING DIVISION
1020-03	TOTALS BROUGHT FORWARD BOURG MULATRESSE R.C. SCHOOL LP NO. 72 SADDLE ROAD,	804 79	1,755 84	136 25	15 0	2,710 188	8,486
1025	BOURG MULATRESSE, SAN JUAN. BOURG MULATRESSE R.C. SCHOOL LP NO. 72 SADDLE ROAD, BOURG MULATRESSE, SAN JUAN.	71	158	17	0	246	716
1026	BOURG MULATRESSE R.C. SCHOOL LP NO. 72 SADDLE ROAD, BOURG MULATRESSE, SAN JUAN.	51	137	12	0	200	722
	TOTALS	1,005	2,134	190	15	3,344	9,924

I hereby certify that the foregoing is a Statement of the Poll showing the number of votes cast for each Candidate, and do on this 22nd day of October, 2013 declare ELDON COKER elected.

CLARENCE LEACH
Returning Officer
Electoral District of FEBEAU/BOURG MULATRESSE

POLLING DIVISION	POLLING STATION	VOTES	CAST FOR EACH CAN	DIDATE	REJECTED BALLOTS	VOTES CAST	ELECTORAL LIST
NUMBER	ADDRESS	BUCCHAN, KERWIN I.L.P.	FRANCIS, KATHY ANN U.N.C.	LAMBKIN, FRANZ P.N.M.	NUMBER AT EACH POLLING STATION	NUMBER AT EACH POLLING STATION	NUMBER OF NAMES ON LIST BY POLLING DIVISION
0995	ST. DOMINIC'S R.C. SCHOOL 1 TAPANA STREET, MORVANT.	24	11	170	3	208	543
1000-01	MORVANT A.C. PRIMARY SCHOOL DOS SANTOS STREET, MORVANT.	38	2	194	2	236	1,426
1000-02	MORVANT A.C. PRIMARY SCHOOL DOS SANTOS STREET, MORVANT.	36	8	203	0	247	
1005-01	RUSSELL LATAPY SECONDARY SCHOOL CIPRIANI STREET, MORVANT.	42	1	130	0	173	1,918
1005-02	RUSSELL LATAPY SECONDARY SCHOOL CIPRIANI STREET, MORVANT.	24	6	82	0	112	
1005-03	RUSSELL LATAPY SECONDARY SCHOOL CIPRIANI STREET, MORVANT.	36	6	94	0	136	
	TOTALS CARRIED FORWARD	200	34	873	5	1,112	3,887

ELECTIONS TO THE COUNCIL OF THE SAN JUAN/LAVENTILLE CORPORATION, 2013 ELECTORAL DISTRICT OF MORVANT

POLLING DIVISION	POLLING STATION	VOTES	CAST FOR EACH CAN	DIDATE	REJECTED BALLOTS	VOTES CAST	ELECTORAL LIST
NUMBER	ADDRESS	BUCCHAN, KERWIN I.L.P.	FRANCIS, KATHY ANN U.N.C.	LAMBKIN, FRANZ P.N.M.	NUMBER AT EACH POLLING STATION	NUMBER AT EACH POLLING STATION	NUMBER OF NAMES ON LIST BY POLLING DIVISION
	TOTALS BROUGHT FORWARD	200	34	873	5	1,112	3,887
1145-01	MALICK SECONDARY SCHOOL COCONUT DRIVE, MORVANT.	27	2	70	1	100	744
1145-02	MALICK SECONDARY SCHOOL COCONUT DRIVE, MORVANT.	24	2	97	0	123	
1171	LOWER MORVANT GOV'T PRIMARY SCHOOL LADY YOUNG AVENUE, MORVANT.	10	3	39	0	52	178
1175-01	MALICK SECONDARY SCHOOL COCONUT DRIVE, MORVANT.	35	10	114	0	159	932
1175-02	MALICK SECONDARY SCHOOL COCONUT DRIVE, MORVANT.	15	6	123	0	144	
1180	RUSSELL LATAPY SECONDARY SCHOOL CIPRIANI STREET, MORVANT.	26	2	127	1	156	458
	TOTALS CARRIED FORWARD	337	59	1,443	7	1,846	6,199

ELECTIONS TO THE COUNCIL OF THE SAN JUAN/LAVENTILLE CORPORATION, 2013 ELECTORAL DISTRICT OF MORVANT

POLLING DIVISION	POLLING STATION	VOTES	CAST FOR EACH CAN	DIDATE	REJECTED BALLOTS	VOTES CAST	ELECTORAL LIST
NUMBER	ADDRESS	BUCCHAN, KERWIN I.L.P.	FRANCIS, KATHY ANN U.N.C.	LAMBKIN, FRANZ P.N.M.	NUMBER AT EACH POLLING STATION	NUMBER AT EACH POLLING STATION	NUMBER OF NAMES ON LIST BY POLLING DIVISION
	TOTALS BROUGHT FORWARD	337	59	1,443	7	1,846	6,199
*1184	LOWER MORVANT GOV'T PRIMARY SCHOOL LADY YOUNG AVENUE, MORVANT.	42	5	180	3	230	488
1185	LOWER MORVANT GOV'T PRIMARY SCHOOL LADY YOUNG AVENUE, MORVANT.	53	18	152	3	226	731
1186	LOWER MORVANT GOV'T PRIMARY SCHOOL LADY YOUNG AVENUE, MORVANT.	26	7	146	1	180	525
1205-01	CHINAPOO GOV'T PRIMARY SCHOOL LP NO. 156 LAVENTILLE ROAD, CHINAPOO, MORVANT.	18	5	114	2	139	941
1205-02	CHINAPOO GOV'T PRIMARY SCHOOL LP NO. 156 LAVENTILLE ROAD, CHINAPOO, MORVANT.	18	5	118	1	142	
1315-01	LAVENTILLE COMMUNITY COMPLEX ANGOSTURA STREET, EASTERN MAIN ROAD, LAVENTILLE.	23	5	106	1	135	774
	TOTALS	517	104	2,259	18	2,898	9,658

^{* -} Polling Station where the ballots of Special Electors were intermixed (Rule 93, of the Election (Amendment) Rules, 1986).

ELECTIONS TO THE COUNCIL OF THE SAN JUAN/LAVENTILLE CORPORATION, 2013 ELECTORAL DISTRICT OF MORVANT

POLLING DIVISION	POLLING STATION	VOTES CAST FOR EACH CANDIDATE			REJECTED BALLOTS	VOTES CAST	ELECTORAL LIST
NUMBER	ADDRESS	BUCCHAN, KERWIN I.L.P.	FRANCIS, KATHY ANN U.N.C.	LAMBKIN, FRANZ P.N.M.	NUMBER AT EACH POLLING STATION	NUMBER AT EACH POLLING STATION	NUMBER OF NAMES ON LIST BY POLLING DIVISION
1315-02	TOTALS BROUGHT FORWARD LAVENTILLE COMMUNITY COMPLEX ANGOSTURA STREET, EASTERN MAIN ROAD, LAVENTILLE.	517 43	104 8	2,259 93	18 1	2,898 145	9,658
	TOTALS	560	112	2,352	19	3,043	9,658

I hereby certify that the foregoing is a Statement of the Poll showing the number of votes cast for each Candidate, and do on this 22nd day of October, 2013 declare FRANZ LAMBKIN elected.

GENET PILGRIM-SIMMONS
Returning Officer
Electoral District of MORVANT

POLLING DIVISION	POLLING STATION	VOTES	CAST FOR EACH CAN	DIDATE	REJECTED BALLOTS	VOTES CAST	ELECTORAL LIST
NUMBER	ADDRESS	ANTOINE, KWESI P.N.M.	JONES, CHRISTA I.L.P.	QUASHIE, NIGEL U.N.C.	NUMBER AT EACH POLLING STATION	NUMBER AT EACH POLLING STATION	NUMBER OF NAMES ON LIST BY POLLING DIVISION
1146	MALICK SECONDARY SCHOOL COCONUT DRIVE, MORVANT.	192	25	7	0	224	591
1147	MALICK SECONDARY SCHOOL COCONUT DRIVE, MORVANT.	201	32	1	0	234	673
1148	MALICK SECONDARY SCHOOL COCONUT DRIVE, MORVANT.	53	14	3	0	70	256
1149	MALICK SECONDARY SCHOOL COCONUT DRIVE, MORVANT.	139	21	7	0	167	497
1151	MALICK COMMUNITY CENTRE LP NO. 57 NINTH STREET, MALICK.	166	46	24	0	236	623
1152	MALICK COMMUNITY CENTRE LP NO. 57 NINTH STREET, MALICK.	146	51	41	0	238	640
1153	MALICK SECONDARY SCHOOL COCONUT DRIVE, MORVANT.	72	24	8	0	104	319
	TOTALS CARRIED FORWARD	969	213	91	o	1,273	3,599

ELECTIONS TO THE COUNCIL OF THE SAN JUAN/LAVENTILLE CORPORATION, 2013 ELECTORAL DISTRICT OF CALEDONIA/ UPPER MALICK

POLLING DIVISION	POLLING STATION	VOTES	CAST FOR EACH CAN	IDIDATE	REJECTED BALLOTS	VOTES CAST	ELECTORAL LIST
NUMBER	ADDRESS	ANTOINE, KWESI P.N.M.	JONES, CHRISTA I.L.P.	QUASHIE, NIGEL U.N.C.	NUMBER AT EACH POLLING STATION	NUMBER AT EACH POLLING STATION	NUMBER OF NAMES ON LIST BY POLLING DIVISION
	TOTALS BROUGHT FORWARD	969	213	91	0	1,273	3,599
1154	MALICK SECONDARY SCHOOL COCONUT DRIVE, MORVANT.	130	28	16	0	174	577
*1155-01	MALICK YOUTH FACILITY SEVENTH AVENUE NORTH, BARATARIA.	137	38	33	1	209	1,497
1155-02	MALICK YOUTH FACILITY SEVENTH AVENUE NORTH, BARATARIA.	76	22	55	3	156	
1155-03	MALICK YOUTH FACILITY SEVENTH AVENUE NORTH, BARATARIA.	71	21	39	3	134	
1156	MALICK YOUTH FACILITY SEVENTH AVENUE NORTH, BARATARIA.	90	67	68	0	225	724
1160-01	MORVANT NEW GOVERNMENT SCHOOL LP NO. 2 COSMOS STREET, MORVANT.	159	39	6	2	206	1,376
	TOTALS CARRIED FORWARD	1,632	428	308	9	2,377	7,773

^{* -} Polling Station where the ballots of Special Electors were intermixed (Rule 93, of the Election (Amendment) Rules, 1986).

ELECTIONS TO THE COUNCIL OF THE SAN JUAN/LAVENTILLE CORPORATION, 2013 ELECTORAL DISTRICT OF CALEDONIA/ UPPER MALICK

POLLING DIVISION	POLLING STATION	VOTES	VOTES CAST FOR EACH CANDIDATE				ELECTORAL LIST
NUMBER	ADDRESS	ANTOINE, KWESI P.N.M.	JONES, CHRISTA I.L.P.	QUASHIE, NIGEL U.N.C.	NUMBER AT EACH POLLING STATION	NUMBER AT EACH POLLING STATION	NUMBER OF NAMES ON LIST BY POLLING DIVISION
	TOTALS BROUGHT FORWARD	1,632	428	308	9	2,377	7,773
1160-02	MORVANT NEW GOVERNMENT SCHOOL LP NO. 2 COSMOS STREET, MORVANT.	133	31	11	1	176	
1165-01	MORVANT NEW GOVERNMENT SCHOOL LP NO. 2 COSMOS STREET, MORVANT.	147	50	4	0	201	1,166
1165-02	MORVANT NEW GOVERNMENT SCHOOL LP NO. 2 COSMOS STREET, MORVANT.	147	40	8	1	196	
1170	LOWER MORVANT GOV'T PRIMARY SCHOOL LADY YOUNG AVENUE, MORVANT.	112	16	8	0	136	482
1176	MALICK SECONDARY SCHOOL COCONUT DRIVE, MORVANT.	86	10	6	1	103	368
	TOTALS	2,257	575	345	12	3,189	9,789

I hereby certify that the foregoing is a Statement of the Poll showing the number of votes cast for each Candidate, and do on this 22nd day of October, 2013 declare KWESI ANTOINE elected.

GENET PILGRIM-SIMMONS
Returning Officer
Electoral District of CALEDONIA/UPPER MALICK

ELECTIONS TO THE COUNCIL OF THE SAN JUAN/LAVENTILLE CORPORATION, 2013 ELECTORAL DISTRICT OF ST. ANN'S/CASCADE/MON REPOS WEST

POLLING DIVISION	POLLING STATION	VOTES	CAST FOR EACH CAN	DIDATE	REJECTED BALLOTS	VOTES CAST	ELECTORAL LIST
NUMBER	ADDRESS	JONES, SHERWYN DEXTER P.N.M.	PREUDHOMME, KENRICK I.L.P.	ROBINSON, DENISE ANN U.N.C.	NUMBER AT EACH POLLING STATION	NUMBER AT EACH POLLING STATION	NUMBER OF NAMES ON LIST BY POLLING DIVISION
0885	BELMONT SECONDARY SCHOOL BELMONT CIRCULAR ROAD, BELMONT.	45	19	29	2	95	369
*0890	BELMONT SECONDARY SCHOOL BELMONT CIRCULAR ROAD, BELMONT.	73	20	8	0	101	158
0895	BELMONT SECONDARY SCHOOL BELMONT CIRCULAR ROAD, BELMONT.	68	34	14	0	116	445
0900-01	COMMUNITY WORKSHOP LP NO. 1 LA FANTASIE ROAD, ST. ANN'S.	136	47	6	0	189	1,264
0900-02	COMMUNITY WORKSHOP LP NO. 1 LA FANTASIE ROAD, ST. ANN'S.	117	58	13	2	190	
0905-01	ST. ANN'S R.C. SCHOOL 7A ST. ANN'S AVENUE, ST. ANNS.	127	33	25	0	185	1,123
0905-02	ST. ANN'S R.C. SCHOOL 7A ST. ANN'S AVENUE, ST. ANNS.	118	28	22	0	168	
	TOTALS CARRIED FORWARD	684	239	117	4	1,044	3,359

^{* -} Polling Station where the ballots of Special Electors were intermixed (Rule 93, of the Election (Amendment) Rules, 1986).

POLLING DIVISION	POLLING STATION	VOTES	CAST FOR EACH CAN	DIDATE	REJECTED BALLOTS	VOTES CAST	ELECTORAL LIST
NUMBER	ADDRESS	JONES, SHERWYN DEXTER P.N.M.	PREUDHOMME, KENRICK I.L.P.	ROBINSON, DENISE ANN U.N.C.	NUMBER AT EACH POLLING STATION	NUMBER AT EACH POLLING STATION	NUMBER OF NAMES ON LIST BY POLLING DIVISION
	TOTALS BROUGHT FORWARD	684	239	117	4	1,044	3,359
0910-01	SCHOOL FOR THE DEAF 19 CASCADE ROAD, CASCADE.	83	28	7	1	119	779
0910-02	SCHOOL FOR THE DEAF 19 CASCADE ROAD, CASCADE.	84	29	11	0	124	
0915-01	BISHOP ANSTEY JUNIOR SCHOOL MONTE CRISTO, ARIAPITA ROAD, ST. ANNS.	157	64	11	0	232	1,176
0915-02	BISHOP ANSTEY JUNIOR SCHOOL MONTE CRISTO, ARIAPITA ROAD, ST. ANNS.	124	53	21	0	198	
0955	CHINAPOO GOV'T PRIMARY SCHOOL LP NO. 156 LAVENTILLE ROAD, MORVANT.	100	33	3	0	136	470
0956	CHINAPOO GOV'T PRIMARY SCHOOL LP NO. 156 LAVENTILLE ROAD, MORVANT.	55	7	2	1	65	228
0957	CHINAPOO GOV'T PRIMARY SCHOOL LP NO. 156 LAVENTILLE ROAD, MORVANT.	131	49	2	3	185	631
	TOTALS CARRIED FORWARD	1,418	502	174	9	2,103	6,643

POLLING DIVISION	POLLING STATION	VOTES	CAST FOR EACH CAN	DIDATE	REJECTED BALLOTS	VOTES CAST	ELECTORAL LIST
NUMBER	ADDRESS	JONES, SHERWYN DEXTER P.N.M.	PREUDHOMME, KENRICK I.L.P.	ROBINSON, DENISE ANN U.N.C.	NUMBER AT EACH POLLING STATION	NUMBER AT EACH POLLING STATION	NUMBER OF NAMES ON LIST BY POLLING DIVISION
	TOTALS BROUGHT FORWARD	1,418	502	174	9	2,103	6,643
0958-01	CHINAPOO GOV'T PRIMARY SCHOOL LP NO. 156 LAVENTILLE ROAD, MORVANT.	106	23	4	0	133	983
0958-02	CHINAPOO GOV'T PRIMARY SCHOOL LP NO. 156 LAVENTILLE ROAD, MORVANT.	95	37	5	0	137	
0960	SCHOOL FOR THE DEAF 19 CASCADE ROAD, CASCADE.	137	57	31	4	229	705
0965-01	BELMONT SECONDARY SCHOOL BELMONT CIRCULAR ROAD, BELMONT.	122	24	15	1	162	1,090
0965-02	BELMONT SECONDARY SCHOOL BELMONT CIRCULAR ROAD, BELMONT.	95	27	5	0	127	
0970-01	ST. FRANCOIS GIRLS' COLLEGE ST. FRANCOIS VALLEY ROAD, BELMONT.	85	18	1	0	104	466
0970-02	CHINAPOO COMMUNITY CENTRE LP NO. 155 LAVENTILLE ROAD, CHINAPOO, MORVANT.	25	2	1	0	28	
	TOTALS	2,083	690	236	14	3,023	9,887

ELECTIONS TO THE COUNCIL OF THE SAN JUAN/LAVENTILLE CORPORATION, 2013 ELECTORAL DISTRICT OF ST. ANN'S/CASCADE/MON REPOS WEST

POLLING DIVISION	POLLING STATION	VOTES	REJECTED BALLOTS	VOTES CAST	ELECTORAL LIST		
NUMBER	ADDRESS	JONES, SHERWYN DEXTER P.N.M.	PREUDHOMME, KENRICK I.L.P.	ROBINSON, DENISE ANN U.N.C.	NUMBER AT EACH POLLING STATION	NUMBER AT EACH POLLING STATION	NUMBER OF NAMES ON LIST BY POLLING DIVISION
1200-01 1200-02	TOTALS BROUGHT FORWARD CHINAPOO COMMUNITY CENTRE ANNEX LP NO. 155 LAVENTILLE ROAD, CHINAPOO VILLAGE, MORVANT. CHINAPOO COMMUNITY CENTRE ANNEX LP NO. 155 LAVENTILLE ROAD, CHINAPOO VILLAGE, MORVANT.	2,083 106 92	690 27 28	236 6 13	14 0	3,023 139 133	9,887 1,005
	TOTALS	2,281	745	255	14	3,295	10,892

I hereby certify that the foregoing is a Statement of the Poll showing the number of votes cast for each Candidate, and do on this 22nd day of October, 2013 declare SHERWYN DEXTER JONES elected.

COLIN THOMPSON
Returning Officer
Electoral District of ST. ANN'S/CASCADE/MON REPOS WEST

ELECTIONS TO THE COUNCIL OF THE SAN JUAN/LAVENTILLE CORPORATION, 2013 ELECTORAL DISTRICT OF ST. BARB'S/CHINAPOO

POLLING DIVISION	POLLING STATION	VOTES CA	VOTES CAST FOR EACH CANDIDATE			VOTES CAST	ELECTORAL LIST
NUMBER	ADDRESS	ALEXANDER, JASON CHRISTOPHER P.N.M.	MAPP, RUSENA U.N.C.	RODRIGUEZ, HUGH I.L.P.	NUMBER AT EACH POLLING STATION	NUMBER AT EACH POLLING STATION	NUMBER OF NAMES ON LIST BY POLLING DIVISION
*0975-01	ST. FRANCOIS GIRLS' COLLEGE ST. FRANCOIS VALLEY ROAD, BELMONT.	158	15	19	1	193	773
0975-02	ST. FRANCOIS GIRLS' COLLEGE ST. FRANCOIS VALLEY ROAD, BELMONT.	71	9	19	0	99	
0980-01	ST. BARB'S CENTRAL COMMUNITY CENTRE ST. BARB'S ROAD, ST. BARB'S.	104	2	6	1	113	819
0980-02	ST. BARB'S CENTRAL COMMUNITY CENTRE ST. BARB'S ROAD, ST. BARB'S.	87	7	14	2	110	
0985-01	ST. FRANCOIS GIRLS' COLLEGE ST. FRANCOIS VALLEY ROAD, BELMONT.	134	12	21	0	167	1,201
0985-02	ST. FRANCOIS GIRLS' COLLEGE ST. FRANCOIS VALLEY ROAD, BELMONT.	98	3	20	0	121	
0990-01	ST. BARB'S GOVERNMENT PRIMARY SCHOOL MENTOR ALLEY, LAVENTILLE.	119	9	17	1	146	1,700
	TOTALS CARRIED FORWARD	771	57	116	5	949	4,493

^{* -} Polling Station where the ballots of Special Electors were intermixed (Rule 93, of the Election (Amendment) Rules, 1986).

ELECTIONS TO THE COUNCIL OF THE SAN JUAN/LAVENTILLE CORPORATION, 2013 ELECTORAL DISTRICT OF ST. BARB'S/CHINAPOO

POLLING DIVISION	POLLING STATION	VOTES CA	ST FOR EACH CANE	DIDATE	REJECTED BALLOTS	VOTES CAST	ELECTORAL LIST
NUMBER	ADDRESS	ALEXANDER, JASON CHRISTOPHER P.N.M.	MAPP, RUSENA U.N.C.	RODRIGUEZ, HUGH I.L.P.	NUMBER AT EACH POLLING STATION	NUMBER AT EACH POLLING STATION	NUMBER OF NAMES ON LIST BY POLLING DIVISION
	TOTALS BROUGHT FORWARD	771	57	116	5	949	4,493
0990-02	ST. BARB'S GOVERNMENT PRIMARY SCHOOL MENTOR ALLEY, LAVENTILLE.	99	5	14	0	118	
0990-03	ST. BARB'S GOVERNMENT PRIMARY SCHOOL MENTOR ALLEY, LAVENTILLE.	101	10	14	0	125	
1201-01	CHINAPOO COMMUNITY CENTRE LP NO. 155 LAVENTILLE ROAD, CHINAPOO, MORVANT.	126	6	21	0	153	1,062
1201-02	CHINAPOO COMMUNITY CENTRE LP NO. 155 LAVENTILLE ROAD, CHINAPOO, MORVANT.	115	5	15	1	136	
1240-01	TROUMACAQUE COMMUNITY CENTRE TROUMACAQUE EXTENSION ROAD, MORVANT.	141	5	20	1	167	1,157
1240-02	TROUMACAQUE COMMUNITY CENTRE TROUMACAQUE EXTENSION ROAD, MORVANT.	113	4	25	0	142	
1241-01	MORVANT/LAVENTILLE SECONDARY SCH. PELICAN EXTENSION ROAD, MORVANT.	130	1	14	3	148	1,027
	TOTALS CARRIED FORWARD	1,596	93	239	10	1,938	7,739

ELECTIONS TO THE COUNCIL OF THE SAN JUAN/LAVENTILLE CORPORATION, 2013 ELECTORAL DISTRICT OF ST. BARB'S/CHINAPOO

POLLING DIVISION	POLLING STATION	VOTES CA	VOTES CAST FOR EACH CANDIDATE				ELECTORAL LIST
NUMBER	ADDRESS	ALEXANDER, JASON CHRISTOPHER P.N.M.	MAPP, RUSENA U.N.C.	RODRIGUEZ, HUGH I.L.P.	NUMBER AT EACH POLLING STATION	NUMBER AT EACH POLLING STATION	NUMBER OF NAMES ON LIST BY POLLING DIVISION
	TOTALS BROUGHT FORWARD	1,596	93	239	10	1,938	7,739
1241-02	MORVANT/LAVENTILLE SECONDARY SCH. PELICAN EXTENSION ROAD, MORVANT.	103	1	22	0	126	
1245-01	ST. BARB'S GOVERNMENT PRIMARY SCHOOL MENTOR ALLEY, LAVENTILLE.	81	9	16	0	106	1,053
1245-02	ST. BARB'S GOVERNMENT PRIMARY SCHOOL MENTOR ALLEY, LAVENTILLE.	70	3	9	0	82	
1250-01	ST. BARB'S GOVERNMENT PRIMARY SCHOOL MENTOR ALLEY, LAVENTILLE.	156	2	16	3	177	1,369
1250-02	ST. BARB'S GOVERNMENT PRIMARY SCHOOL MENTOR ALLEY, LAVENTILLE.	133	4	17	0	154	
	TOTALS	2,139	112	319	13	2,583	10,161

I hereby certify that the foregoing is a Statement of the Poll showing the number of votes cast for each Candidate, and do on this 22nd day of October, 2013 declare JASON CHRISTOPHER ALEXANDER elected.

COLIN THOMPSON
Returning Officer
Electoral District of ST. BARB'S/CHINAPOO

ELECTIONS TO THE COUNCIL OF THE SAN JUAN/LAVENTILLE CORPORATION, 2013 ELECTORAL DISTRICT OF BEETHAM/PICTON

POLLING DIVISION	POLLING STATION	VOTE	S CAST FOR EACH CAND	DIDATE	REJECTED BALLOTS	VOTES CAST	ELECTORAL LIST
NUMBER	ADDRESS	AUDAIN, AKIL P.N.M.	FRANCIS, ANDERSON WILFRED B. I.L.P.	JONES, ELVON U.N.C.	NUMBER AT EACH POLLING STATION	NUMBER AT EACH POLLING STATION	NUMBER OF NAMES ON LIST BY POLLING DIVISION
1255-01	OUR LADY OF LAVENTILLE R.C. SCHOOL PICTON ROAD, LAVENTILLE.	103	24	3	0	130	1,570
1255-02	OUR LADY OF LAVENTILLE R.C. SCHOOL PICTON ROAD, LAVENTILLE.	122	28	3	0	153	
1255-03	OUR LADY OF LAVENTILLE R.C. SCHOOL PICTON ROAD, LAVENTILLE.	95	23	1	0	119	
1260-01	SUCCESS/LAVENTILLE SECONDARYSCHOOL EASTERN MAIN ROAD, LAVENTILLE.	73	19	15	0	107	735
1260-02	SUCCESS/LAVENTILLE SECONDARYSCHOOL EASTERN MAIN ROAD, LAVENTILLE.	64	19	7	0	90	
1265-01	SUCCESS/LAVENTILLE SECONDARYSCHOOL EASTERN MAIN ROAD, LAVENTILLE.	130	37	21	2	190	1,409
*1265-02	SUCCESS/LAVENTILLE SECONDARYSCHOOL EASTERN MAIN ROAD, LAVENTILLE.	174	46	25	0	245	
	TOTALS CARRIED FORWARD	761	196	75	2	1,034	3,714

^{* -} Polling Station where the ballots of Special Electors were intermixed (Rule 93, of the Election (Amendment) Rules, 1986).

ELECTIONS TO THE COUNCIL OF THE SAN JUAN/LAVENTILLE CORPORATION, 2013 ELECTORAL DISTRICT OF BEETHAM/PICTON

POLLING DIVISION	POLLING STATION	VOTES	S CAST FOR EACH CAND	IDATE	REJECTED BALLOTS	VOTES CAST	ELECTORAL LIST
NUMBER	ADDRESS	AUDAIN, AKIL P.N.M.	FRANCIS, ANDERSON WILFRED B. I.L.P.	JONES, ELVON U.N.C.	NUMBER AT EACH POLLING STATION	NUMBER AT EACH POLLING STATION	NUMBER OF NAMES ON LIST BY POLLING DIVISION
	TOTALS BROUGHT FORWARD	761	196	75	2	1,034	3,714
1270-01	ST. PHILLIPS GOV'T PRIMARY SCHOOL PLAISANCE ROAD, PORT OF SPAIN.	124	32	3	0	159	1,787
1270-02	ST. PHILLIPS GOV'T PRIMARY SCHOOL PLAISANCE ROAD, PORT OF SPAIN.	98	35	3	0	136	
1270-03	ST. PHILLIPS GOV'T PRIMARY SCHOOL PLAISANCE ROAD, PORT OF SPAIN.	106	44	5	2	157	
1275-01	OUR LADY OF LAVENTILLE R.C. SCHOOL PICTON ROAD, LAVENTILLE.	128	29	1	1	159	1,198
1275-02	OUR LADY OF LAVENTILLE R.C. SCHOOL PICTON ROAD, LAVENTILLE.	92	21	1	0	114	
1280-01	ST. PAUL STREET MULTI-PURPOSE COMPLEX ST. PAUL STREET, PORT OF SPAIN.	99	32	0	0	131	1,288
1280-02	ST. PAUL STREET MULTI-PURPOSE COMPLEX ST. PAUL STREET, PORT OF SPAIN.	80	19	6	0	105	
	TOTALS CARRIED FORWARD	1,488	408	94	5	1,995	7,987

ELECTIONS TO THE COUNCIL OF THE SAN JUAN/LAVENTILLE CORPORATION, 2013 ELECTORAL DISTRICT OF BEETHAM/PICTON

POLLING DIVISION	POLLING STATION	VOTES	S CAST FOR EACH CAND	REJECTED BALLOTS	VOTES CAST	ELECTORAL LIST	
NUMBER	ADDRESS	AUDAIN, FRANCIS, JONES, AKIL ANDERSON WILFRED B. ELVON P.N.M. I.L.P. U.N.C.		NUMBER AT EACH POLLING STATION	NUMBER AT EACH POLLING STATION	NUMBER OF NAMES ON LIST BY POLLING DIVISION	
	TOTALS BROUGHT FORWARD	1,488	408	94	5	1,995	7,987
1285-01	SPREE SIMON LIFE CENTRE COR. PICTON AND EASTERN MAIN ROADS, PORT OF SPAIN.	62	36	0	0	98	775
1285-02	SPREE SIMON LIFE CENTRE COR. PICTON AND EASTERN MAIN ROADS, PORT OF SPAIN.	74	26	. 1	3	104	
1290-01	EXCEL COMPOSITE SCHOOL MAIN STREET, BEETHAM.	141	33	7	0	181	1,786
1290-02	EXCEL COMPOSITE SCHOOL MAIN STREET, BEETHAM.	172	25	9	0	206	
1290-03	EXCEL COMPOSITE SCHOOL MAIN STREET, BEETHAM.	107	39	11	1	158	
	TOTALS	2,044	567	122	9	2,742	10,548

I hereby certify that the foregoing is a Statement of the Poll showing the number of votes cast for each Candidate, and do on this 22nd day of October, 2013 declare AKIL AUDAIN elected.

CARL WARNER
Returning Officer
Electoral District of BEETHAM/PICTON

ELECTIONS TO THE COUNCIL OF THE SAN JUAN/LAVENTILLE CORPORATION, 2013 ELECTORAL DISTRICT OF SUCCESS/TROU MACAQUE

POLLING DIVISION	POLLING STATION	VOTES CAST FOR EACH CANDIDATE			REJECTED BALLOTS	VOTES CAST	ELECTORAL LIST
NUMBER	ADDRESS	GRIFFITH-GORDON, ADANNA S. P.N.M.	HOLDIP, TRENT I.L.P.	SCOTT, GEORGIA U.N.C.	NUMBER AT EACH POLLING STATION	NUMBER AT EACH POLLING STATION	NUMBER OF NAMES ON LIST BY POLLING DIVISION
1190	LAVENTILLE COMMUNITY COMPLEX ANGOSTURA STREET, EASTERN MAIN ROAD, LAVENTILLE.	135	26	6	0	167	592
1195-01	ST. DOMINIC'S R.C. SCHOOL 1 TAPANA STREET, MORVANT.	83	14	3	1	101	769
1195-02	ST. DOMINIC'S R.C. SCHOOL 1 TAPANA STREET, MORVANT.	120	13	2	0	135	
1196	LOWER MORVANT GOV'T PRIMARY SCHOOL LADY YOUNG AVENUE, MORVANT.	186	44	2	0	232	705
1206-01	MORVANT/LAVENTILLE SECONDARY SCH. PELICAN EXTENSION ROAD, MORVANT.	143	31	3	0	177	967
1206-02	MORVANT/LAVENTILLE SECONDARY SCH. PELICAN EXTENSION ROAD, MORVANT.	82	18	3	0	103	
	TOTALS CARRIED FORWARD	749	146	19	1	915	3,033

ELECTIONS TO THE COUNCIL OF THE SAN JUAN/LAVENTILLE CORPORATION, 2013 ELECTORAL DISTRICT OF SUCCESS/TROU MACAQUE

POLLING DIVISION	POLLING STATION	VOTES C	SAST FOR EACH CAN	IDIDATE	REJECTED BALLOTS	VOTES CAST	ELECTORAL LIST
NUMBER	ADDRESS	GRIFFITH-GORDON, ADANNA S. P.N.M.	HOLDIP, TRENT I.L.P.	SCOTT, GEORGIA U.N.C.	NUMBER AT EACH POLLING STATION	NUMBER AT EACH POLLING STATION	NUMBER OF NAMES ON LIST BY POLLING DIVISION
	TOTALS BROUGHT FORWARD	749 146 19		1	915	3,033	
1210	LAVENTILLE GIRLS' GOV'T PRIMARY SCH. TOUSSAINT TRACE, LAVENTILLE.	102	11	0	1	114	406
1215	LAVENTILLE GIRLS' GOV'T PRIMARY SCH. TOUSSAINT TRACE, LAVENTILLE.	135	30	5	1	171	504
1220-01	LAVENTILLE BOYS' GOV'T PRIMARY SCH. TOUSSAINT TRACE, LAVENTILLE.	123	20	5	0	148	1,614
1220-02	LAVENTILLE BOYS' GOV'T PRIMARY SCH. TOUSSAINT TRACE, LAVENTILLE.	128	38	4	0	170	
1220-03	LAVENTILLE BOYS' GOV'T PRIMARY SCH. TOUSSAINT TRACE, LAVENTILLE.	115	23	3	2	143	
1225	SUCCESS CENTRAL COMMUNITY CENTRE MARCELLA STREET, LAVENTILLE.	93	93 16 4		0	113	323
	TOTALS CARRIED FORWARD	1,445	284	40	5	1,774	5,880

ELECTIONS TO THE COUNCIL OF THE SAN JUAN/LAVENTILLE CORPORATION, 2013 ELECTORAL DISTRICT OF SUCCESS/TROU MACAQUE

POLLING DIVISION	POLLING STATION	VOTES C	CAST FOR EACH CAN	IDIDATE	REJECTED BALLOTS	VOTES CAST	ELECTORAL LIST
NUMBER	ADDRESS	GRIFFITH-GORDON, ADANNA S. P.N.M.	HOLDIP, TRENT I.L.P.	SCOTT, GEORGIA U.N.C.	NUMBER AT EACH POLLING STATION	NUMBER AT EACH POLLING STATION	NUMBER OF NAMES ON LIST BY POLLING DIVISION
	TOTALS BROUGHT FORWARD	1,445	284	40	5	1,774	5,880
1230	SUCCESS CENTRAL COMMUNITY CENTRE MARCELLA STREET, LAVENTILLE.	125	13	9	0	147	399
1235-01	LAVENTILLE GIRLS' GOV'T PRIMARY SCH. TOUSSAINT TRACE, LAVENTILLE.	136	23	4	1	164	1,285
1235-02	LAVENTILLE GIRLS' GOV'T PRIMARY SCH. TOUSSAINT TRACE, LAVENTILLE.	128	17	6	0	151	
1294-01	LAVENTILLE COMMUNITY COMPLEX ANGOSTURA STREET, EASTERN MAIN ROAD, LAVENTILLE.	135	24	3	0	162	1,327
1294-02	LAVENTILLE COMMUNITY COMPLEX ANGOSTURA STREET, EASTERN MAIN ROAD, LAVENTILLE.	130	15	9	1	155	
*1295	SUCCESS/LAVENTILLE SECONDARY SCH. EASTERN MAIN ROAD, LAVENTILLE.	112	8	0	0	120	203
	TOTALS	2,211	384	71	7	2,673	9,094

^{* -} Polling Station where the ballots of Special Electors were intermixed (Rule 93, of the Election (Amendment) Rules, 1986).

ELECTIONS TO THE COUNCIL OF THE SAN JUAN/LAVENTILLE CORPORATION, 2013 ELECTORAL DISTRICT OF SUCCESS/TROU MACAQUE

POLLING DIVISION	POLLING STATION	VOTES C	CAST FOR EACH CAN	NDIDATE	REJECTED BALLOTS	VOTES CAST	ELECTORAL LIST
NUMBER	ADDRESS	GRIFFITH-GORDON, ADANNA S. P.N.M.	HOLDIP, TRENT I.L.P.	SCOTT, GEORGIA U.N.C.	NUMBER AT EACH POLLING STATION	NUMBER AT EACH POLLING STATION	NUMBER OF NAMES ON LIST BY POLLING DIVISION
1300 1305 1310	TOTALS BROUGHT FORWARD SUCCESS/LAVENTILLE SECONDARY SCH. EASTERN MAIN ROAD, LAVENTILLE. LAVENTILLE GIRLS' GOV'T PRIMARY SCH. TOUSSAINT TRACE, LAVENTILLE. SUCCESS R.C. PRIMARY SCHOOL 4 CHURCH STREET,	2,211 56 100 92	384 8 22 17	71 1 3	7 0 0	2,673 65 125	9,094 221 336 322
	EASTERN MAIN ROAD, LAVENTILLE. TOTALS	2,459	431	80	7	2,977	9,973

I hereby certify that the foregoing is a Statement of the Poll showing the number of votes cast for each Candidate, and do on this 22nd day of October, 2013 declare ADANNA S. GRIFFITH-GORDON elected.

CARL WARNER
Returning Officer
Electoral District of SUCCESS/TROU MACAQUE

POLLING DIVISION	POLLING STATION	VOTES	CAST FOR EACH CAN	DIDATE	REJECTED BALLOTS	VOTES CAST	ELECTORAL LIST
NUMBER	ADDRESS	DIAL, GOBIN P.N.M.	HARRYPERSAD, RAVI I.L.P.	JAGESSAR, SHELDON HEMRAJ U.N.C.	NUMBER AT EACH POLLING STATION	NUMBER AT EACH POLLING STATION	NUMBER OF NAMES ON LIST BY POLLING DIVISION
1410	EL SOCORRO CENTRAL GOV'T PRIMARY SCH. HEALTH OFFICE AVENUE, EL SOCORRO, SAN JUAN.	58	62	147	0	267	675
1411	EL SOCORRO CENTRAL GOV'T PRIMARY SCH. HEALTH OFFICE AVENUE, EL SOCORRO, SAN JUAN.	72	35	103	0	210	510
1415-01	EL SOCORRO SOUTH GOV'T PRIMARY SCH. EL SOCORRO EXTENSION II, EL SOCORRO, SAN JUAN.	41	51	158	7	257	1,933
1415-02	EL SOCORRO SOUTH GOV'T PRIMARY SCH. EL SOCORRO EXTENSION II, EL SOCORRO, SAN JUAN.	34	60	134	0	228	
1415-03	EL SOCORRO SOUTH GOV'T PRIMARY SCH. EL SOCORRO EXTENSION II, EL SOCORRO, SAN JUAN.	22	57	172	0	251	
1416	EL SOCORRO CENTRAL GOV'T PRIMARY SCH. HEALTH OFFICE AVENUE, EL SOCORRO, SAN JUAN.	35	45	117	0	197	466
	TOTALS CARRIED FORWARD	262	310	831	7	1,410	3,584

POLLING DIVISION	POLLING STATION	VOTES	CAST FOR EACH CAN	IDIDATE	REJECTED BALLOTS	VOTES CAST	ELECTORAL LIST
NUMBER	ADDRESS	DIAL, GOBIN P.N.M.	HARRYPERSAD, RAVI I.L.P.	JAGESSAR, SHELDON HEMRAJ U.N.C.	NUMBER AT EACH POLLING STATION	NUMBER AT EACH POLLING STATION	NUMBER OF NAMES ON LIST BY POLLING DIVISION
	TOTALS BROUGHT FORWARD	262	310	831	7	1,410	3,584
1420	EL SOCORRO CENTRAL GOV'T PRIMARY SCH. HEALTH OFFICE AVENUE, EL SOCORRO, SAN JUAN.	99	48	123	0	270	650
1425	EL SOCORRO SOUTH GOV'T PRIMARY SCH. EL SOCORRO EXTENSION II, EL SOCORRO, SAN JUAN.	56	38	72	1	167	369
1430	ARANGUEZ T.I.A. PRIMARY SCHOOL 41 BOUNDARY ROAD, ARANGUEZ.	50	58	121	0	229	605
1431	ARANGUEZ NORTH SECONDARY SCHOOL BOUNDARY ROAD EXTENSION, ARANGUEZ.	54	37	121	0	212	582
1432	ARANGUEZ NORTH SECONDARY SCHOOL BOUNDARY ROAD EXTENSION, ARANGUEZ.	74	49	70	1	194	472
1435	EL SOCORRO NORTH GOV'T PRIMARYSCH. LOOTOO STREET, EL SOCORRO, SAN JUAN.	67	50	147	1	265	548
	TOTALS CARRIED FORWARD	662	590	1,485	10	2,747	6,810

POLLING DIVISION	POLLING STATION	VOTES	CAST FOR EACH CAN	DIDATE	REJECTED BALLOTS	VOTES CAST	ELECTORAL LIST
NUMBER	ADDRESS	DIAL, GOBIN P.N.M.	HARRYPERSAD, RAVI I.L.P.	JAGESSAR, SHELDON HEMRAJ U.N.C.	NUMBER AT EACH POLLING STATION	NUMBER AT EACH POLLING STATION	NUMBER OF NAMES ON LIST BY POLLING DIVISION
	TOTALS BROUGHT FORWARD	662	590	1,485	10	2,747	6,810
1465	ARANGUEZ NORTH SECONDARY SCHOOL BOUNDARY ROAD EXTENSION, ARANGUEZ.	20	66	166	0	252	649
1466	ARANGUEZ NORTH SECONDARY SCHOOL BOUNDARY ROAD EXTENSION, ARANGUEZ.	4	69	219	0	292	593
1467	ARANGUEZ NORTH SECONDARY SCHOOL BOUNDARY ROAD EXTENSION, ARANGUEZ.	21	42	286	4	353	651
1470-01	ARANGUEZ HINDU SCHOOL CHOOTOO STREET, ARANGUEZ.	12	65	155	2	234	987
1470-02	ARANGUEZ HINDU SCHOOL CHOOTOO STREET, ARANGUEZ.	12	43	214	2	271	
*1475	ARANGUEZ HINDU SCHOOL CHOOTOO STREET, ARANGUEZ.	53	61	165	5	284	424
	TOTALS	784	936	2,690	23	4,433	10,114

^{* -} Polling Station where the ballots of Special Electors were intermixed (Rule 93, of the Election (Amendment) Rules, 1986).

POLLING DIVISION	POLLING STATION	VOTES	REJECTED BALLOTS	VOTES CAST	ELECTORAL LIST		
NUMBER	ADDRESS	DIAL, GOBIN P.N.M.	NUMBER AT EACH POLLING STATION	NUMBER AT EACH POLLING STATION	NUMBER OF NAMES ON LIST BY POLLING DIVISION		
1500-01	TOTALS BROUGHT FORWARD BAMBOO GROVE PRESBYTERIAN SCHOOL	784 6	936 89	2,690 164	23	4,433 259	10,114 741
100001	BAMBOO SETTLEMENT NO. 1, URIAH BUTLER HIGHWAY.	Ţ	55	104	Ů	200	, , ,
1500-02	BAMBOO GROVE PRESBYTERIAN SCHOOL BAMBOO SETTLEMENT NO. 1, URIAH BUTLER HIGHWAY.	12	47	133	1	193	
2741	CHARLIEVILLE PRESBYTERIAN SCHOOL CARONI SAVANNAH ROAD, CHARLIEVILLE.	6	0	184	362		
	TOTALS	808	1,189	3,048	24	5,069	11,217

I hereby certify that the foregoing is a Statement of the Poll showing the number of votes cast for each Candidate, and do on this 22nd day of October, 2013 declare SHELDON HEMRAJ JAGESSAR elected.

JUNE ALI
Returning Officer
Electoral District of ARANGUEZ/WARNER VILLAGE

POLLING DIVISION	POLLING STATION	VOTES	CAST FOR EACH CAN	NDIDATE	REJECTED BALLOTS	VOTES CAST	ELECTORAL LIST
NUMBER	ADDRESS	BRUNO, PERNELL TROY P.N.M.	MAHABIR, VIJAY ANTHONY U.N.C.	MARK, LAWRENCE I.L.P.	NUMBER AT EACH POLLING STATION	NUMBER AT EACH POLLING STATION	NUMBER OF NAMES ON LIST BY POLLING DIVISION
1320	HARMONITES PAN THEATRE CHURCHILL ROOSEVELT HIGHWAY, BARATARIA.	143	37	46	1	227	596
1325	ST. DOMINIC SAVIO (BARATARIA BOYS' R.C. SCH.) 48 EIGHT AVENUE, BARATARIA.	133	61	37	0	231	512
1330	ST. DOMINIC SAVIO (BARATARIA BOYS' R.C. SCH.) 48 EIGHT AVENUE, BARATARIA.	148	31	21	1	201	498
1335	BARATARIA SOUTH SECONDARY SCHOOL THIRD AVENUE EXTENSION, BARATARIA.	223	66	51	0	340	708
1336-01	BARATARIA SOUTH SECONDARY SCHOOL THIRD AVENUE EXTENSION, BARATARIA.	63	65	36	0	164	943
1336-02	BARATARIA SOUTH SECONDARY SCHOOL THIRD AVENUE EXTENSION, BARATARIA.	55	168	33	1	257	
	TOTALS CARRIED FORWARD	765	428	224	3	1,420	3,257

POLLING DIVISION	POLLING STATION	VOTES	CAST FOR EACH CAN	NDIDATE	REJECTED BALLOTS	VOTES CAST	ELECTORAL LIST
NUMBER	ADDRESS	BRUNO, PERNELL TROY P.N.M.	MAHABIR, VIJAY ANTHONY U.N.C.	MARK, LAWRENCE I.L.P.	NUMBER AT EACH POLLING STATION	NUMBER AT EACH POLLING STATION	NUMBER OF NAMES ON LIST BY POLLING DIVISION
	TOTALS BROUGHT FORWARD	765	428	224	3	1,420	3,257
1337	BARATARIA SOUTH SECONDARY SCHOOL THIRD AVENUE EXTENSION, BARATARIA.	174	22	21	1	218	522
1340	ST. GEORGE'S COLLEGE 10TH STREET, BARATARIA.	60	115	48	0	223	563
1345	BARATARIA ANGLICAN PRIMARY SCHOOL CORNER 6TH AVE. AND 8TH STREET, BARATARIA.	99	41	26	0	166	407
1350	BARATARIA ANGLICAN PRIMARY SCHOOL CORNER 6TH AVE. AND 8TH STREET, BARATARIA.	78	37	20	0	135	356
*1355	BARATARIA ANGLICAN PRIMARY SCHOOL CORNER 6TH AVE. AND 8TH STREET, BARATARIA.	135	17	24	0	176	284
1360	BARATARIA ANGLICAN PRIMARY SCHOOL CORNER 6TH AVE. AND 8TH STREET, BARATARIA.	182	47	58	0	287	716
	TOTALS CARRIED FORWARD	1,493	707	421	4	2,625	6,105

^{* -} Polling Station where the ballots of Special Electors were intermixed (Rule 93, of the Election (Amendment) Rules, 1986).

POLLING DIVISION	POLLING STATION	VOTES	CAST FOR EACH CAI	NDIDATE	REJECTED BALLOTS	VOTES CAST	ELECTORAL LIST
NUMBER	ADDRESS	BRUNO, PERNELL TROY P.N.M.	MAHABIR, VIJAY ANTHONY U.N.C.	MARK, LAWRENCE I.L.P.	NUMBER AT EACH POLLING STATION	NUMBER AT EACH POLLING STATION	NUMBER OF NAMES ON LIST BY POLLING DIVISION
	TOTALS BROUGHT FORWARD	1,493	707	421	4	2,625	6,105
1365	ST. GEORGE'S COLLEGE 10TH STREET, BARATARIA.	145	44	28	0	217	552
1370	BARATARIA SOUTH SECONDARY SCHOOL THIRD AVENUE EXTENSION, BARATARIA.	108	49	45	1	203	508
1375	BARATARIA NORTH SECONDARY SCHOOL SIXTH AVENUE EXTENSION, BARATARIA.	68	34	23	0	125	403
1380	BARATARIA NORTH SECONDARY SCHOOL SIXTH AVENUE EXTENSION, BARATARIA.	53	28	24	0	105	315
1395	EL SOCORRO ISLAMIA T.I.A. SCHOOL BISSESSAR STREET, EL SOCORRO.	61	70	23	0	154	381
1405-01	DON MIGUEL S.D.M.S. HINDU SCHOOL COR. REDMAN LANE & DON MIGUEL ROAD, SAN JUAN.	77	116	75	0	268	2,022
	TOTALS	2,005	1,048	639	5	3,697	10,286

POLLING DIVISION	POLLING STATION	VOTES	CAST FOR EACH CAI	REJECTED BALLOTS	VOTES CAST	ELECTORAL LIST	
NUMBER	ADDRESS	BRUNO, PERNELL TROY P.N.M.	MAHABIR, VIJAY ANTHONY U.N.C.	NUMBER AT EACH POLLING STATION	NUMBER AT EACH POLLING STATION	NUMBER OF NAMES ON LIST BY POLLING DIVISION	
	TOTALS BROUGHT FORWARD	2,005	1,048	639	5	3,697	10,286
1405-02	DON MIGUEL S.D.M.S. HINDU SCHOOL COR. REDMAN LANE & DON MIGUEL ROAD, SAN JUAN.	59	169	64	1	293	
1405-03	DON MIGUEL S.D.M.S. HINDU SCHOOL COR. REDMAN LANE & DON MIGUEL ROAD, SAN JUAN.	66	189	68	1	324	
	TOTALS	2,130	1,406	771	7	4,314	10,286

I hereby certify that the foregoing is a Statement of the Poll showing the number of votes cast for each Candidate, and do on this 22nd day of October, 2013 declare PERNELL TROY BRUNO elected.

JUNE ALI Returning Officer Electoral District of BARATARIA

ELECTIONS TO THE COUNCIL OF THE SAN JUAN/LAVENTILLE CORPORATION, 2013 ELECTORAL DISTRICT OF PETIT BOURG / MT. LAMBERT/ CHAMPS FLEURS

POLLING DIVISION	POLLING STATION		VOTES CAST FOR	EACH CANDIDATE		REJECTED BALLOTS	VOTES CAST	ELECTORAL LIST
NUMBER	ADDRESS	AHING, JAMILA U.N.C.	CARMINO, BRITT P.N.M.	PEREZ, BRENT I.L.P.	TOMMY-DABREO, CASSANDRA M.S.J.	NUMBER AT EACH POLLING STATION	NUMBER AT EACH POLLING STATION	NUMBER OF NAMES ON LIST BY POLLING DIVISION
1030	MOUNT D'OR GOVERNMENT SCHOOL LP NO. 22 MOUNT D'OR ROAD, CHAMPS FLEURS.	40	151	52	6	0	249	656
1031-01	MOUNT D'OR GOVERNMENT SCHOOL LP NO. 22 MOUNT D'OR ROAD, CHAMPS FLEURS.	9	106	39	2	0	156	801
1031-02	MOUNT D'OR GOVERNMENT SCHOOL LP NO. 22 MOUNT D'OR ROAD, CHAMPS FLEURS.	9	86	35	3	0	133	
1032	MOUNT D'OR GOVERNMENT SCHOOL LP NO. 22 MOUNT D'OR ROAD, CHAMPS FLEURS.	16	139	28	3	0	186	417
1035	WEST INDIAN TOBACCO SPORTS CLUB INDUSTRY LANE, MOUNT D'OR ROAD, CHAMPS FLEURS.	10	110	20	1	0	141	459
*1036	WEST INDIAN TOBACCO SPORTS CLUB INDUSTRY LANE, MOUNT D'OR ROAD, CHAMPS FLEURS.	43	185	78	1	2	309	637
	TOTALS CARRIED FORWARD	127	777	252	16	2	1,174	2,970

^{* -} Polling Station where the ballots of Special Electors were intermixed (Rule 93, of the Election (Amendment) Rules, 1986).

ELECTIONS TO THE COUNCIL OF THE SAN JUAN/LAVENTILLE CORPORATION, 2013 ELECTORAL DISTRICT OF PETIT BOURG/MT. LAMBERT/CHAMPS FLEURS

POLLING DIVISION	POLLING STATION		VOTES CAST FOR	EACH CANDIDATE		REJECTED BALLOTS	VOTES CAST	ELECTORAL LIST
NUMBER	ADDRESS	AHING, JAMILA U.N.C.	CARMINO, BRITT P.N.M.	PEREZ, BRENT I.L.P.	TOMMY-DABREO, CASSANDRA M.S.J.	NUMBER AT EACH POLLING STATION	NUMBER AT EACH POLLING STATION	NUMBER OF NAMES ON LIST BY POLLING DIVISION
	TOTALS BROUGHT FORWARD	127	777	252	16	2	1,174	2,970
1037	MOUNT D'OR GOVERNMENT SCHOOL LP NO. 22 MOUNT D'OR ROAD, CHAMPS FLEURS.	6	110	23	0	0	139	445
1040-01	MT. HOPE SECONDARY SCHOOL MAINGOT STREET, MT. HOPE.	13	116	34	3	0	166	962
1040-02	MT. HOPE SECONDARY SCHOOL MAINGOT STREET, MT. HOPE.	30	87	20	9	0	146	
1041-01	MT. HOPE SECONDARY SCHOOL MAINGOT STREET, MT. HOPE.	15	190	42	2	1	250	1,006
1041-02	MT. HOPE SECONDARY SCHOOL MAINGOT STREET, MT. HOPE.	24	183	43	4	2	256	
1042	MT. HOPE SECONDARY SCHOOL MAINGOT STREET, MT. HOPE.	38	189	29	1	0	257	629
	TOTALS CARRIED FORWARD	253	1,652	443	35	5	2,388	6,012

ELECTIONS TO THE COUNCIL OF THE SAN JUAN/LAVENTILLE CORPORATION, 2013 ELECTORAL DISTRICT OF PETIT BOURG/MT. LAMBERT/CHAMPS FLEURS

POLLING DIVISION	POLLING STATION		VOTES CAST FOR	EACH CANDIDATE		REJECTED BALLOTS	VOTES CAST	ELECTORAL LIST
NUMBER	ADDRESS	AHING, JAMILA U.N.C.	CARMINO, BRITT P.N.M.	PEREZ, BRENT I.L.P.	TOMMY-DABREO, CASSANDRA M.S.J.	NUMBER AT EACH POLLING STATION	NUMBER AT EACH POLLING STATION	NUMBER OF NAMES ON LIST BY POLLING DIVISION
	TOTALS BROUGHT FORWARD	253	1,652	443	35	5	2,388	6,012
1045	SAN JUAN GIRLS' R.C. SCHOOL CEMETERY STREET, SAN JUAN.	7	221	44	1	1	274	695
1046	MT. HOPE SECONDARY SCHOOL MAINGOT STREET, MT. HOPE.	30	184	48	3	0	265	674
1047	SAN JUAN GIRLS' R.C. SCHOOL CEMETERY STREET, SAN JUAN.	17	124	22	1	0	164	521
1050	SAN JUAN BOYS' R.C. SCHOOL CEMETERY STREET, SAN JUAN.	5	118	6	2	1	132	327
1480	MT. LAMBERT R.C. SCHOOL 8TH STREET, MT. LAMBERT.	23	154	27	5	1	210	530
1485-01	MT. LAMBERT R.C. SCHOOL 8TH STREET, MT. LAMBERT.	24	96	37	3	0	160	751
	TOTALS	359	2,549	627	50	8	3,593	9,510

ELECTIONS TO THE COUNCIL OF THE SAN JUAN/LAVENTILLE CORPORATION, 2013 ELECTORAL DISTRICT OF PETIT BOURG/MT. LAMBERT/CHAMPS FLEURS

POLLING DIVISION	POLLING STATION		VOTES CAST FOR	EACH CANDIDATE		REJECTED BALLOTS	VOTES CAST	ELECTORAL LIST
NUMBER	ADDRESS	AHING, JAMILA U.N.C.	JAMILA BRITT BRENT CASSANDRA					NUMBER OF NAMES ON LIST BY POLLING DIVISION
	TOTALS BROUGHT FORWARD	359	2,549	627	50	8	3,593	9,510
1485-02	MT. LAMBERT R.C. SCHOOL 8TH STREET, MT. LAMBERT.	26	61	57	5	0	149	
1490	MT. LAMBERT R.C. SCHOOL 8TH STREET, MT. LAMBERT.	27	104	48	1	0	180	433
1495	MT. LAMBERT R.C. SCHOOL 8TH STREET, MT. LAMBERT.	42	150	69	5	1	267	602
	TOTALS	454	2,864	801	61	9	4,189	10,545

I hereby certify that the foregoing is a Statement of the Poll showing the number of votes cast for each Candidate, and do on this 22nd day of October, 2013 declare BRITT CARMINO elected.

ANCLE KELVIN JOSEPH
Returning Officer
Electoral District of PETIT BOURG/MT. LAMBERT/CHAMPS FLEURS

POLLING DIVISION	POLLING STATION	VOTES	CAST FOR EACH CAI	NDIDATE	REJECTED BALLOTS	VOTES CAST	ELECTORAL LIST
NUMBER	ADDRESS	JOHN, RAPHAEL ADOLPHUS P.N.M.	RAMSUNDAR, MERVIN RAVI I.L.P.	SAMAROO-DOOKHAN, PREMABHAKTI U.N.C.	NUMBER AT EACH POLLING STATION	NUMBER AT EACH POLLING STATION	NUMBER OF NAMES ON LIST BY POLLING DIVISION
1055	TRINIDAD HARMONY FRIENDLY SOCIETY HALL 5 BROOME STREET NORTH, PETIT BOURG, SAN JUAN.	191	45	29	1	266	640
1060-01	ST. JOHN THE BAPTIST R.C. CHURCH PARISH HALL, ST. JOSEPH STREET, SAN JUAN.	180	24	7	2	213	1,023
1060-02	ST. JOHN THE BAPTIST R.C. CHURCH PARISH HALL, ST. JOSEPH STREET, SAN JUAN.	172	23	13	1	209	
1065-01	SAN JUAN BOYS' R.C. SCHOOL CEMETERY STREET, SAN JUAN.	145	17	22	0	184	887
1065-02	SAN JUAN BOYS' R.C. SCHOOL CEMETERY STREET, SAN JUAN.	118	20	26	0	164	
1070	ST. JOHN THE BAPTIST R.C. CHURCH PARISH HALL, ST. JOSEPH STREET, SAN JUAN.	165	69	49	3	286	644
	TOTALS CARRIED FORWARD	971	198	146	7	1,322	3,194

ELECTIONS TO THE COUNCIL OF THE SAN JUAN/LAVENTILLE CORPORATION, 2013 ELECTORAL DISTRICT OF SAN JUAN EAST

POLLING DIVISION	POLLING STATION	VOTES	CAST FOR EACH CAI	NDIDATE	REJECTED BALLOTS	VOTES CAST	ELECTORAL LIST
NUMBER	ADDRESS	JOHN, RAPHAEL ADOLPHUS P.N.M.	RAMSUNDAR, MERVIN RAVI I.L.P.	SAMAROO-DOOKHAN, PREMABHAKTI U.N.C.	NUMBER AT EACH POLLING STATION	NUMBER AT EACH POLLING STATION	NUMBER OF NAMES ON LIST BY POLLING DIVISION
	TOTALS BROUGHT FORWARD	1,269	468	542	105	2,384	6,372
1400-02	CHANKA MARAJ EL SOCORRO S.D.M.S. SCHOOL MARAJ STREET, EL SOCORRO.	27	71	83	1	182	
1436-01	EL SOCORRO NORTH GOV'T PRIMARY SCHOOL LOOTOO STREET, EL SOCORRO, SAN JUAN.	69	65	63	3	200	995
1436-02	EL SOCORRO NORTH GOV'T PRIMARY SCHOOL LOOTOO STREET, EL SOCORRO, SAN JUAN.	47	68	122	1	238	
1440	EL SOCORRO ISLAMIA T.I.A. SCHOOL BISSESSAR STREET, EL SOCORRO.	26	86	151	1	264	555
1445	GHANDI MEMORIAL VEDIC SCHOOL LOT 24 ARANGUEZ MAIN ROAD, ARANGUEZ.	11	42	59	0	112	266
1450	GHANDI MEMORIAL VEDIC SCHOOL LOT 24 ARANGUEZ MAIN ROAD, ARANGUEZ.	76	78	157	3	314	636
	TOTALS	1,525	878	1,177	114	3,694	8,824

ELECTIONS TO THE COUNCIL OF THE SAN JUAN/LAVENTILLE CORPORATION, 2013 ELECTORAL DISTRICT OF SAN JUAN EAST

POLLING DIVISION	POLLING STATION	VOTES	CAST FOR EACH CAI	NDIDATE	REJECTED BALLOTS	VOTES CAST	ELECTORAL LIST
NUMBER	ADDRESS	JOHN, RAPHAEL ADOLPHUS P.N.M.	RAMSUNDAR, MERVIN RAVI I.L.P.	SAMAROO-DOOKHAN, PREMABHAKTI U.N.C.	NUMBER AT EACH POLLING STATION	NUMBER AT EACH POLLING STATION	NUMBER OF NAMES ON LIST BY POLLING DIVISION
	TOTALS BROUGHT FORWARD	1,525	878	1,177	114	3,694	8,824
1455	GHANDI MEMORIAL VEDIC SCHOOL LOT 24 ARANGUEZ MAIN ROAD, ARANGUEZ.	10	57	99	1	167	284
*1460	ARANGUEZ GOVERNMENT PRIMARY SCHOOL MARY STREET EAST, ARANGUEZ.	65	94	168	2	329	540
1461	ARANGUEZ GOVERNMENT PRIMARY SCHOOL MARY STREET EAST, ARANGUEZ.	21	105	172	2	300	547
	TOTALS	1,621	1,134	1,616	119	4,490	10,195

^{* -} Polling Station where the ballots of Special Electors were intermixed (Rule 93, of the Election (Amendment) Rules, 1986).

I hereby certify that the foregoing is a Statement of the Poll showing the number of votes cast for each Candidate, and do on this 22nd day of October, 2013 declare RAPHAEL ADOLPHUS JOHN elected.

ANCLE KELVIN JOSEPH
Returning Officer
Electoral District of SAN JUAN EAST

ELECTIONS TO THE COUNCIL OF THE SAN JUAN/LAVENTILLE CORPORATION, 2013 ELECTORAL DISTRICT OF SAN JUAN WEST

POLLING DIVISION	POLLING STATION	VOTES (CAST FOR EACH CAN	NDIDATE	REJECTED BALLOTS	VOTES CAST	ELECTORAL LIST
NUMBER	ADDRESS	GIBBS, DEBRA U.N.C.	JOHNSON, JODI P.N.M.	THOMAS, LINSING I.L.P.	NUMBER AT EACH POLLING STATION	NUMBER AT EACH POLLING STATION	NUMBER OF NAMES ON LIST BY POLLING DIVISION
	TOTALS BROUGHT FORWARD	244	725	259	3	1,231	3,181
*1110	SAN JUAN GIRLS' GOV'T PRIMARY SCHOOL 60 SECOND STREET, SAN JUAN.	59	172	60	2	293	525
1120	SAN JUAN GIRLS' GOV'T PRIMARY SCHOOL 60 SECOND STREET, SAN JUAN.	41	135	52	1	229	589
1125	SAN JUAN PRESBYTERIAN SCHOOL CORNER SADDLE ROAD AND MISSION ROAD, SAN JUAN.	29	131	43	1	204	490
1130-01	FEBEAU GOVERNMENT PRIMARY SCHOOL LP NO. 23 SADDLE ROAD, CONCORD VILLAGE, SAN JUAN.	6	114	16	0	136	853
1130-02	FEBEAU GOVERNMENT PRIMARY SCHOOL LP NO. 23 SADDLE ROAD, CONCORD VILLAGE, SAN JUAN.	13	102	20	0	135	
1135-01	HIMALAYA SPORTS CLUB THIRD AVENUE, BARATARIA.	6	154	36	0	196	2,440
	TOTALS CARRIED FORWARD	398	1,533	486	7	2,424	8,078

^{* -} Polling Station where the ballots of Special Electors were intermixed (Rule 93, of the Election (Amendment) Rules, 1986).

ELECTIONS TO THE COUNCIL OF THE SAN JUAN/LAVENTILLE CORPORATION, 2013 ELECTORAL DISTRICT OF SAN JUAN WEST

POLLING DIVISION	POLLING STATION	VOTES (CAST FOR EACH CAN	NDIDATE	REJECTED BALLOTS	VOTES CAST	ELECTORAL LIST
NUMBER	ADDRESS	GIBBS, DEBRA U.N.C.	JOHNSON, JODI P.N.M.	THOMAS, LINSING I.L.P.	NUMBER AT EACH POLLING STATION	NUMBER AT EACH POLLING STATION	NUMBER OF NAMES ON LIST BY POLLING DIVISION
	TOTALS BROUGHT FORWARD	398	1,533	486	7	2,424	8,078
1135-02	HIMALAYA SPORTS CLUB THIRD AVENUE, BARATARIA.	8	162	33	0	203	
1135-03	HIMALAYA SPORTS CLUB THIRD AVENUE, BARATARIA.	15	107	39	0	161	
1135-04	HIMALAYA SPORTS CLUB THIRD AVENUE, BARATARIA.	14	137	33	0	184	
1140-01	SAN JUAN SOUTH SECONDARY SCHOOL MOREAU ROAD, SADDLE ROAD, SAN JUAN.	5	126	15	2	148	818
1140-02	SAN JUAN SOUTH SECONDARY SCHOOL MOREAU ROAD, SADDLE ROAD, SAN JUAN.	12	118	18	0	148	
1141	SAN JUAN SOUTH SECONDARY SCHOOL MOREAU ROAD, SADDLE ROAD, SAN JUAN.	3	145	29	1	178	559
	TOTALS	455	2,328	653	10	3,446	9,455

ELECTIONS TO THE COUNCIL OF THE SAN JUAN/LAVENTILLE CORPORATION, 2013 ELECTORAL DISTRICT OF SAN JUAN WEST

POLLING DIVISION	POLLING STATION	VOTES	CAST FOR EACH CAN	NDIDATE	REJECTED BALLOTS	VOTES CAST	ELECTORAL LIST
NUMBER	ADDRESS	GIBBS, DEBRA U.N.C.	NUMBER AT EACH POLLING STATION	NUMBER AT EACH POLLING STATION	NUMBER OF NAMES ON LIST BY POLLING DIVISION		
	TOTALS BROUGHT FORWARD	455	2,328	653	10	3,446	9,455
1142	SAN JUAN SOUTH SECONDARY SCHOOL MOREAU ROAD, SADDLE ROAD, SAN JUAN.	2	78	12	0	92	256
1150	MALICK GIRLS' R.C. SCHOOL LP NO. 53, 6TH AVENUE NORTH, BARATARIA.	84	96	45	1	226	579
	TOTALS	541	2,502	710	11	3,764	10,290

I hereby certify that the foregoing is a Statement of the Poll showing the number of votes cast for each Candidate, and do on this 22nd day of October, 2013 declare JODI JOHNSON elected.

ANCLE KELVIN JOSEPH
Returning Officer
Electoral District of SAN JUAN WEST

ELECTIONS TO THE COUNCIL OF THE TUNAPUNA/ PIARCO CORPORATION, 2013 ELECTORAL DISTRICT OF MARACAS/SANTA MAGARITA

POLLING DIVISION	POLLING STATION	\	OTES CAST FOR	REJECTED BALLOTS	VOTES CAST	ELECTORAL LIST		
NUMBER	ADDRESS	CUMBERBATCH, SHARON M.S.J.	GONZALES, MARTIN SEAN P.N.M.	MATAMORO, MARIA I.L.P.	POLLARD, NILE C.O.P.	NUMBER AT EACH POLLING STATION	NUMBER AT EACH POLLING STATION	NUMBER OF NAMES ON LIST BY POLLING DIVISION
1535	RIVERSIDE HINDU SDMS SCHOOL NARINE TRACE, CUREPE.	4	33	59	79	2	177	391
*1536	RIVERSIDE HINDU SDMS SCHOOL NARINE TRACE, CUREPE.	7	89	54	65	0	215	297
1537-01	RIVERSIDE HINDU SDMS SCHOOL NARINE TRACE, CUREPE.	6-	62	70	72	0	210	832
1537-02	RIVERSIDE HINDU SDMS SCHOOL NARINE TRACE, CUREPE.	3	33	77	59	2	174	
1540-01	WEST INDIES SCHOOL OF THEOLOGY LP #73, MARACAS ROYAL ROAD, MARACAS.	6	187	64	29	0	286	1,982
1540-02	WEST INDIES SCHOOL OF THEOLOGY LP #73, MARACAS ROYAL ROAD, MARACAS.	11	202	54	45	1	313	
	TOTALS CARRIED FORWARD	37	606	378	349	5	1,375	3,502

^{* -} Polling Station where the ballots of Special Electors were intermixed (Rule 93, of the Election (Amendment) Rules, 1986).

ELECTIONS TO THE COUNCIL OF THE TUNAPUNA/PIARCO CORPORATION, 2013 ELECTORAL DISTRICT OF MARACAS/SANTA MAGARITA

POLLING DIVISION	POLLING STATION	١	OTES CAST FOR	EACH CANDIDATE		REJECTED BALLOTS	VOTES CAST	ELECTORAL LIST
NUMBER	ADDRESS	CUMBERBATCH, SHARON M.S.J.	GONZALES, MARTIN SEAN P.N.M.	MATAMORO, MARIA I.L.P.	POLLARD, NILE C.O.P.	NUMBER AT EACH POLLING STATION	NUMBER AT EACH POLLING STATION	NUMBER OF NAMES ON LIST BY POLLING DIVISION
	TOTALS BROUGHT FORWARD	37	606	378	349	5	1,375	3,502
1540-03	WEST INDIES SCHOOL OF THEOLOGY LP #73, MARACAS ROYAL ROAD, MARACAS.	7	188	54	41	0	290	
1615	BHADASE SAGAN MARAJ LAKSHMI GIRLS' HINDU COLLEGE, EASTERN MAIN ROAD, ST. AUGUSTINE.	4	88	77	84	1	254	618
1620-01	BHADASE SAGAN MARAJ LAKSHMI GIRLS' HINDU COLLEGE, EASTERN MAIN ROAD, ST. AUGUSTINE.	19	117	54	74	3	267	1,387
1620-02	BHADASE SAGAN MARAJ LAKSHMI GIRLS' HINDU COLLEGE, EASTERN MAIN ROAD, ST. AUGUSTINE.	8	135	77	104	1	325	
1880-01	MARACAS PRESBYTERIAN SCHOOL LP #52, ACONO ROAD, MARACAS, ST. JOSEPH.	6	161	44	21	0	232	1,668
1880-02	MARACAS PRESBYTERIAN SCHOOL LP #52, ACONO ROAD, MARACAS, ST. JOSEPH.	5	161	46	32	1	245	
	TOTALS CARRIED FORWARD	86	1,456	730	705	11	2,988	7,175

ELECTIONS TO THE COUNCIL OF THE TUNAPUNA/ PIARCO CORPORATION, 2013 ELECTORAL DISTRICT OF MARACAS/SANTA MAGARITA

POLLING DIVISION	POLLING STATION	,	VOTES CAST FOR	EACH CANDIDATE		REJECTED BALLOTS	VOTES CAST	ELECTORAL LIST
NUMBER	ADDRESS	CUMBERBATCH, SHARON M.S.J.	GONZALES, MARTIN SEAN P.N.M.	MATAMORO, MARIA I.L.P.	POLLARD, NILE C.O.P.	NUMBER AT EACH POLLING STATION	NUMBER AT EACH POLLING STATION	NUMBER OF NAMES ON LIST BY POLLING DIVISION
	TOTALS BROUGHT FORWARD	86	1,456	730	705	11	2,988	7,175
1880-03	MARACAS PRESBYTERIAN SCHOOL LP #52, ACONO ROAD, MARACAS, ST. JOSEPH.	3	88	60	44	0	195	
1885-01	MARACAS R.C. SCHOOL LP #128, MARACAS ROYAL ROAD, MARACAS, ST. JOSEPH.	6	189	58	13	0	266	1,739
1885-02	MARACAS RC SCHOOL LP #128, MARACAS ROYAL ROAD, MARACAS, ST. JOSEPH.	4	142	70	19	0	235	
1885-03	MARACAS RC SCHOOL LP #128, MARACAS ROYAL ROAD, MARACAS, ST. JOSEPH.	5	125	53	34	13	230	
1890-01	MARACAS VALLEY COMMUNITY CENTRE LP #157 MARACAS ROYAL ROAD, MARACAS, ST. JOSEPH.	1	218	54	2	0	275	1,087
1890-02	MARACAS VALLEY COMMUNITY CENTRE LP #157 MARACAS ROYAL ROAD, MARACAS, ST. JOSEPH.	2	160	70	9	0	241	
	TOTALS CARRIED FORWARD	107	2,378	1,095	826	24	4,430	10,001

ELECTIONS TO THE COUNCIL OF THE TUNAPUNA/ PIARCO CORPORATION, 2013 ELECTORAL DISTRICT OF MARACAS/SANTA MAGARITA

POLLING DIVISION	POLLING STATION	\	VOTES CAST FOR EACH CANDIDATE					ELECTORAL LIST
NUMBER	ADDRESS	CUMBERBATCH, SHARON M.S.J.	GONZALES, MARTIN SEAN P.N.M.	MATAMORO, MARIA I.L.P.	POLLARD, NILE C.O.P.	NUMBER AT EACH POLLING STATION	NUMBER AT EACH POLLING STATION	NUMBER OF NAMES ON LIST BY POLLING DIVISION
	TOTALS BROUGHT FORWARD	107	2,378	1,095	826	24	4,430	10,001
1895-01	MARACAS VALLEY COMMUNITY CENTRE LP #157 MARACAS ROYAL ROAD, MARACAS, ST. JOSEPH.	9	237	50	9	1	306	1,287
1895-02	MARACAS VALLEY COMMUNITY CENTRE LP #157 MARACAS ROYAL ROAD, MARACAS, ST. JOSEPH.	2	245	48	20	0	315	
	TOTALS	118	2,860	1,193	855	25	5,051	11,288

I hereby certify that the foregoing is a Statement of the Poll showing the number of votes cast for each Candidate, and do on this 22nd day of October, 2013 declare MARTIN SEAN GONZALES elected.

KATHLEEN WATTLEY
Returning Officer
Electoral District of MARACAS / SANTA MAGARITA

POLLING DIVISION	POLLING STATION	VOTES	CAST FOR EACH CAN	DIDATE	REJECTED BALLOTS	VOTES CAST	ELECTORAL LIST
NUMBER	ADDRESS	EDWARDS, CHARLENE I.L.P.			NUMBER AT EACH POLLING STATION	NUMBER AT EACH POLLING STATION	NUMBER OF NAMES ON LIST BY POLLING DIVISION
1610	BHADASE SAGAN MARAJ LAKSHMI GIRLS' HINDU COLLEGE, EASTERN MAIN ROAD, ST. AUGUSTINE.	37	96	53	0	186	464
1625-01	ST. BENDICT'S R.C. SCHOOL LP #34, ST. JOHN'S ROAD, ST. AUGUSTINE.	91	197	19	0	307	1,855
1625-02	ST. BENDICT'S R.C. SCHOOL LP #34, ST. JOHN'S ROAD, ST. AUGUSTINE.	70	146	34	1	251	
1625-03	ST. BENDICT'S R.C. SCHOOL LP #34, ST. JOHN'S ROAD, ST. AUGUSTINE.	66	160	25	0	251	
*1630	TUNAPUNA GIRLS' R.C. SCHOOL LP #388, EASTERN MAIN ROAD, TUNAPUNA.	35	166	23	3	227	282
1631	TUNAPUNA GIRLS' R.C. SCHOOL LP #388, EASTERN MAIN ROAD, TUNAPUNA.	53	88	58	3	202	477
	TOTALS CARRIED FORWARD	352	853	212	7	1,424	3,078

^{* -} Polling Station where the ballots of Special Electors were intermixed (Rule 93, of the Election (Amendment) Rules, 1986).

POLLING DIVISION	POLLING STATION	VOTES	CAST FOR EACH CAN	DIDATE	REJECTED BALLOTS	VOTES CAST	ELECTORAL LIST
NUMBER	ADDRESS	EDWARDS, CHARLENE I.L.P.	FORDE, ESMOND IRVING P.N.M.	ESMOND IRVING ALICIA		NUMBER AT EACH POLLING STATION	NUMBER OF NAMES ON LIST BY POLLING DIVISION
	TOTALS BOUGHT FORWARD	352	853	212	7	1,424	3,078
1632	TUNAPUNA GIRLS' R.C. SCHOOL LP #388, EASTERN MAIN ROAD, TUNAPUNA.	30	142	27	1	200	410
1633	TUNAPUNA GIRLS' R.C. SCHOOL LP #388, EASTERN MAIN ROAD, TUNAPUNA.	16	71	28	0	115	287
1634	TUNAPUNA GIRLS' R.C. SCHOOL LP #388, EASTERN MAIN ROAD, TUNAPUNA.	38	284	19	0	341	718
1635	TUNAPUNA PRESBYTERIAN SCHOOL COR. PAYNE AND COCHRANE STREETS, TUNAPUNA.	41	201	31	0	273	566
1636	TUNAPUNA GIRLS' R.C. SCHOOL LP #388, EASTERN MAIN ROAD, TUNAPUNA.	19	90	20	0	129	279
1640	TUNAPUNA PRESBYTERIAN SCHOOL COR. PAYNE AND COCHRANE STREETS, TUNAPUNA.	44	205	45	1	295	626
	TOTALS CARRIED FORWARD	540	1,846	382	9	2,777	5,964

POLLING DIVISION	POLLING STATION	VOTES	CAST FOR EACH CAN	REJECTED BALLOTS	VOTES CAST	ELECTORAL LIST	
NUMBER	ADDRESS	EDWARDS, CHARLENE I.L.P.	FORDE, SHARPE, ESMOND IRVING ALICIA P.N.M. C.O.P.		NUMBER AT EACH POLLING STATION	NUMBER AT EACH POLLING STATION	NUMBER OF NAMES ON LIST BY POLLING DIVISION
	TOTALS BROUGHT FORWARD	540	1,846	382	9	2,777	5,964
1645	TUNAPUNA PRESBYTERIAN SCHOOL COR. PAYNE AND COCHRANE STREETS, TUNAPUNA.	38	99	35	0	172	399
1670	TUNAPUNA GIRLS' R.C. SCHOOL LP #388, EASTERN MAIN ROAD, TUNAPUNA.	41	153	46	0	240	597
1675	TUNAPUNA A.C. PRIMARY SCHOOL MORTON STREET, TUNAPUNA.	27	125	30	2	184	369
1680	TUNAPUNA A.C. PRIMARY SCHOOL MORTON STREET, TUNAPUNA.	36	231	36	0	303	596
1685	TUNAPUNA A.C. PRIMARY SCHOOL MORTON STREET, TUNAPUNA.	47	175	41	0	263	532
1690	TUNAPUNA SECONDARY SCHOOL TAYLOR STREET, TUNAPUNA.	20	252	30	0	302	675
	TOTALS CARRIED FORWARD	749	2,881	600	11	4,241	9,132

POLLING DIVISION	POLLING STATION	VOTES	CAST FOR EACH CAN	DIDATE	REJECTED BALLOTS	VOTES CAST	ELECTORAL LIST
NUMBER	ADDRESS	EDWARDS, CHARLENE I.L.P.	FORDE, ESMOND IRVING P.N.M.	SHARPE, ALICIA C.O.P.	NUMBER AT EACH POLLING STATION	NUMBER AT EACH POLLING STATION	NUMBER OF NAMES ON LIST BY POLLING DIVISION
	TOTALS BROUGHT FORWARD	749	749 2,881 600		11	4,241	9,132
1695-01	HILLVIEW COLLEGE EL DORADO ROAD, TUNAPUNA.	21	146	26	0	193	788
1695-02	HILLVIEW COLLEGE EL DORADO ROAD, TUNAPUNA.	24	121	24	2	171	
1710-01	TUNAPUNA SECONDARY SCHOOL TAYLOR STREET, TUNAPUNA.	26	104	27	0	157	766
1710-02	TUNAPUNA SECONDARY SCHOOL TAYLOR STREET, TUNAPUNA.	18	96	33	9	156	
1715	TUNAPUNA SECONDARY SCHOOL TAYLOR STREET, TUNAPUNA.	24	168	33	0	225	501
	TOTALS	862	3,516	743	22	5,143	11,187

I hereby certify that the foregoing is a Statement of the Poll showing the number of votes cast for each Candidate, and do on this 22nd day of October, 2013 declare ESMOND IRVING FORDE elected.

KATHLEEN WATTLEY
Returning Officer
Electoral District of AUZONVILLE/TUNAPUNA

ELECTIONS TO THE COUNCIL OF THE TUNAPUNA/PIARCO CORPORATION, 2013 ELECTORAL DISTRICT OF CUREPE / PASEA

POLLING DIVISION	POLLING STATION	VOTES	CAST FOR EACH CA	NDIDATE	REJECTED BALLOTS	VOTES CAST	ELECTORAL LIST
NUMBER	ADDRESS	PETERS, NATALIE P.N.M.	SEERAM, ANITA C.O.P.	SOOKDEO, ROSANNA I.L.P.	NUMBER AT EACH POLLING STATION	NUMBER AT EACH POLLING STATION	NUMBER OF NAMES ON LIST BY POLLING DIVISION
1545	HOLY SAVIOR CUREPE A.C. PRIMARY SCHOOL BELLE SMYTHE STREET, CUREPE.	51	52	39	0	142	385
1550	HOLY SAVIOR CUREPE A.C. PRIMARY SCHOOL BELLE SMYTHE STREET, CUREPE.	86	11	41	0	138	372
1555	CUREPE FATIMA R.C. SCHOOL BUSHE STREET, CUREPE.	100	107	93	0	300	653
1560	CUREPE FATIMA R.C. SCHOOL BUSHE STREET, CUREPE.	71	102	63	2	238	531
1565-01	ST. AUGUSTINE GIRLS' HIGH SCHOOL EVANS STREET, CUREPE.	56	79	71	0	206	1,066
1565-02	ST. AUGUSTINE GIRLS' HIGH SCHOOL EVANS STREET, CUREPE.	39	115	84	0	238	
	TOTALS CARRIED FORWARD	403	466	391	2	1,262	3,007

ELECTIONS TO THE COUNCIL OF THE TUNAPUNA/PIARCO CORPORATION, 2013 ELECTORAL DISTRICT OF CUREPE / PASEA

POLLING DIVISION	POLLING STATION	VOTES	CAST FOR EACH CAI	REJECTED BALLOTS	VOTES CAST	ELECTORAL LIST	
NUMBER	ADDRESS	PETERS, NATALIE P.N.M.	SEERAM, ANITA C.O.P.	ANITA ROSANNA		NUMBER AT EACH POLLING STATION	NUMBER OF NAMES ON LIST BY POLLING DIVISION
	TOTALS BROUGHT FORWARD	403	466	391	2	1,262	3,007
1570-01	CUREPE PRESBYTERIAN SCHOOL LYNDON STREET, CUREPE.	57	62	73	0	192	821
1570-02	CUREPE PRESBYTERIAN SCHOOL LYNDON STREET, CUREPE.	33	76	84	0	193	
1575	CUREPE PRESBYTERIAN SCHOOL LYNDON STREET, CUREPE.	92	88	92	0	272	573
1576	ST. AUGUSTINE GIRLS' HIGH SCHOOL EVANS STREET, CUREPE.	96	98	72	3	269	576
1580-01	SPRING VILLAGE HINDU SDMS PRIMARY SCH. CHURCHILL ROOSEVELT HIGHWAY, CUREPE.	19	61	98	1	179	891
1580-02	SPRING VILLAGE HINDU SDMS PRIMARY SCH. CHURCHILL ROOSEVELT HIGHWAY, CUREPE.	9	89	93	0	191	
	TOTALS CARRIED FORWARD	709	940	903	6	2,558	5,868

ELECTIONS TO THE COUNCIL OF THE TUNAPUNA/PIARCO CORPORATION, 2013 ELECTORAL DISTRICT OF CUREPE / PASEA

POLLING DIVISION	POLLING STATION	VOTES	CAST FOR EACH CA	NDIDATE	REJECTED BALLOTS	VOTES CAST	ELECTORAL LIST
NUMBER	ADDRESS	PETERS, NATALIE P.N.M.	SEERAM, SOOKDEO, A ANITA ROSANNA P		NUMBER AT EACH POLLING STATION	NUMBER AT EACH POLLING STATION	NUMBER OF NAMES ON LIST BY POLLING DIVISION
	TOTALS BROUGHT FORWARD	709	709 940 903 6		6	2,558	5,868
1605	WORKS DEPARTMENT, U.W.I. ST. AUGUSTINE.	63	62	18	1	144	382
1650	BHADASE SAGAN MARAJ LAKSHMI GIRLS' HINDU COLLEGE, EASTERN MAIN ROAD, ST. AUGUSTINE.	119	46	56	0	221	573
1655	TUNAPUNA GOV'T PRIMARY SCHOOL PASEA MAIN ROAD, TUNAPUNA.	59	77	55	0	191	481
*1660-01	TUNAPUNA GOV'T PRIMARY SCHOOL PASEA MAIN ROAD, TUNAPUNA. CUREPE.	46	146	76	0	268	915
1660-02	TUNAPUNA GOV'T PRIMARY SCHOOL PASEA MAIN ROAD, TUNAPUNA.	6	129	54	0	189	
1665-01	TUNAPUNA GOV'T PRIMARY SCHOOL PASEA MAIN ROAD, TUNAPUNA.	22	86	47	0	155	824
	TOTALS CARRIED FORWARD	1,024	1,486	1,209	7	3,726	9,043

^{* -} Polling Station where the ballots of Special Electors were intermixed (Rule 93, of the Election (Amendment) Rules, 1986).

ELECTIONS TO THE COUNCIL OF THE TUNAPUNA/PIARCO CORPORATION, 2010 ELECTORAL DISTRICT OF CUREPE / PASEA

POLLING DIVISION	POLLING STATION	VOTES	CAST FOR EACH CA	NDIDATE	REJECTED BALLOTS	VOTES CAST	ELECTORAL LIST
NUMBER	ADDRESS	PETERS, NATALIE P.N.M.	SEERAM, ANITA C.O.P.	SOOKDEO, ROSANNA I.L.P.	NUMBER AT EACH POLLING STATION	NUMBER AT EACH POLLING STATION	NUMBER OF NAMES ON LIST BY POLLING DIVISION
	TOTALS BROUGHT FORWARD	1,024	1,486	1,209	7	3,726	9,043
1665-02	TUNAPUNA GOV'T PRIMARY SCHOOL PASEA MAIN ROAD, TUNAPUNA.	16	112	67	0	195	
1720	TUNAPUNA GOV'T PRIMARY SCHOOL PASEA MAIN ROAD, TUNAPUNA.	79	29	74	0	182	394
1725-01	TUNAPUNA BOYS' R.C. SCHOOL PICTON STREET, TUNAPUNA.	68	70	69	0	207	958
1725-02	TUNAPUNA BOYS' R.C. SCHOOL PICTON STREET, TUNAPUNA.	49 135 66		0	250		
	TOTALS	1,236	1,832	1,485	7	4,560	10,395

I hereby certify that the foregoing is a Statement of the Poll showing the number of votes cast for each Candidate, and do on this 22nd day of October, 2013 declare ANITA SEERAM elected.

MERLE LA COA Returning Officer Electoral District of CUREPE/PASEA

ELECTIONS TO THE COUNCIL OF THE TUNAPUNA/PIARCO CORPORATION, 2013 ELECTORAL DISTRICT OF CAURA/PARADISE/TACARIGUA

POLLING DIVISION	POLLING STATION	VC	OTES CAST FOR E	REJECTED BALLOTS	VOTES CAST	ELECTORAL LIST		
NUMBER	ADDRESS	BARATH, SOOKDEO PRAKASH C.O.P.	DHORAY, SUZY ROHINI I.L.P.	RAMPERSAD, LOUL IND.	THOMAS, AARON P.N.M.	NUMBER AT EACH POLLING STATION	NUMBER AT EACH POLLING STATION	NUMBER OF NAMES ON LIST BY POLLING DIVISION
	TOTALS BROUGHT FORWARD	434	285	27	771	0	1,517	3,066
*1750-01	EL DORADO EAST SECONDARY SCHOOL KARAMATH STREET, EL DORADO.	98	58	6	194	2	358	1,883
1750-02	EL DORADO EAST SECONDARY SCHOOL KARAMATH STREET, EL DORADO.	183	79	3	139	4	408	
1750-03	EL DORADO EAST SECONDARY SCHOOL KARAMATH STREET, EL DORADO.	59	40	0	67	0	166	
1755-01	EL DORADO EAST SECONDARY SCHOOL KARAMATH STREET, EL DORADO.	159	69	1	56	0	285	1,100
1755-02	EL DORADO EAST SECONDARY SCHOOL KARAMATH STREET, EL DORADO.	195	72	1	47	0	315	
1760-01	ST. MARY'S CHILDREN'S HOME ANGLICAN PRIMARY SCHOOL, 4, RICHARD STREET, TACARIGUA.	57	47	0	147	1	252	1,583
	TOTALS CARRIED FORWARD	1,185	650	38	1,421	7	3,301	7,632

^{* -} Polling Station where the ballots of Special Electors were intermixed (Rule 93, of the Election (Amendment) Rules, 1986).

POLLING DIVISION	POLLING STATION	VC	OTES CAST FOR E	REJECTED BALLOTS	VOTES CAST	ELECTORAL LIST		
NUMBER	ADDRESS	BARATH, SOOKDEO PRAKASH C.O.P.	DHORAY, SUZY ROHINI I.L.P.	RAMPERSAD, LOUL IND.	THOMAS, AARON P.N.M.	NUMBER AT EACH POLLING STATION	NUMBER AT EACH POLLING STATION	NUMBER OF NAMES ON LIST BY POLLING DIVISION
	TOTALS BROUGHT FORWARD	1,185	650	38	1,421	7	3,301	7,632
1760-02	ST. MARY'S CHILDREN'S HOME ANGLICAN PRIMARY SCHOOL, 4, RICHARD STREET, TACARIGUA.	86	54	3	147	0	290	
1760-03	ST. MARY'S CHILDREN'S HOME ANGLICAN PRIMARY SCHOOL, 4, RICHARD STREET, TACARIGUA.	109	41	4	98	1	253	
1765-01	ST. MARY'S CHILDREN'S HOME ANGLICAN PRIMARY SCHOOL, 4, RICHARD STREET, TACARIGUA.	92	70	1	64	0	227	1,041
1765-02	ST. MARY'S CHILDREN'S HOME ANGLICAN PRIMARY SCHOOL, 4, RICHARD STREET, TACARIGUA.	138	107	4	38	1	288	
1770-01	FIVE RIVERS ISLAMIA TIA PRIMARY SCHOOL SAMNAH STREET, FIVE RIVERS, AROUCA.	5	38	1	141	0	185	865
1770-02	FIVE RIVERS ISLAMIA TIA PRIMARY SCHOOL SAMNAH STREET, FIVE RIVERS, AROUCA.	20	37	0	118	1	176	
	TOTALS	1,635	997	51	2,027	10	4,720	9,538

ELECTIONS TO THE COUNCIL OF THE TUNAPUNA/PIARCO CORPORATION, 2013 ELECTORAL DISTRICT OF CAURA/PARADISE/TACARIGUA

POLLING DIVISION	POLLING STATION	VC	VOTES CAST FOR EACH CANDIDATE					ELECTORAL LIST
NUMBER	ADDRESS	BARATH, SOOKDEO PRAKASH C.O.P.	DHORAY, SUZY ROHINI I.L.P.	RAMPERSAD, LOUL IND.	THOMAS, AARON P.N.M.	NUMBER AT EACH POLLING STATION	NUMBER AT EACH POLLING STATION	NUMBER OF NAMES ON LIST BY POLLING DIVISION
	TOTALS BROUGHT FORWARD	1,635	997	51	2,027	10	4,720	9,538
1775-01	FIVE RIVERS ISLAMIA TIA PRIMARY SCHOOL SAMNAH STREET, FIVE RIVERS, AROUCA.	36	25	0	117	0	178	747
1775-02	FIVE RIVERS ISLAMIA TIA PRIMARY SCHOOL SAMNAH STREET, FIVE RIVERS, AROUCA.	22	16	0	131	1	170	
1875	EL DORADO EAST SECONDARY SCHOOL KARAMATH STREET, EL DORADO.	38	33	1	3	0	75	218
	TOTALS	1,731	1,071	52	2,278	11	5,143	10,503

I hereby certify that the foregoing is a Statement of the Poll showing the number of votes cast for each Candidate, and do on this 22nd day of October, 2013 declare AARON THOMAS elected.

MERLE LA COA
Returning Officer
Electoral District of CAURA/ PARADISE/ TACARIGUA

ELECTIONS TO THE COUNCIL OF THE TUNAPUNA/PIARCO CORPORATION, 2013 ELECTORAL DISTRICT OF MACOYA / TRINCITY

POLLING DIVISION	POLLING STATION		VOTES CAST FOR	EACH CANDIDATE		REJECTED BALLOTS	VOTES CAST	ELECTORAL LIST
NUMBER	ADDRESS	ANDREWS, EARL M.S.J.	BOODOO, RIA C.O.P.	CHOON, ANEELA BINDA I.L.P.	WARRICK, JOEL ERROL P.N.M.	NUMBER AT EACH POLLING STATION	NUMBER AT EACH POLLING STATION	NUMBER OF NAMES ON LIST BY POLLING DIVISION
1730	DALJIT MOOSAI EL DORADO SOUTH SDMS PRIMARY SCHOOL, WILKINSON STREET, EL DORADO.	3	59	46	74	1	183	452
1731	TUNAPUNA BOYS' R.C. SCHOOL PICTON STREET, TUNAPUNA.	15	31	49	267	4	366	709
1735	DALJIT MOOSAI EL DORADO SOUTH SDMS PRIMARY SCHOOL, WILKINSON STREET, EL DORADO.	3	157	53	61	2	276	592
1740-01	ST MARY'S A.C. SCHOOL L.P. NO. 395, EASTERN MAIN ROAD, TACARIGUA.	9	44	37	174	0	264	1,057
1740-02	ST MARY'S A.C. SCHOOL L.P. NO. 395, EASTERN MAIN ROAD, TACARIGUA.	3	71	46	159	0	279	
1741-01	ST MARY'S A.C. SCHOOL L.P. NO. 395, EASTERN MAIN ROAD, TACARIGUA.	5	83	49	137	0	274	1,300
	TOTALS CARRIED FORWARD	38	445	280	872	7	1,642	4,110

ELECTIONS TO THE COUNCIL OF THE TUNAPUNA/PIARCO CORPORATION, 2013 ELECTORAL DISTRICT OF MACOYA / TRINCITY

POLLING DIVISION	POLLING STATION	1	VOTES CAST FOR EACH CANDIDATE					ELECTORAL LIST
NUMBER	ADDRESS	ANDREWS, EARL M.S.J.	BOODOO, RIA C.O.P.	CHOON, ANEELA BINDA I.L.P.	WARRICK, JOEL ERROL P.N.M.	NUMBER AT EACH POLLING STATION	NUMBER AT EACH POLLING STATION	NUMBER OF NAMES ON LIST BY POLLING DIVISION
	TOTALS BROUGHT FORWARD	38	445	280	872	7	1,642	4,110
1741-02	ST MARY'S A.C. SCHOOL L.P. NO. 395, EASTERN MAIN ROAD, TACARIGUA.	11	152	46	90	1	300	
1745-01	DALJIT MOOSAI EL DORADO SOUTH SDMS PRIMARY SCHOOL, WILKINSON STREET, EL DORADO.	4	109	64	11	0	188	751
1745-02	DALJIT MOOSAI EL DORADO SOUTH SDMS PRIMARY SCHOOL, WILKINSON STREET, EL DORADO.	3	118	91	7	0	219	
*1746	TUNAPUNA BOYS' R.C. SCHOOL PICTON STREET, TUNAPUNA.	22	12	30	244	4	312	522
1785-01	TACARIGUA PRESBYTERIAN SCHOOL 104, EASTERN MAIN ROAD, TACARIGUA.	2	81	43	183	0	309	2,135
1785-02	TACARIGUA PRESBYTERIAN SCHOOL 104, EASTERN MAIN ROAD, TACARIGUA.	3	107	66	198	3	377	
	TOTALS CARRIED FORWARD	83	1,024	620	1,605	15	3,347	7,518

^{* -} Polling Station where the ballots of Special Electors were intermixed (Rule 93, of the Election (Amendment) Rules, 1986).

POLLING DIVISION	POLLING STATION		REJECTED BALLOTS	VOTES CAST	ELECTORAL LIST			
NUMBER	ADDRESS	ANDREWS, EARL M.S.J.	BOODOO, RIA C.O.P.	CHOON, ANEELA BINDA I.L.P.	WARRICK, JOEL ERROL P.N.M.	NUMBER AT EACH POLLING STATION	NUMBER AT EACH POLLING STATION	NUMBER OF NAMES ON LIST BY POLLING DIVISION
1788	TOTALS BROUGHT FORWARD DINSLEY/TRINCITY GOV'T PRIMARY SCHOOL COR. MONTAGUE AVE. & TRINICTY BOULEVARD, TRINCITY.	111 0	1,288 17	850 28	2,844 263	16 0	5,109 308	10,237 554
	TOTALS	111	1,305	878	3,107	16	5,417	10,791

I hereby certify that the foregoing is a Statement of the Poll showing the number of votes cast for each Candidate, and do on this 22nd day of October, 2013 declare JOEL ERROL WARRICK elected.

MERLE LA COA
Returning Officer
Electoral District of MACOYA/TRINCITY

ELECTIONS TO THE COUNCIL OF THE TUNAPUNA/PIARCO CORPORATION, 2013 ELECTORAL DISTRICT OF FIVE RIVERS/LOPINOT

POLLING DIVISION	POLLING STATION	VOTES	REJECTED BALLOTS	VOTES CAST	ELECTORAL LIST		
NUMBER	ADDRESS	BARTHOLOMEW, TOVA LIN P.N.M.	BISHOP, DIANNE C.O.P.	SEBASTIEN, JANELLE PETRA WENDY I.L.P.	NUMBER AT EACH POLLING STATION	NUMBER AT EACH POLLING STATION	NUMBER OF NAMES ON LIST BY POLLING DIVISION
1780-01	FIVE RIVERS SECONDARY SCHOOL RANGE ROAD, FIVE RIVERS, AROUCA.	81	77	65	2	225	2,362
1780-02	FIVE RIVERS SECONDARY SCHOOL RANGE ROAD, FIVE RIVERS, AROUCA.	119	85	97	2	303	
1780-03	FIVE RIVERS SECONDARY SCHOOL RANGE ROAD, FIVE RIVERS, AROUCA.	63	150	113	0	326	
1780-04	FIVE RIVERS SECONDARY SCHOOL RANGE ROAD, FIVE RIVERS, AROUCA.	95	60	68	0	223	
*1835	AROUCA GOVERNMENT PRIMARY SCHOOL L.P. NO. 3, GOLDEN GROVE ROAD, AROUCA.	136	87	60	0	283	416
1840	AROUCA GOVERNMENT PRIMARY SCHOOL L.P. NO. 3, GOLDEN GROVE ROAD, AROUCA.	119	24	67	0	210	527
	TOTALS CARRIED FORWARD	613	483	470	4	1,570	3,305

^{* -} Polling Station where the ballots of Special Electors were intermixed (Rule 93, of the Election (Amendment) Rules, 1986).

ELECTIONS TO THE COUNCIL OF THE TUNAPUNA/PIARCO CORPORATION, 2013 ELECTORAL DISTRICT OF FIVE RIVERS/LOPINOT

POLLING DIVISION	POLLING STATION	VOTES	REJECTED BALLOTS	VOTES CAST	ELECTORAL LIST		
NUMBER	ADDRESS	BARTHOLOMEW, TOVA LIN P.N.M.	BISHOP, DIANNE C.O.P.	SEBASTIEN, JANELLE PETRA WENDY I.L.P.	NUMBER AT EACH POLLING STATION	NUMBER AT EACH POLLING STATION	NUMBER OF NAMES ON LIST BY POLLING DIVISION
	TOTALS BROUGHT FORWARD	613	483	470	4	1,570	3,305
1845-01	PUNDIT TEELUCKDHARRY FIVE RIVERS SDMS HINDU SCHOOL, LP NO. 63, 1ST STREET, FIVE RIVERS, AROUCA.	161	59	100	0	320	1,378
1845-02	PUNDIT TEELUCKDHARRY FIVE RIVERS SDMS HINDU SCHOOL, LP NO. 63, 1ST STREET, FIVE RIVERS, AROUCA.	109	149	131	0	389	
1850-01	FIVE RIVERS SECONDARY SCHOOL RANGE ROAD, FIVE RIVERS, AROUCA.	173	63	74	0	310	1402
1850-02	FIVE RIVERS SECONDARY SCHOOL RANGE ROAD, FIVE RIVERS, AROUCA.	132	95	94	0	321	
1851-01	FIVE RIVERS SECONDARY SCHOOL RANGE ROAD, FIVE RIVERS, AROUCA.	140	39	71	0	250	1,869
1851-02	FIVE RIVERS SECONDARY SCHOOL RANGE ROAD, FIVE RIVERS, AROUCA.	126	18	104	0	248	
	TOTALS CARRIED FORWARD	1,454	906	1,044	4	3,408	7,954

ELECTIONS TO THE COUNCIL OF THE TUNAPUNA/PIARCO CORPORATION, 2013 ELECTORAL DISTRICT OF FIVE RIVERS/LOPINOT

POLLING DIVISION	POLLING STATION	VOTES	REJECTED BALLOTS	VOTES CAST	ELECTORAL LIST		
NUMBER	ADDRESS	BARTHOLOMEW, TOVA LIN P.N.M.	BISHOP, DIANNE C.O.P.	SEBASTIEN, JANELLE PETRA WENDY I.L.P.	NUMBER AT EACH POLLING STATION	NUMBER AT EACH POLLING STATION	NUMBER OF NAMES ON LIST BY POLLING DIVISION
	TOTALS BROUGHT FORWARD	1,454	906	1,044	4	3,408	7,954
1851-03	FIVE RIVERS SECONDARY SCHOOL RANGE ROAD, FIVE RIVERS, AROUCA.	138	35	98	0	271	
1855-01	ST. FINBAR'S GIRLS' R.C. SCHOOL CONVENT STREET, AROUCA.	182	18	37	0	237	2,250
1855-02	ST. FINBAR'S GIRLS' R.C. SCHOOL CONVENT STREET, AROUCA.	256	24	41	0	321	
1855-03	ST. FINBAR'S GIRLS' R.C. SCHOOL CONVENT STREET, AROUCA.	171	35	46	2	254	
1855-04	ST. FINBAR'S GIRLS' R.C. SCHOOL CONVENT STREET, AROUCA.	171	26	54	1	252	
1865-01	SURREY VILLAGE COMMUNITY CENTRE L.P. NO. 68, LOPINOT ROAD, LOPINOT.	48	37	83	4	172	753
	TOTALS CARRIED FORWARD	2,420	1,081	1,403	11	4,915	10,957

ELECTIONS TO THE COUNCIL OF THE TUNAPUNA/PIARCO CORPORATION, 2013 ELECTORAL DISTRICT OF FIVE RIVERS/LOPINOT

POLLING DIVISION	POLLING STATION	VOTES	REJECTED BALLOTS	VOTES CAST	ELECTORAL LIST		
NUMBER	ADDRESS	BARTHOLOMEW, TOVA LIN P.N.M.	BISHOP, DIANNE C.O.P.	SEBASTIEN, JANELLE PETRA WENDY I.L.P.	NUMBER AT EACH POLLING STATION	NUMBER AT EACH POLLING STATION	NUMBER OF NAMES ON LIST BY POLLING DIVISION
1865-02	TOTALS BROUGHT FORWARD SURREY VILLAGE COMMUNITY CENTRE L.P. NO. 68, LOPINOT ROAD, LOPINOT.	2,420 25	1,081 32	1,403 74	11 1	4,915 132	10,957
1870-01	LOPINOT/LA PASTORA COMMUNITY CENTRE 56, LOPINOT SETTLEMENT, LOPINOT.	63	12	97	0	172	765
1870-02	LOPINOT/LA PASTORA COMMUNITY CENTRE 56, LOPINOT SETTLEMENT, LOPINOT.	67	17	83	2	169	
	TOTALS	2,575	1,142	1,657	14	5,388	11,722

I hereby certify that the foregoing is a Statement of the Poll showing the number of votes cast for each Candidate, and do on this 22nd day of October, 2013 declare TOVA LIN BARTHOLOMEW elected.

JEAN PHILLIPS-BAKER
Returning Officer
Electoral District of FIVE RIVERS/LOPINOT

ELECTIONS TO THE COUNCIL OF THE TUNAPUNA/PIARCO CORPORATION, 2013 ELECTORAL DISTRICT OF BON AIR/AROUCA/CANE FARM

POLLING DIVISION	POLLING STATION	VOTES	REJECTED BALLOTS	VOTES CAST	ELECTORAL LIST		
NUMBER	ADDRESS	HARDING, RALPH C.O.P.	LEACOCK, PAUL JASON P.N.M.	MAHARAJ, CHRISHAN I.L.P.	NUMBER AT EACH POLLING STATION	NUMBER AT EACH POLLING STATION	NUMBER OF NAMES ON LIST BY POLLING DIVISION
1789	DINSLEY/TRINCITY GOV'T PRIMARY SCH. CORNER MONTAGUE AVE. & TRINCITY BLVD., TRINCITY.	20	235	43	0	298	581
1815-01	BON AIR HIGH SCHOOL BON AIR GARDENS, AROUCA.	8	208	29	3	248	1,497
1815-02	BON AIR HIGH SCHOOL BON AIR GARDENS, AROUCA.	12	176	36	1	225	
1815-03	BON AIR HIGH SCHOOL BON AIR GARDENS, AROUCA.	10	163	17	1	191	
1816-01	BON AIR HIGH SCHOOL BON AIR GARDENS, AROUCA.	15	119	27	0	161	983
1816-02	BON AIR HIGH SCHOOL BON AIR GARDENS, AROUCA.	44	116	41	0	201	
	TOTALS CARRIED FORWARD	109	1,017	193	5	1,324	3,061

ELECTIONS TO THE COUNCIL OF THE TUNAPUNA/PIARCO CORPORATION, 2013 ELECTORAL DISTRICT OF BON AIR/AROUCA/CANE FARM

POLLING DIVISION	POLLING STATION	VOTES	CAST FOR EACH CAN	IDIDATE	REJECTED BALLOTS	VOTES CAST	ELECTORAL LIST
NUMBER	ADDRESS	HARDING, RALPH C.O.P.	LEACOCK, PAUL JASON P.N.M.	MAHARAJ, CHRISHAN I.L.P.	NUMBER AT EACH POLLING STATION	NUMBER AT EACH POLLING STATION	NUMBER OF NAMES ON LIST BY POLLING DIVISION
	TOTALS BROUGHT FORWARD	109	1,017	193	5	1,324	3,061
1817	BON AIR HIGH SCHOOL BON AIR GARDENS, AROUCA.	10	271	30		311	725
1818-01	BON AIR HIGH SCHOOL BON AIR GARDENS, AROUCA.	5	184	39	1	229	1,126
1818-02	BON AIR HIGH SCHOOL BON AIR GARDENS, AROUCA.	12	190	39	2	243	
1819-01	BON AIR HIGH SCHOOL BON AIR GARDENS, AROUCA.	4	239	26	0	269	1,241
1819-02	BON AIR HIGH SCHOOL BON AIR GARDENS, AROUCA.	10	285	37	1	333	
*1820-01	AROUCA ST. AIDAN'S A.C. PRIMARY SCHOOL L.P. NO. 487, EASTERN MAIN ROAD, AROUCA.	30	217	35	1	283	787
	TOTALS CARRIED FORWARD	180	2,403	399	10	2,992	6,940

^{* -} Polling Station where the ballots of Special Electors were intermixed (Rule 93, of the Election (Amendment) Rules, 1986).

ELECTIONS TO THE COUNCIL OF THE TUNAPUNA/PIARCO CORPORATION, 2013 ELECTORAL DISTRICT OF BON AIR/AROUCA/CANE FARM

POLLING DIVISION	POLLING STATION	VOTES CAST FOR EACH CANDIDATE			REJECTED BALLOTS	VOTES CAST	ELECTORAL LIST
NUMBER	ADDRESS	HARDING, RALPH C.O.P.	LEACOCK, PAUL JASON P.N.M.	MAHARAJ, CHRISHAN I.L.P.	NUMBER AT EACH POLLING STATION	NUMBER AT EACH POLLING STATION	NUMBER OF NAMES ON LIST BY POLLING DIVISION
	TOTALS BROUGHT FORWARD	180	2,403	399	10	2,992	6,940
1820-02	AROUCA ST. AIDAN'S A.C. PRIMARY SCHOOL L.P. NO. 487, EASTERN MAIN ROAD, AROUCA.	21	92	48	0	161	
1821	BON AIR HIGH SCHOOL BON AIR GARDENS, AROUCA.	0	116	21	0	137	333
1825-01	AROUCA GOV'T PRIMARY SCHOOL L.P. NO. 3, GOLDEN GROVE ROAD, AROUCA.	30	91	39	0	160	985
1825-02	AROUCA GOV'T PRIMARY SCHOOL L.P. NO. 3, GOLDEN GROVE ROAD, AROUCA.	30	103	51	1	185	
1830	AROUCA GOV'T PRIMARY SCHOOL L.P. NO. 3, GOLDEN GROVE ROAD, AROUCA.	78	133	60	0	271	617
1831-01	DINSLEY/TRINCITY GOV'T PRIMARY SCH. CORNER MONTAGUE AVE. & TRINCITY BLVD., TRINCITY.	12	218	25	0	255	1,104
	TOTALS CARRIED FORWARD	351	3,156	643	11	4,161	9,979

ELECTIONS TO THE COUNCIL OF THE TUNAPUNA/PIARCO CORPORATION, 2013 ELECTORAL DISTRICT OF BON AIR/AROUCA/CANE FARM

POLLING DIVISION	POLLING STATION	VOTES	REJECTED BALLOTS	VOTES CAST	ELECTORAL LIST		
NUMBER	ADDRESS	HARDING, RALPH C.O.P.	LEACOCK, PAUL JASON P.N.M.	MAHARAJ, CHRISHAN I.L.P.	NUMBER AT EACH POLLING STATION	NUMBER AT EACH POLLING STATION	NUMBER OF NAMES ON LIST BY POLLING DIVISION
	TOTALS BROUGHT FORWARD	351	3,156	643	11	4,161	9,979
1831-02	DINSLEY/TRINCITY GOV'T PRIMARY SCH. CORNER MONTAGUE AVE. & TRINCITY BLVD., TRINCITY.	26	215	41	0	282	
1832-01	DINSLEY/TRINCITY GOV'T PRIMARY SCH. CORNER MONTAGUE AVE. & TRINCITY BLVD., TRINCITY.	21	125	29	0	175	764
1832-02	DINSLEY/TRINCITY GOV'T PRIMARY SCH. CORNER MONTAGUE AVE. & TRINCITY BLVD., TRINCITY.	25	107	31	2	165	
1833	DINSLEY/TRINCITY GOV'T PRIMARY SCH. CORNER MONTAGUE AVE. & TRINCITY BLVD., TRINCITY.	41	219	60	0	320	702
	TOTALS	464	3,822	804	13	5,103	11,445

I hereby certify that the foregoing is a Statement of the Poll showing the number of votes cast for each Candidate, and do on this 22nd day of October, 2013 declare PAUL JASON LEACOCK elected.

JEAN PHILLIPS-BAKER
Returning Officer
Electoral District of BON AIR /AROUCA/ CANE FARM

ELECTIONS TO THE COUNCIL OF THE TUNAPUNA/PIARCO CORPORATION, 2013 ELECTORAL DISTRICT OF VALSAYN/ST. JOSEPH

POLLING DIVISION	POLLING STATION	VОТЕ	S CAST FOR EACH CAND	IDATE	REJECTED BALLOTS	VOTES CAST	ELECTORAL LIST
NUMBER	ADDRESS	CHAN PAK, MARCIA ANGELA P.N.M.	RAMSARAN-AUGUSTINE, SEEMA C.O.P.	SINGH, SHALISHA I.L.P.	NUMBER AT EACH POLLING STATION	NUMBER AT EACH POLLING STATION	NUMBER OF NAMES ON LIST BY POLLING DIVISION
1496	CIPRIANI COLLEGE OF LABOUR AND CO-OPERATIVE STUDIES CHURCHILL ROOSEVELT HIGHWAY, VALSAYN.	44	75	57	0	176	439
1501-01	BAMBOO SETTLEMENT GOV'T PRIMARY SCH. JAFFAR STREET, BAMBOO SETLEMENT NO. 2.	11	209	89	0	309	1,064
1501-02	BAMBOO SETTLEMENT GOV'T PRIMARY SCH. JAFFAR STREET, BAMBOO SETLEMENT NO. 2.	6	191	63	0	260	
1505	BAMBOO SETTLEMENT GOV'T PRIMARY SCH. JAFFAR STREET, BAMBOO SETLEMENT NO. 2.	4	119	55	1	179	326
1506	CIPRIANI COLLEGE OF LABOUR AND CO-OPERATIVE STUDIES CHURCHILL ROOSEVELT HIGHWAY, VALSAYN.	44	91	94	1	230	521
1507-01	CUREPE COMMUNITY CENTRE SALDENAH TERRACE, SOUTHERN MAIN ROAD, CUREPE.	184	26	43	1	254	911
	TOTALS CARRIED FORWARD	293	711	401	3	1,408	3,261

ELECTIONS TO THE COUNCIL OF THE TUNAPUNA/PIARCO CORPORATION, 2013 ELECTORAL DISTRICT OF VALSAYN/ST. JOSEPH

POLLING DIVISION	POLLING STATION	VOTE	S CAST FOR EACH CAND	IDATE	REJECTED BALLOTS	VOTES CAST	ELECTORAL LIST
NUMBER	ADDRESS	CHAN PAK, MARCIA ANGELA P.N.M.	RAMSARAN-AUGUSTINE, SEEMA C.O.P.	SINGH, SHALISHA I.L.P.	NUMBER AT EACH POLLING STATION	NUMBER AT EACH POLLING STATION	NUMBER OF NAMES ON LIST BY POLLING DIVISION
	TOTALS BROUGHT FORWARD	293	711	401	3	1,408	3,261
1507-02	CIPRIANI COLLEGE OF LABOUR AND CO-OPERATIVE STUDIES CHURCHILL ROOSEVELT HIGHWAY, VALSAYN.	155	60	47	0	262	
1508-01	T.M.L. PRIMARY SCHOOL EASTERN MAIN ROAD, ST. JOSEPH.	54	84	95	1	234	852
1508-02	T.M.L. PRIMARY SCHOOL EASTERN MAIN ROAD, ST. JOSEPH.	28	81	54	1	164	
1509	BAMBOO SETTLEMENT GOV'T PRIMARY SCH. JAFFAR STREET, BAMBOO SETTLEMENT NO. 2.	40	59	59	0	158	389
1510-01	ST. JOSEPH GOV'T PRIMARY SCHOOL COR. ABERCROMBY & MARKET STREETS, ST. JOSEPH.	141	49	73	2	265	1,091
1510-02	ST. JOSEPH GOV'T PRIMARY SCHOOL COR. ABERCROMBY & MARKET STREETS, ST. JOSEPH.	149	56	50	0	255	
	TOTALS CARRIED FORWARD	860	1,100	779	7	2,746	5,593

ELECTIONS TO THE COUNCIL OF THE TUNAPUNA/PIARCO CORPORATION, 2013 ELECTORAL DISTRICT OF VALSAYN/ST. JOSEPH

POLLING DIVISION	POLLING STATION	VOTE	VOTES CAST FOR EACH CANDIDATE			VOTES CAST	ELECTORAL LIST
NUMBER	ADDRESS	CHAN PAK, MARCIA ANGELA P.N.M.	RAMSARAN-AUGUSTINE, SEEMA C.O.P.	SINGH, SHALISHA I.L.P.	NUMBER AT EACH POLLING STATION	NUMBER AT EACH POLLING STATION	NUMBER OF NAMES ON LIST BY POLLING DIVISION
	TOTALS BROUGHT FORWARD	860	1,100	779	7	2,746	5,593
1511	BAMBOO SETTLEMENT GOV'T PRIMARY SCH. JAFFAR STREET, BAMBOO SETTLEMENT NO. 2.	3	301	133	1	438	729
1512	BAMBOO SETTLEMENT GOV'T PRIMARY SCH. JAFFAR STREET, BAMBOO SETTLEMENT NO. 2.	70	74	90	0	234	676
1513	BAMBOO SETTLEMENT GOV'T PRIMARY SCH. JAFFAR STREET, BAMBOO SETTLEMENT NO. 2.	268	17	40	0	325	708
*1514	CIPRIANI COLLEGE OF LABOUR AND CO-OPERATIVE STUDIES CHURCHILL ROOSEVELT HIGHWAY, VALSAYN.	66	61	74	0	201	281
1515-01	ST. JOSEPH COLLEGE 1, RICHMOND STREET, ST. JOSEPH.	115	48	68	1	232	921
1515-02	ST. JOSEPH COLLEGE 1, RICHMOND STREET, ST. JOSEPH.	115	49	40	2	206	
	TOTALS CARRIED FORWARD	1,497	1,650	1,224	11	4,382	8,908

^{* -} Polling Station where the ballots of Special Electors were intermixed (Rule 93, of the Election (Amendment) Rules, 1986).

ELECTIONS TO THE COUNCIL OF THE TUNAPUNA/PIARCO CORPORATION, 2013 ELECTORAL DISTRICT OF VALSAYN/ST. JOSEPH

POLLING DIVISION	POLLING STATION	VOTE	S CAST FOR EACH CAND	REJECTED BALLOTS	VOTES CAST	ELECTORAL LIST	
NUMBER	ADDRESS	CHAN PAK, MARCIA ANGELA P.N.M.	RAMSARAN-AUGUSTINE, SEEMA C.O.P.	SINGH, SHALISHA I.L.P.	NUMBER AT EACH POLLING STATION	NUMBER AT EACH POLLING STATION	NUMBER OF NAMES ON LIST BY POLLING DIVISION
	TOTALS BROUGHT FORWARD	1,497	1,650	1,224	11	4,382	8,908
1520	ST. JOSEPH GOV'T PRIMARY SCHOOL COR. ABERCROMBY & MARKET STREETS, ST. JOSEPH.	184	48	98	2	332	659
1525	ST. JOSEPH GIRLS' R.C PRIMARY SCHOOL 1, RICHMOND STREET, ST. JOSEPH.	103	33	59	1	196	403
1530	ST. JOSEPH GIRLS' R.C PRIMARY SCHOOL 1, RICHMOND STREET, ST. JOSEPH.	128	25	37	0	190	456
	TOTALS	1,912	1,756	1,418	14	5,100	10,426

I hereby certify that the foregoing is a Statement of the Poll showing the number of votes cast for each Candidate, and do on this 22nd day of October, 2013 declare MARCIA ANGELA CHAN PAK elected.

CHERYL-ANN STEELE
Returning Officer
Electoral District of VALSAYN / ST. JOSEPH

ELECTIONS TO THE COUNCIL OF THE TUNAPUNA/PIARCO CORPORATION, 2013 ELECTORAL DISTRICT OF KELLY VILLAGE/WARRENVILLE

POLLING DIVISION	POLLING STATION	VOTES (CAST FOR EACH CA	NDIDATE	REJECTED BALLOTS	VOTES CAST	ELECTORAL LIST
NUMBER	ADDRESS	CHAN, RENEERA I.L.P.	LALL, DANIEL P.N.M.	SITRAM, GAYANAND C.O.P.	NUMBER AT EACH POLLING STATION	NUMBER AT EACH POLLING STATION	NUMBER OF NAMES ON LIST BY POLLING DIVISION
1796-01	PUNDIT KRISHNA MAHARAJ CARONI (SDMS) HINDU PRIMARY SCHOOL, SOUTHERN MAIN ROAD, CARONI.	77	49	89	0	215	1,656
1796-02	PUNDIT KRISHNA MAHARAJ CARONI (SDMS) HINDU PRIMARY SCHOOL, SOUTHERN MAIN ROAD, CARONI.	91	46	70	0	207	
1796-03	PUNDIT KRISHNA MAHARAJ CARONI (SDMS) HINDU PRIMARY SCHOOL, SOUTHERN MAIN ROAD, CARONI.	87	29	92	0	208	
2694-01	ST. DAVID'S R.C. SCHOOL, L.P. NO. 281, CARONI SOUTH BANK ROAD, KELLY VILLAGE, CARONI.	112	46	121	0	279	1,320
2694-02	ST. DAVID'S R.C. SCHOOL L.P. NO. 281, CARONI SOUTH BANK ROAD, KELLY VILLAGE, CARONI.	93	25	104	1	223	
2695-01	ST. DAVID'S R.C. SCHOOL L.P. NO. 281, CARONI SOUTH BANK ROAD, KELLY VILLAGE, CARONI.	68	35	62	0	165	916
	TOTALS CARRIED FORWARD	528	230	538	1	1,297	3,892

ELECTIONS TO THE COUNCIL OF THE TUNAPUNA/PIARCO CORPORATION, 2013 ELECTORAL DISTRICT OF KELLY VILLAGE/WARRENVILLE

POLLING DIVISION	POLLING STATION	VOTES (CAST FOR EACH CA	NDIDATE	REJECTED BALLOTS	VOTES CAST	ELECTORAL LIST
NUMBER	ADDRESS	CHAN, RENEERA I.L.P.	LALL, DANIEL P.N.M.	SITRAM, GAYANAND C.O.P.	NUMBER AT EACH POLLING STATION	NUMBER AT EACH POLLING STATION	NUMBER OF NAMES ON LIST BY POLLING DIVISION
	TOTALS BOUGHT FORWARD	528	230	538	1	1,297	3,892
2695-02	ST. DAVID'S R.C. SCHOOL L.P. NO. 281, CARONI SOUTH BANK ROAD, KELLY VILLAGE, CARONI.	81	29	74	0	184	
2710-01	WARRENVILLE PRESBYTERIAN SCHOOL L.P. NO. 215, SOUTHERN MAIN ROAD, WARRENVILLE.	109	14	97	2	222	999
2710-02	WARRENVILLE PRESBYTERIAN SCHOOL L.P. NO. 215, SOUTHERN MAIN ROAD, WARRENVILLE.	115	9	140	1	265	
2720-01	WARRENVILLE TIA ISLAMIA PRIMARY SCHOOL L.P. NO. 228, SOUTHERN MAIN ROAD, WARRENVILLE.	120	16	138	1	275	1,366
2720-02	WARRENVILLE TIA ISLAMIA PRIMARY SCHOOL L.P. NO. 228, SOUTHERN MAIN ROAD, WARRENVILLE.	166	25	172	2	365	
2730-01	MUNROE ROAD GOV'T PRIMARY SCHOOL SCHOOL LANE, MUNROE ROAD, CUNUPIA.	131	9	80	2	222	1,003
	TOTALS CARRIED FORWARD	1,250	332	1,239	9	2,830	7,260

ELECTIONS TO THE COUNCIL OF THE TUNAPUNA/PIARCO CORPORATION, 2013 ELECTORAL DISTRICT OF KELLY VILLAGE/WARRENVILLE

POLLING DIVISION	POLLING STATION	VOTES (CAST FOR EACH CA	NDIDATE	REJECTED BALLOTS	VOTES CAST	ELECTORAL LIST
NUMBER	ADDRESS	CHAN, RENEERA I.L.P.	LALL, DANIEL P.N.M.	SITRAM, GAYANAND C.O.P.	NUMBER AT EACH POLLING STATION	NUMBER AT EACH POLLING STATION	NUMBER OF NAMES ON LIST BY POLLING DIVISION
	TOTALS BOUGHT FORWARD	1,250	332	1,239	9	2,830	7,260
2730-02	MUNROE ROAD GOV'T PRIMARY SCHOOL SCHOOL LANE, MUNROE ROAD, CUNUPIA.	147	5	122	1	275	
2735-01	MUNROE ROAD HINDU SCHOOL L.P. NO. 18, AJODHA ROAD, BEJUCAL, CUNUPIA.	128	2	115	1	246	879
2735-02	MUNROE ROAD HINDU SCHOOL L.P. NO. 18, AJODHA ROAD, BEJUCAL, CUNUPIA.	82	0	177	0	259	
2736	MUNROE ROAD HINDU SCHOOL L.P. NO. 18, AJODHA ROAD, BEJUCAL, CUNUPIA.	175	4	167	0	346	640
*2740	MUNROE ROAD HINDU SCHOOL L.P. NO. 18, AJODHA ROAD, BEJUCAL, CUNUPIA.	210	10	142	1	363	572
2745-01	CARONI PRESBYTERIAN SCHOOL KNAGGS STREET, FREDERICK SETTLEMENT, CARONI.	121	43	122	0	286	1,129
	TOTALS CARRIED FORWARD	2,113	396	2,084	12	4,605	10,480

^{* -} Polling Station where the ballots of Special Electors were intermixed (Rule 93, of the Election (Amendment) Rules, 1986).

202

ELECTIONS TO THE COUNCIL OF THE TUNAPUNA/PIARCO CORPORATION, 2013 ELECTORAL DISTRICT OF KELLY VILLAGE/WARRENVILLE

POLLING DIVISION	POLLING STATION	VOTES	CAST FOR EACH CA	NDIDATE	REJECTED BALLOTS	VOTES CAST	ELECTORAL LIST
NUMBER	ADDRESS	CHAN, RENEERA I.L.P.	LALL, DANIEL P.N.M.	SITRAM, GAYANAND C.O.P.	NUMBER AT EACH POLLING STATION	NUMBER AT EACH POLLING STATION	NUMBER OF NAMES ON LIST BY POLLING DIVISION
2745-02	TOTALS BROUGHT FORWARD CARONI PRESBYTERIAN SCHOOL KNAGGS STREET, FREDERICK SETTLEMENT, CARONI.	2,113 141	396 25	2,084 139	12 1	4,605 306	10,480
	TOTALS	2,254	421	2,223	13	4,911	10,480

I hereby certify that the foregoing is a Statement of the Poll showing the number of votes cast for each Candidate, and do on this 22nd day of October, 2013 declare RENEERA CHAN elected.

CHERYL-ANN STEELE
Returning Officer
Electoral District of KELLY VILLAGE/WARRENVILLE

ELECTIONS TO THE COUNCIL OF THE TUNAPUNA/PIARCO CORPORATION, 2013 ELECTORAL DISTRICT OF ST. AUGUSTINE SOUTH/PIARCO/ST. HELENA

POLLING DIVISION	POLLING STATION	VOTES C	AST FOR EACH CAN	IDIDATE	REJECTED BALLOTS	VOTES CAST	ELECTORAL LIST
NUMBER	ADDRESS	FERDINAND, ANGELO LEONARDO P.N.M.	MUTTOO, ISHWAR C.O.P.	SEERAM, RON I.L.P.	NUMBER AT EACH POLLING STATION	NUMBER AT EACH POLLING STATION	NUMBER OF NAMES ON LIST BY POLLING DIVISION
1585-01	SPRING VILLAGE COMMUNITY CENTRE L.P. NO. 55, KALPOO STREET, SPRING VILLAGE, CUREPE.	8	128	97	3	236	972
1585-02	SPRING VILLAGE COMMUNITY CENTRE L.P. NO. 55, KALPOO STREET, SPRING VILLAGE, CUREPE.	7	134	103	1	245	
*1590	SPRING VILLAGE COMMUNITY CENTRE L.P. NO. 55, KALPOO STREET, SPRING VILLAGE, CUREPE.	22	147	96	1	266	430
1591-01	ST. AUGUSTINE SOUTH GOV'T PRIMARY SCH. BEDASSIE STREET, ST. AUGUSTINE.	11	125	58	1	195	858
1591-02	ST. AUGUSTINE SOUTH GOV'T PRIMARY SCH. BEDASSIE STREET, ST. AUGUSTINE.	4	159	64	0	227	
1592	ST. AUGUSTINE SOUTH GOV'T PRIMARY SCH. BEDASSIE STREET, ST. AUGUSTINE.	14	110	66	0	190	452
	TOTALS CARRIED FORWARD	66	803	484	6	1,359	2,712

^{* -} Polling Station where the ballots of Special Electors were intermixed (Rule 93, of the Election (Amendment) Rules, 1986).

ELECTIONS TO THE COUNCIL OF THE TUNAPUNA/PIARCO CORPORATION, 2013 ELECTORAL DISTRICT OF ST. AUGUSTINE SOUTH/PIARCO/ST. HELENA

POLLING DIVISION	POLLING STATION	VOTES C	AST FOR EACH CAN	NDIDATE	REJECTED BALLOTS	VOTES CAST	ELECTORAL LIST
NUMBER	ADDRESS	FERDINAND, ANGELO LEONARDO P.N.M.	MUTTOO, ISHWAR C.O.P.	SEERAM, RON I.L.P.	NUMBER AT EACH POLLING STATION	NUMBER AT EACH POLLING STATION	NUMBER OF NAMES ON LIST BY POLLING DIVISION
	TOTALS BROUGHT FORWARD	66	803	484	6	1,359	2,712
1596-01	VISHNU BOYS' HINDU COLLEGE L.P. NO. 139, SOUTHERN MAIN ROAD, CARONI.	18	154	148	0	320	1,118
1596-02	VISHNU BOYS' HINDU COLLEGE L.P. NO. 139, SOUTHERN MAIN ROAD, CARONI.	13	164	143	1	321	
1600-01	SIMBHOONATH CAPILDEO TUNAPUNA HINDU SCH. PASEA ROAD EXTENSION, TUNAPUNA.	7	173	95	1	276	1,001
1600-02	SIMBHOONATH CAPILDEO TUNAPUNA HINDU SCH. PASEA ROAD EXTENSION, TUNAPUNA.	4	123	84	0	211	
1601	SIMBHOONATH CAPILDEO TUNAPUNA HINDU SCH. PASEA ROAD EXTENSION, TUNAPUNA.	10	171	139	2	322	677
1602	ST. AUGUSTINE SOUTH GOV'T PRIMARY SCH. BEDASSIE STREET, ST. AUGUSTINE.	9	131	106	0	246	617
	TOTALS CARRIED FORWARD	127	1,719	1,199	10	3,055	6,125

ELECTIONS TO THE COUNCIL OF THE TUNAPUNA/PIARCO CORPORATION, 2013 ELECTORAL DISTRICT OF ST. AUGUSTINE SOUTH/PIARCO/ST. HELENA

POLLING DIVISION	POLLING STATION	VOTES C	AST FOR EACH CAN	IDIDATE	REJECTED BALLOTS	VOTES CAST	ELECTORAL LIST
NUMBER	ADDRESS	FERDINAND, ANGELO LEONARDO P.N.M.	MUTTOO, ISHWAR C.O.P.	SEERAM, RON I.L.P.	NUMBER AT EACH POLLING STATION	NUMBER AT EACH POLLING STATION	NUMBER OF NAMES ON LIST BY POLLING DIVISION
	TOTALS BROUGHT FORWARD	127	1,719	1,199	10	3,055	6,125
1791-01	VISHNU BOYS' HINDU COLLEGE L.P. NO. 139, SOUTHERN MAIN ROAD, CARONI.	23	102	98	1	224	974
1791-02	VISHNU BOYS' HINDU COLLEGE L.P. NO. 139, SOUTHERN MAIN ROAD, CARONI.	31	121	111		263	
1795-01	ST. HELENA PRESBYTERIAN SCHOOL L.P. NO. 9, GOLDEN GROVE ROAD, ST. HELENA.	107	96	69	1	273	1,971
1795-02	ST. HELENA PRESBYTERIAN SCHOOL L.P. NO. 9, GOLDEN GROVE ROAD, ST. HELENA.	95	120	96	0	311	
1795-03	ST. HELENA PRESBYTERIAN SCHOOL L.P. NO. 9, GOLDEN GROVE ROAD, ST. HELENA.	55	104	98	1	258	
2685-01	SATNARINE PERSAD MEMORIAL ST. HELENA HINDU SCHOOL, L.P. NO. 221, CARONI SOUTH, BANK ROAD, ST. HELENA VILLAGE, PIARCO.	1	175	90	2	268	1,789
	TOTALS CARRIED FORWARD	439	2,437	1,761	15	4,652	10,859

ELECTIONS TO THE COUNCIL OF THE TUNAPUNA/PIARCO CORPORATION, 2013 ELECTORAL DISTRICT OF ST. AUGUSTINE SOUTH/PIARCO/ST. HELENA

POLLING DIVISION	POLLING STATION	VOTES CAST FOR EACH CANDIDATE			REJECTED BALLOTS	VOTES CAST	ELECTORAL LIST
NUMBER	ADDRESS	FERDINAND, ANGELO LEONARDO P.N.M.	MUTTOO, ISHWAR C.O.P.	SEERAM, RON I.L.P.	NUMBER AT EACH POLLING STATION	NUMBER AT EACH POLLING STATION	NUMBER OF NAMES ON LIST BY POLLING DIVISION
	TOTALS BROUGHT FORWARD	439	2,437	1,761	15	4,652	10,859
2685-02	SATNARINE PERSAD MEMORIAL ST. HELENA HINDU SCHOOL, L.P. NO. 221, CARONI SOUTH, BANK ROAD, ST. HELENA VILLAGE, PIARCO.	3	152	83	0	238	
2685-03	SATNARINE PERSAD MEMORIAL ST. HELENA HINDU SCHOOL, L.P. NO. 221, CARONI SOUTH, BANK ROAD, ST. HELENA VILLAGE, PIARCO.	4	251	105	0	360	
	TOTALS	446	2,840	1,949	15	5,250	10,859

I hereby certify that the foregoing is a Statement of the Poll showing the number of votes cast for each Candidate, and do on this 22nd day of October, 2013 declare ISHWAR MUTTOO elected.

JANETTA DES VIGNES

Returning Officer

Electoral District of ST. AUGUSTINE SOUTH/PIARCO/ST. HELENA

ELECTIONS TO THE COUNCIL OF THE TUNAPUNA/PIARCO CORPORATION, 2013 ELECTORAL DISTRICT OF MAUSICA/MALONEY

POLLING DIVISION	POLLING STATION	VOTES C	AST FOR EACH CANDI	REJECTED BALLOTS	VOTES CAST	ELECTORAL LIST	
NUMBER	ADDRESS	CHARLES, CHRISTOPHER JACKSON I.L.P.	JOHN, JOSIMAR C.O.P.	SAM, STEVEN P.N.M.	NUMBER AT EACH POLLING STATION	NUMBER AT EACH POLLING STATION	NUMBER OF NAMES ON LIST BY POLLING DIVISION
1805-01	MALONEY REGIONAL COMPLEX L.P. NO. 10, MALONEY BOULEVARD, MALONEY GARDENS.	42	43	161	0	246	1,352
1805-02	MALONEY REGIONAL COMPLEX L.P. NO. 10, MALONEY BOULEVARD, MALONEY GARDENS.	59	45	182	2	288	
1806-01	PINE HAVEN S.D.A. PRIMARY SCHOOL L.P. NO. 8, LA RESOURCE ROAD SOUTH, D'ABADIE.	73	48	185	1	307	2,194
1806-02	PINE HAVEN S.D.A. PRIMARY SCHOOL L.P. NO. 8, LA RESOURCE ROAD SOUTH, D'ABADIE.	54	50	210	8	322	
1806-03	PINE HAVEN S.D.A. PRIMARY SCHOOL L.P. NO. 8, LA RESOURCE ROAD SOUTH, D'ABADIE.	63	51	228	0	342	
1807-01	MALONEY GOV'T PRIMARY SCHOOL L.P. NO. 54, FLAMINGO BOULEVARD, MALONEY GARDENS.	18	6	136	0	160	766
	TOTALS CARRIED FORWARD	309	243	1,102	11	1,665	4,312

ELECTIONS TO THE COUNCIL OF THE TUNAPUNA/PIARCO CORPORATION, 2013 ELECTORAL DISTRICT OF MAUSICA/MALONEY

POLLING DIVISION	POLLING STATION	VOTES C	AST FOR EACH CANDI	DATE	REJECTED BALLOTS	VOTES CAST	ELECTORAL LIST
NUMBER	ADDRESS	CHARLES, CHRISTOPHER JACKSON I.L.P.	JOHN, JOSIMAR C.O.P.	SAM, STEVEN P.N.M.	NUMBER AT EACH POLLING STATION	NUMBER AT EACH POLLING STATION	NUMBER OF NAMES ON LIST BY POLLING DIVISION
	TOTALS BROUGHT FORWARD	309	243	1,102	11	1,665	4,312
1807-02	MALONEY GOV'T PRIMARY SCHOOL L.P. NO. 54, FLAMINGO BOULEVARD, MALONEY GARDENS.	26	6	131	1	164	
1808-01	MALONEY GOV'T PRIMARY SCHOOL L.P. NO. 54, FLAMINGO BOULEVARD, MALONEY GARDENS.	64	10	227	0	301	1,448
1808-02	MALONEY GOV'T PRIMARY SCHOOL L.P. NO. 54, FLAMINGO BOULEVARD, MALONEY GARDENS.	59	9	202	0	270	
1809-01	MALONEY GOV'T PRIMARY SCHOOL L.P. NO. 54, FLAMINGO BOULEVARD, MALONEY GARDENS.	29	4	174	0	207	1,583
1809-02	MALONEY GOV'T PRIMARY SCHOOL L.P. NO. 54, FLAMINGO BOULEVARD, MALONEY GARDENS.	41	5	211	0	257	
1809-03	MALONEY GOV'T PRIMARY SCHOOL L.P. NO. 54, FLAMINGO BOULEVARD, MALONEY GARDENS.	22	3	192	0	217	
	TOTALS CARRIED FORWARD	550	280	2,239	12	3,081	7,343

ELECTIONS TO THE COUNCIL OF THE TUNAPUNA/PIARCO CORPORATION, 2013 ELECTORAL DISTRICT OF MAUSICA/MALONEY

POLLING DIVISION	POLLING STATION	VOTES C	AST FOR EACH CAND	DATE	REJECTED BALLOTS	VOTES CAST	ELECTORAL LIST
NUMBER	ADDRESS	CHARLES, CHRISTOPHER JACKSON I.L.P.	JOHN, JOSIMAR C.O.P.	SAM, STEVEN P.N.M.	NUMBER AT EACH POLLING STATION	NUMBER AT EACH POLLING STATION	NUMBER OF NAMES ON LIST BY POLLING DIVISION
	TOTALS BROUGHT FORWARD	550	280	2,239	12	3,081	7,343
1811-01	MALONEY REGIONAL COMPLEX L.P. NO. 10, MALONEY BOULEVARD, MALONEY GARDENS.	35	8	211	2	256	1,265
1811-02	MALONEY REGIONAL COMPLEX L.P. NO. 10, MALONEY BOULEVARD, MALONEY GARDENS.	25	8	248	0	281	
*1812-01	MALONEY INDOOR SPORT ARENA L.P. NO. 50, FLAMINGO BOULEVARD, MALONEY GARDENS.	32	22	236	0	290	1,565
1812-02	MALONEY REGIONAL COMPLEX L.P. NO. 50, FLAMINGO BOULEVARD, MALONEY GARDENS.	30	16	182	0	228	
1812-03	MALONEY REGIONAL COMPLEX L.P. NO. 50, FLAMINGO BOULEVARD, MALONEY GARDENS.	28	13	163	3	207	
1813-01	MALONEY GOV'T PRIMARY SCHOOL L.P. NO. 54, FLAMINGO BOULEVARD, MALONEY GARDENS.	40	7	239	1	287	1,301
	TOTALS CARRIED FORWARD	740	354	3,518	18	4,630	11,474

^{* -} Polling Station where the ballots of Special Electors were intermixed (Rule 93, of the Election (Amendment) Rules, 1986).

ELECTIONS TO THE COUNCIL OF THE TUNAPUNA/PIARCO CORPORATION, 2013 ELECTORAL DISTRICT OF MAUSICA/MALONEY

POLLING DIVISION	POLLING STATION	VOTES C	REJECTED BALLOTS	VOTES CAST	ELECTORAL LIST		
NUMBER	ADDRESS	CHARLES, CHRISTOPHER JACKSON I.L.P.	NUMBER AT EACH POLLING STATION	NUMBER AT EACH POLLING STATION	NUMBER OF NAMES ON LIST BY POLLING DIVISION		
1813-02	TOTALS BROUGHT FORWARD MALONEY GOV'T PRIMARY SCHOOL L.P. NO. 54, FLAMINGO BOULEVARD, MALONEY GARDENS.	740 34	354 4	3,518 183	18 0	4,630 221	11,474
	TOTALS	774	358	3,701	18	4,851	11,474

I hereby certify that the foregoing is a Statement of the Poll showing the number of votes cast for each Candidate, and do on this 22nd day of October, 2013 declare STEVEN SAM elected.

JANETTA DE VIGNES
Returning Officer
Electoral District of MAUSICA/MALONEY

ELECTIONS TO THE COUNCIL OF THE TUNAPUNA/PIARCO CORPORATION, 2013 ELECTORAL DISTRICT OF LA FLORISSANTE/CLEAVER

POLLING DIVISION	POLLING STATION	VOTES	CAST FOR EACH CAN	IDIDATE	REJECTED BALLOTS	VOTES CAST	ELECTORAL LIST
NUMBER	ADDRESS	DURITY, KIZZYANN C.O.P.	GARNER, JUDY BETTY-ANN P.N.M.	PIERRE-FRANCIS, LAUREN I.L.P.	NUMBER AT EACH POLLING STATION	NUMBER AT EACH POLLING STATION	NUMBER OF NAMES ON LIST BY POLLING DIVISION
1810-01	ST. FINBAR'S GIRLS' R.C. SCHOOL CONVENT STREET, AROUCA.	69	158	54	0	281	1,276
1810-02	ST. FINBAR'S GIRLS' R.C. SCHOOL CONVENT STREET, AROUCA.	80	116	87	5	288	
1860-01	ST. PIUS AROUCA BOYS' R.C. SCHOOL LP NO. 2, LOPINOT ROAD, AROUCA.	37	152	55	1	245	2,552
1860-02	ST. PIUS AROUCA BOYS' R.C. SCHOOL LP NO. 2, LOPINOT ROAD, AROUCA.	30	145	47	0	222	
1860-03	ST. PIUS AROUCA BOYS' R.C. SCHOOL LP NO. 2, LOPINOT ROAD, AROUCA.	55	145	65	0	265	
1860-04	ST. PIUS AROUCA BOYS' R.C. SCHOOL LP NO. 2, LOPINOT ROAD, AROUCA.	62	144	98	0	304	
	TOTALS CARRIED FORWARD	333	860	406	6	1,605	3,828

ELECTIONS TO THE COUNCIL OF THE TUNAPUNA/PIARCO CORPORATION, 2013 ELECTORAL DISTRICT OF LA FLORISSANTE/CLEAVER

POLLING DIVISION	POLLING STATION	VOTES	VOTES CAST FOR EACH CANDIDATE				ELECTORAL LIST
NUMBER	ADDRESS	DURITY, KIZZYANN C.O.P.	GARNER, JUDY BETTY-ANN P.N.M.	PIERRE-FRANCIS, LAUREN I.L.P.	NUMBER AT EACH POLLING STATION	NUMBER AT EACH POLLING STATION	NUMBER OF NAMES ON LIST BY POLLING DIVISION
	TOTALS BROUGHT FORWARD	333	860	406	6	1,605	3,828
1940-01	ARIMA NORTH SECONDARY SCHOOL ARIMA OLD ROAD, ARIMA.	25	107	46	0	178	925
1940-02	ARIMA NORTH SECONDARY SCHOOL ARIMA OLD ROAD, ARIMA.	38	91	44	0	173	
1941	ARIMA NORTH SECONDARY SCHOOL ARIMA OLD ROAD, ARIMA.	19	234	35	0	288	643
1942-01	D'ABADIE GOV'T PRIMARY SCHOOL LP NO. 557, EASTERN MAIN ROAD, D'ABADIE.	32	86	28	1	147	798
1942-02	D'ABADIE GOV'T PRIMARY SCHOOL LP NO. 557, EASTERN MAIN ROAD, D'ABADIE.	73	88	38	1	200	
1943-01	D'ABADIE GOV'T PRIMARY SCHOOL LP NO. 557, EASTERN MAIN ROAD, D'ABADIE.	15	169	34	1	219	1,057
	TOTALS CARRIED FORWARD	535	1,635	631	9	2,810	7,251

ELECTIONS TO THE COUNCIL OF THE TUNAPUNA/PIARCO CORPORATION, 2013 ELECTORAL DISTRICT OF LA FLORISSANTE/CLEAVER

POLLING DIVISION	POLLING STATION	VOTES	CAST FOR EACH CAN	IDIDATE	REJECTED BALLOTS	VOTES CAST	ELECTORAL LIST
NUMBER	ADDRESS	DURITY, KIZZYANN C.O.P.	GARNER, JUDY BETTY-ANN P.N.M.	PIERRE-FRANCIS, LAUREN I.L.P.	NUMBER AT EACH POLLING STATION	NUMBER AT EACH POLLING STATION	NUMBER OF NAMES ON LIST BY POLLING DIVISION
	TOTALS BROUGHT FORWARD	535	1,635	631	9	2,810	7,251
1943-02	D'ABADIE GOV'T PRIMARY SCHOOL LP NO. 557, EASTERN MAIN ROAD, D'ABADIE.	31	155	40	1	227	
1945-01	ARIMA NORTH SECONDARYSCHOOL ARIMA OLD ROAD, ARIMA.	26	213	54	3	296	3,170
1945-02	ARIMA NORTH SECONDARYSCHOOL ARIMA OLD ROAD, ARIMA.	28	226	43	0	297	
1945-03	ARIMA NORTH SECONDARYSCHOOL ARIMA OLD ROAD, ARIMA.	19	175	56	1	251	
1945-04	ARIMA NORTH SECONDARYSCHOOL ARIMA OLD ROAD, ARIMA.	11	123	33	0	167	
1945-05	ARIMA NORTH SECONDARYSCHOOL ARIMA OLD ROAD, ARIMA.	20	176	31	0	227	
	TOTALS CARRIED FORWARD	670	2,703	888	14	4,275	10,421

ELECTIONS TO THE COUNCIL OF THE TUNAPUNA/PIARCO CORPORATION, 2013 ELECTORAL DISTRICT OF LA FLORISSANTE/CLEAVER

POLLING DIVISION	POLLING STATION	VOTES CAST FOR EACH CANDIDATE			REJECTED BALLOTS	VOTES CAST	ELECTORAL LIST
NUMBER	ADDRESS	DURITY, KIZZYANN C.O.P.	GARNER, JUDY BETTY-ANN P.N.M.	PIERRE-FRANCIS, LAUREN I.L.P.	NUMBER AT EACH POLLING STATION	NUMBER AT EACH POLLING STATION	NUMBER OF NAMES ON LIST BY POLLING DIVISION
	TOTALS BROUGHT FORWARD	670	2,703	888	14	4,275	10,421
*1950-01	ARIMA BOYS' GOV'T PRIMARY SCHOOL KING STREET, ARIMA.	30	281	89	0	400	1,437
1950-02	ARIMA BOYS' GOV'T PRIMARY SCHOOL KING STREET, ARIMA.	17	177	57	1	252	
	TOTALS	717	3,161	1,034	15	4,927	11,858

^{* -} Polling Station where the ballots of Special Electors were intermixed (Rule 93, of the Election (Amendment) Rules, 1986).

I hereby certify that the foregoing is a Statement of the Poll showing the number of votes cast for each Candidate, and do on this 22nd day of October, 2013 declare JUDY BETTY-ANN GARNER elected.

SHAREM BAKSH
Returning Officer
Electoral District of LA FLORISSANTE/CLEAVER

ELECTIONS TO THE COUNCIL OF THE TUNAPUNA/PIARCO CORPORATION, 2013 ELECTORAL DISTRICT OF D'ABADIE/CARAPO

POLLING DIVISION	POLLING STATION	VOTES	CAST FOR EACH CAN	NDIDATE	REJECTED BALLOTS	VOTES CAST	ELECTORAL LIST
NUMBER	ADDRESS	LA GUERRE, DEREK ANTHONY P.N.M.	ROMAIN, DOMINIC KEVON NICHOLAS I.L.P.	ROOPNARINE, J-LYNN C.O.P.	NUMBER AT EACH POLLING STATION	NUMBER AT EACH POLLING STATION	NUMBER OF NAMES ON LIST BY POLLING DIVISION
	TOTALS BROUGHT FORWARD	863	352	297	5	1,517	3,602
1958-01	CARAPO R.C. SCHOOL LP NO. 109, O'MEARA ROAD SOUTH, CARAPO.	40	48	41	0	129	1,021
1958-02	CARAPO R.C. SCHOOL LP NO. 109, O'MEARA ROAD SOUTH, CARAPO.	29	68	62	0	159	
1959	CARAPO R.C. SCHOOL LP NO. 109, O'MEARA ROAD SOUTH, CARAPO.	42	37	37	1	117	426
1960-01	BETHEL WORLD OUTREACH MINISTRIES NO. 1 BETHEL AVENUE, ARIMA.	132	46	21	0	199	1,759
1960-02	BETHEL WORLD OUTREACH MINISTRIES NO. 1 BETHEL AVENUE, ARIMA.	145	48	19	0	212	
1960-03	BETHEL WORLD OUTREACH MINISTRIES NO. 1 BETHEL AVENUE, ARIMA.	131	53	54	0	238	
	TOTALS CARRIED FORWARD	1,382	652	531	6	2,571	6,808

ELECTIONS TO THE COUNCIL OF THE TUNAPUNA/PIARCO CORPORATION, 2013 ELECTORAL DISTRICT OF D'ABADIE/CARAPO

POLLING DIVISION	POLLING STATION	VOTES	CAST FOR EACH CAN	NDIDATE	REJECTED BALLOTS	VOTES CAST	ELECTORAL LIST
NUMBER	ADDRESS	LA GUERRE, DEREK ANTHONY P.N.M.	ROMAIN, DOMINIC KEVON NICHOLAS I.L.P.	ROOPNARINE, J-LYNN C.O.P.	NUMBER AT EACH POLLING STATION	NUMBER AT EACH POLLING STATION	NUMBER OF NAMES ON LIST BY POLLING DIVISION
	TOTALS BROUGHT FORWARD	1,382	652	531	6	2,571	6,808
2048	CARAPO R.C. SCHOOL LP NO. 109, O'MEARA ROAD SOUTH, CARAPO.	65	57	56	1	179	435
2049	CARAPO R.C. SCHOOL LP NO. 109, O'MEARA ROAD SOUTH, CARAPO.	76	71	61	1	209	617
2050-01	CARAPO R.C. SCHOOL LP NO. 109, O'MEARA ROAD SOUTH, CARAPO.	81	70	30	0	181	918
2050-02	CARAPO R.C. SCHOOL LP NO. 109, O'MEARA ROAD SOUTH, CARAPO.	68	66	27	1	162	
2051-01	LA HORQUETTA NORTH GOV'T PRIMARY SCH. LP NO. 1, LADY BIRD AVENUE, LA HORQUETTA.	177	24	6	1	208	891
2051-02	LA HORQUETTA NORTH GOV'T PRIMARY SCH. LP NO. 1, LADY BIRD AVENUE, LA HORQUETTA.	157	28	10	0	195	
	TOTALS CARRIED FORWARD	2,006	968	721	10	3,705	9,669

ELECTIONS TO THE COUNCIL OF THE TUNAPUNA/PIARCO CORPORATION, 2013 ELECTORAL DISTRICT OF D'ABADIE/CARAPO

POLLING DIVISION	POLLING STATION	VOTES	CAST FOR EACH CAN	NDIDATE	REJECTED BALLOTS	VOTES CAST	ELECTORAL LIST
NUMBER	ADDRESS	LA GUERRE, DEREK ANTHONY P.N.M.	ROMAIN, DOMINIC KEVON NICHOLAS I.L.P.	ROOPNARINE, J-LYNN C.O.P.	NUMBER AT EACH POLLING STATION	NUMBER AT EACH POLLING STATION	NUMBER OF NAMES ON LIST BY POLLING DIVISION
	TOTALS BROUGHT FORWARD	2,006	968	721	10	3,705	9,669
*2052	LA HORQUETTA NORTH GOV'T PRIMARY SCH. LP NO. 1, LADY BIRD AVENUE, LA HORQUETTA.	283	30	13	1	327	563
2057-01	LA HORQUETTA NORTH GOV'T PRIMARY SCH. LP NO. 1, LADY BIRD AVENUE, LA HORQUETTA.	153	33	9	0	195	927
2057-02	LA HORQUETTA NORTH GOV'T PRIMARY SCH. LP NO. 1, LADY BIRD AVENUE, LA HORQUETTA.	114	22	8	0	144	
2058-01	LA HORQUETTA REGIONAL COMPLEX MARJORIE PADMORE AVENUE, LA HORQUETTA.	155	35	34	0	224	932
2058-02	LA HORQUETTA REGIONAL COMPLEX MARJORIE PADMORE AVENUE, LA HORQUETTA.	120	27	22	1	170	
	TOTALS	2,831	1,115	807	12	4,765	12,091

^{* -} Polling Station where the ballots of Special Electors were intermixed (Rule 93, of the Election (Amendment) Rules, 1986).

I hereby certify that the foregoing is a Statement of the Poll showing the number of votes cast for each Candidate, and do on this 22nd day of October, 2013 declare DEREK ANTHONY LA GUERRE elected.

SHAREM BAKSH
Returning Officer
Electoral District of D'ABADIE/CARAPO

POLLING

DIVISION

NUMBER

1915

&

1925

1920

1930-01

1930-02

1935

PARIA.

MORNE LA CROIX.

FARIA AVENUE, CALVARY HILL, ARIMA.

HOLY CROSS COLLEGE

POLLING STATION

ADDRESS

BLANCHISSEUSE GOV'T PRIMARY SCHOOL

BLANCHISSEUSE GOV'T PRIMARY SCHOOL

BLANCHISSEUSE GOV'T PRIMARY SCHOOL

MADAMAS ROAD, BRASSO SECO VILLAGE,

MORNE LA CROIX COMMUNITY CENTRE

TOTALS CARRIED FORWARD

L.P. NO. 213, BLANCHISSEUSE ROAD,

L.P. NO. 28, PARIA MAIN ROAD,

L.P. NO. 28, PARIA MAIN ROAD, UPPER VILLAGE BLANCHISSEUSE.

L.P. NO. 28, PARIA MAIN ROAD, UPPER VILLAGE BLANCHISSEUSE.

BRASSO SECO COMMUNITY CENTRE

UPPER VILLAGE BLANCHISSEUSE.

JOHNSON,

HYACINTH

P.N.M.

22

92

22

3

61

200

VOTES CAST FOR EACH CANDIDATE

MARTIN,

SHAWN PHILMORE

I.L.P.

19

63

30

18

73

203

672

1,586

ELECTORAL

LIST

NUMBER OF

NAMES ON LIST

BY

POLLING

DIVISION

REJECTED

BALLOTS

NUMBER

AT EACH

POLLING

STATION

0

0

1

0

0

1

MOOTERAM,

ANDREW

C.O.P.

2

12

4

4

48

70

VOTES

CAST

NUMBER

AT EACH

POLLING

STATION

182

474

ELECTIONS TO THE COUNCIL OF THE TUNAPUNA/PIARCO CORPORATION, 2013 ELECTORAL DISTRICT OF BLANCHISSEUSE/SANTA ROSA

POLLING DIVISION	POLLING STATION	VOTES	CAST FOR EACH CAN	IDIDATE	REJECTED BALLOTS	VOTES CAST	ELECTORAL LIST
NUMBER	ADDRESS	JOHNSON, HYACINTH P.N.M.	MARTIN, SHAWN PHILMORE I.L.P.	MOOTERAM, ANDREW C.O.P.	NUMBER AT EACH POLLING STATION	NUMBER AT EACH POLLING STATION	NUMBER OF NAMES ON LIST BY POLLING DIVISION
	TOTALS BROUGHT FORWARD	200	203	70	1	474	1,586
2082	SANTA ROSA GOV'T PRIMARY SCHOOL SHADDOCK CIRCLE, SANTA ROSA HEIGHTS.	119	44	28	2	193	543
2083	SANTA ROSA GOV'T PRIMARY SCHOOL SHADDOCK CIRCLE, SANTA ROSA HEIGHTS.	159	27	27	2	215	517
2084	SANTA ROSA GOV'T PRIMARY SCHOOL SHADDOCK CIRCLE, SANTA ROSA HEIGHTS.	95	28	35	0	158	376
2087	SANTA ROSA GOV'T PRIMARY SCHOOL SHADDOCK CIRCLE, SANTA ROSA HEIGHTS.	161	44	33	0	238	580
2088	SANTA ROSA GOV'T PRIMARY SCHOOL SHADDOCK CIRCLE, SANTA ROSA HEIGHTS.	200	46	36	1	283	627
2089	SANTA ROSA GOV'T PRIMARY SCHOOL SHADDOCK CIRCLE, SANTA ROSA HEIGHTS.	168	40	43	0	251	665
	TOTALS CARRIED FORWARD	1,102	432	272	6	1,812	4,894

^{* -} Polling Station where the ballots of Special Electors were intermixed (Rule 93, of the Election (Amendment) Rules, 1986).

ELECTIONS TO THE COUNCIL OF THE TUNAPUNA/PIARCO CORPORATION, 2013 ELECTORAL DISTRICT OF BLANCHISSEUSE/SANTA ROSA

POLLING DIVISION	POLLING STATION	VOTES	CAST FOR EACH CAN	IDIDATE	REJECTED BALLOTS	VOTES CAST	ELECTORAL LIST
NUMBER	ADDRESS	JOHNSON, HYACINTH P.N.M.	MARTIN, SHAWN PHILMORE I.L.P.	MOOTERAM, ANDREW C.O.P.	NUMBER AT EACH POLLING STATION	NUMBER AT EACH POLLING STATION	NUMBER OF NAMES ON LIST BY POLLING DIVISION
	TOTALS BROUGHT FORWARD	1,102	432	272	6	1,812	4,894
*2090	SANTA ROSA GOV'T PRIMARY SCHOOL SHADDOCK CIRCLE, SANTA ROSA HEIGHTS.	202	42	39	4	287	510
2092	PINTO ROAD COMMUNITY CENTRE PINTO ROAD, SANTA ROSA HEIGHTS.	131	60	62	0	253	611
2093-01	SANTA ROSA GOV'T PRIMARY SCHOOL SHADDOCK CIRCLE, SANTA ROSA HEIGHTS.	186	63	5	0	254	2,025
2093-02	SANTA ROSA GOV'T PRIMARY SCHOOL SHADDOCK CIRCLE, SANTA ROSA HEIGHTS.	176	56	5	0	237	
2093-03	SANTA ROSA GOV'T PRIMARY SCHOOL SHADDOCK CIRCLE, SANTA ROSA HEIGHTS.	195	43	18	0	256	
2094-01	MT. ZION BAPTIST KINDERGARDEN SCHOOL CORNER PUNNETTE AVE. AND MT. ZION ROAD, MATURITA, ARIMA.	135	56	19	0	210	1,700
	TOTALS CARRIED FORWARD	2,127	752	420	10	3,309	9,740

POLLING DIVISION	POLLING STATION	VOTES CAST FOR EACH CANDIDATE			REJECTED BALLOTS	VOTES CAST	ELECTORAL LIST
NUMBER	ADDRESS	JOHNSON, HYACINTH P.N.M.	MARTIN, SHAWN PHILMORE I.L.P.	MOOTERAM, ANDREW C.O.P.	NUMBER AT EACH POLLING STATION	NUMBER AT EACH POLLING STATION	NUMBER OF NAMES ON LIST BY POLLING DIVISION
	TOTALS BROUGHT FORWARD	2,127	752	420	10	3,309	9,740
2094-02	MT. ZION BAPTIST KINDERGARDEN SCHOOL CORNER PUNNETTE AVE. AND MT. ZION ROAD, MATURITA, ARIMA.	113	43	14	0	170	
2094-03	MT. ZION BAPTIST KINDERGARDEN SCHOOL CORNER PUNNETTE AVE. AND MT. ZION ROAD, MATURITA, ARIMA.	90	35	38	0	163	
2095-01	PINTO ROAD COMMUNITY CENTRE PINTO ROAD, ARIMA.	148	54	22	0	224	1,246
2095-02	PINTO ROAD COMMUNITY CENTRE PINTO ROAD, ARIMA.	101	78	36	1	216	
2097-01	ARIMA CENTENARY GOV'T PRIMARY SCHOOL EL CARMEN STREET, ARIMA.	52	42	10	1	105	907
	TOTALS	2,631	1,004	540	12	4,187	11,893

POLLING DIVISION	POLLING STATION	VOTES CAST FOR EACH CANDIDATE			REJECTED BALLOTS	VOTES CAST	ELECTORAL LIST
NUMBER	ADDRESS	JOHNSON, HYACINTH P.N.M.	MARTIN, SHAWN PHILMORE I.L.P.	MOOTERAM, ANDREW C.O.P.	NUMBER AT EACH POLLING STATION	NUMBER AT EACH POLLING STATION	NUMBER OF NAMES ON LIST BY POLLING DIVISION
2097-02	TOTALS BROUGHT FORWARD ARIMA CENTENARY GOV'T PRIMARY SCHOOL EL CARMEN STREET, ARIMA.	2,631 59	1,004 39	540 16	12 1	4,187 115	11,893
	TOTALS	2,690	1,043	556	13	4,302	11,893

I hereby certify that the foregoing is a Statement of the Poll showing the number of votes cast for each Candidate, and do on this 22nd day of October, 2013 declare HYACINTH JOHNSON elected.

ARJOON SEEBARANSINGH
Returning Officer
Electoral District of BLANCHISSEUSE/SANTA ROSA

POLLING DIVISION	POLLING STATION	VOTES C	CAST FOR EACH CAN	NDIDATE	REJECTED BALLOTS	VOTES CAST	ELECTORAL LIST
NUMBER	ADDRESS	FARRIER-ANDREWS, MARCIA SUZANNE I.L.P.	HOLDER DE SILVA, BERTIE ADRIAN C.O.P.	ROBINSON, KWASI P.N.M.	NUMBER AT EACH POLLING STATION	NUMBER AT EACH POLLING STATION	NUMBER OF NAMES ON LIST BY POLLING DIVISION
2053-01	LA HORQUETTA NORTH GOV'T PRIMARY SCH. L.P. NO. 1, LADY BIRD AVENUE, LA HORQUETTA.	24	15	123	0	162	859
2053-02	LA HORQUETTA NORTH GOV'T PRIMARY SCH. L.P. NO. 1, LADY BIRD AVENUE, LA HORQUETTA.	20	24	131	0	175	
2054-01	LA HORQUETTA NORTH GOV'T PRIMARY SCH. L.P. NO. 1, LADY BIRD AVENUE, LA HORQUETTA.	35	12	213	0	260	1,256
2054-02	LA HORQUETTA NORTH GOV'T PRIMARY SCH. L.P. NO. 1, LADY BIRD AVENUE, LA HORQUETTA.	33	10	177	0	220	
2059-01	LA HORQUETTA SOUTH GOV'T PRIMARY SCH. L.P. NO. 54, GLADIOLUS CRESCENT, LA HORQUETTA.	25	10	219	1	255	1,169
2059-02	LA HORQUETTA SOUTH GOV'T PRIMARY SCH. L.P. NO. 54, GLADIOLUS CRESCENT, LA HORQUETTA.	24	8	188	0	220	
	TOTALS CARRIED FORWARD	161	79	1,051	1	1,292	3,284

POLLING DIVISION	POLLING STATION	VOTES C	VOTES CAST FOR EACH CANDIDATE			VOTES CAST	ELECTORAL LIST
NUMBER	ADDRESS	FARRIER-ANDREWS, MARCIA SUZANNE I.L.P.	HOLDER DE SILVA, BERTIE ADRIAN C.O.P.	ROBINSON, KWASI P.N.M.	NUMBER AT EACH POLLING STATION	NUMBER AT EACH POLLING STATION	NUMBER OF NAMES ON LIST BY POLLING DIVISION
	TOTALS BROUGHT FORWARD	161	79	1,051	1	1,292	3,284
2061-01	LA HORQUETTA SOUTH GOV'T PRIMARY SCH. L.P. NO. 54, GLADIOLUS CRESCENT, LA HORQUETTA.	24	1	180	0	205	917
2061-02	LA HORQUETTA SOUTH GOV'T PRIMARY SCH. L.P. NO. 54, GLADIOLUS CRESCENT, LA HORQUETTA.	11	3	156	1	171	
2062-01	LA HORQUETTA REGIONAL COMPLEX MARJORIE PADMORE AVENUE, LA HORQUETTA.	15	6	141	0	162	851
2062-02	LA HORQUETTA REGIONAL COMPLEX MARJORIE PADMORE AVENUE, LA HORQUETTA.	26	8	159	0	193	
2063-01	LA HORQUETTA R.C. CHURCH - PARISH HALL URIAH BUZZ BUTLER AVENUE, PHASE III, LA HORQUETTA.	11	1	183	0	195	875
2063-02	LA HORQUETTA R.C. CHURCH - PARISH HALL URIAH BUZZ BUTLER AVENUE, PHASE III, LA HORQUETTA.	13	9	223	1	246	
	TOTALS CARRIED FORWARD	261	107	2,093	3	2,464	5,927

POLLING DIVISION	POLLING STATION	VOTES C	VOTES CAST FOR EACH CANDIDATE			VOTES CAST	ELECTORAL LIST
NUMBER	ADDRESS	FARRIER-ANDREWS, MARCIA SUZANNE I.L.P.	HOLDER DE SILVA, BERTIE ADRIAN C.O.P.	ROBINSON, KWASI P.N.M.	NUMBER AT EACH POLLING STATION	NUMBER AT EACH POLLING STATION	NUMBER OF NAMES ON LIST BY POLLING DIVISION
	TOTALS BROUGHT FORWARD	261	107	2,093	3	2,464	5,927
2064-01	LA HORQUETTA R.C. CHURCH - PARISH HALL URIAH BUZZ BUTLER AVENUE, PHASE III, LA HORQUETTA.	27	8	162	0	197	940
2064-02	LA HORQUETTA R.C. CHURCH - PARISH HALL URIAH BUZZ BUTLER AVENUE, PHASE III, LA HORQUETTA.	21	1	143	0	165	
2066-01	LA HORQUETTA R.C. CHURCH - PARISH HALL URIAH BUZZ BUTLER AVENUE, PHASE III, LA HORQUETTA.	19	20	198	0	237	765
*2066-02	LA HORQUETTA R.C. CHURCH - PARISH HALL URIAH BUZZ BUTLER AVENUE, PHASE III, LA HORQUETTA.	17	12	119	0	148	
2085-01	WALLERFIELD EXTENSION SERVICES BUILDING AMAZON ROAD, WALLERFIELD.	72	38	92	0	202	2,563
2085-02	WALLERFIELD EXTENSION SERVICES BUILDING AMAZON ROAD, WALLERFIELD.	94	40	72	0	206	
	TOTALS CARRIED FORWARD	511	226	2,879	3	3,619	10,195

^{* -} Polling Station where the ballots of Special Electors were intermixed (Rule 93, of the Election (Amendment) Rules, 1986).

POLLING DIVISION	POLLING STATION	VOTES C	CAST FOR EACH CAN	IDIDATE	REJECTED BALLOTS	VOTES CAST	ELECTORAL LIST
NUMBER	ADDRESS	FARRIER-ANDREWS, MARCIA SUZANNE I.L.P.	HOLDER DE SILVA, BERTIE ADRIAN C.O.P.	ROBINSON, KWASI P.N.M.	NUMBER AT EACH POLLING STATION	NUMBER AT EACH POLLING STATION	NUMBER OF NAMES ON LIST BY POLLING DIVISION
	TOTALS BROUGHT FORWARD	511	226	2,879	3	3,619	10,195
2085-03	WALLERFIELD EXTENSION SERVICES BUILDING AMAZON ROAD, WALLERFIELD.	58	33	74	0	165	
2085-04	WALLERFIELD EXTENSION SERVICES BUILDING AMAZON ROAD, WALLERFIELD.	73	77	71	0	221	
2086-01	WALLERFIELD EXTENSION SERVICES BUILDING AMAZON ROAD, WALLERFIELD.	49	18	71	1	139	1,113
2086-02	WALLERFIELD EXTENSION SERVICES BUILDING AMAZON ROAD, WALLERFIELD.	74	42	48	2	166	
2098	ARIPO R.C. PRIMARY SCHOOL ARIPO ROAD, ARIPO VILLAGE.	39	15	89	3	146	620
	TOTALS	804	411	3,232	9	4,456	11,928

I hereby certify that the foregoing is a Statement of the Poll showing the number of votes cast for each Candidate, and do on this 22nd day of October, 2013 declare KWASI ROBINSON elected.

ARJOON SEEBARANSINGH
Returning Officer
Electoral District of WALLERFIELD/LA HORQUETTA

ELECTIONS TO THE COUNCIL OF THE SANGRE GRANDE CORPORATION, 2013 ELECTORAL DISTRICT OF TOCO/FISHING POND

POLLING DIVISION	POLLING STATION	VOTES	CAST FOR EACH CAN	DIDATE	REJECTED BALLOTS	VOTES CAST	ELECTORAL LIST
NUMBER	ADDRESS	GLAUD, AVIN U.N.C.	LINCOLN, GLENROY LEARIE I.L.P.	RONDON, MARTIN P.N.M.	NUMBER AT EACH POLLING STATION	NUMBER AT EACH POLLING STATION	NUMBER OF NAMES ON LIST BY POLLING DIVISION
2110	MATELOT R.C. SCHOOL MATELOT.	88	18	55	1	162	364
2115	GRAND RIVERE ANGLICAN SCHOOL THOMAS STREET, GRAND RIVERE.	11	61	38	0	110	277
2120	MONTE VIDEO GOVERNMENT SCHOOL COX STREET, MONTE VIDEO.	9	6	16	0	31	101
2125	CUMANA R.C. SCHOOL TOCO MAIN ROAD, CUMANA.	20	10	165	2	197	559
2130	SAN SOUCI R.C. SCHOOL GEORGE STREET, SAN SOUCI.	24	40	96	0	160	523
2135	L'ANSE NOIR MORAVIAN SCHOOL L'ANSE NOIR TOCO.	19	17	102	0	138	363
	TOTALS CARRIED FORWARD	171	152	472	3	798	2,187

ELECTIONS TO THE COUNCIL OF THE SANGRE GRANDE CORPORATION, 2013 ELECTORAL DISTRICT OF TOCO/FISHING POND

POLLING DIVISION	POLLING STATION	VOTES	CAST FOR EACH CAN	DIDATE	REJECTED BALLOTS	VOTES CAST	ELECTORAL LIST
NUMBER	ADDRESS	GLAUD, AVIN U.N.C.	LINCOLN, GLENROY LEARIE I.L.P.	RONDON, MARTIN P.N.M.	NUMBER AT EACH POLLING STATION	NUMBER AT EACH POLLING STATION	NUMBER OF NAMES ON LIST BY POLLING DIVISION
	TOTALS BROUGHT FORWARD	171	152	472	3	798	2,187
2140	TOCO SECONDARY SCHOOL GALERA ROAD, TOCO.	25	9	179	0	213	650
2145	TOCO SECONDARY SCHOOL GALERA ROAD, TOCO.	18	14	187	0	219	711
2150	CUMANA R.C. SCHOOL TOCO MAIN ROAD, CUMANA.	39	11	124	0	174	368
2155	RAMPANALGAS R.C. SCHOOL TOCO MAIN ROAD, RAMPANALGAS.	21	41	72	0	134	422
*2160	SALYBIA GOVERNMENT SCHOOL TOCO MAIN ROAD, SALYBIA.	8	22	107	0	137	213
2165	MATURA SECONDARY SCHOOL TOCO MAIN ROAD, MATURA.	21	33	98	0	152	515
	TOTALS	303	282	1,239	3	1,827	5,066

^{* -} Polling Station where the ballots of Special Electors were intermixed (Rule 93, of the Election (Amendment) Rules, 1986).

ELECTIONS TO THE COUNCIL OF THE SANGRE GRANDE CORPORATION, 2013 ELECTORAL DISTRICT OF TOCO/FISHING POND

POLLING DIVISION	POLLING STATION	VOTES CAST FOR EACH CANDIDATE			REJECTED BALLOTS	VOTES CAST	ELECTORAL LIST
NUMBER	ADDRESS	GLAUD, AVIN U.N.C.	LINCOLN, GLENROY LEARIE I.L.P.	RONDON, MARTIN P.N.M.	NUMBER AT EACH POLLING STATION	NUMBER AT EACH POLLING STATION	NUMBER OF NAMES ON LIST BY POLLING DIVISION
	TOTALS BROUGHT FORWARD	303	282	1,239	3	1,827	5,066
2170	MATURA SECONDARY SCHOOL TOCO MAIN ROAD, MATURA.	32	44	116	1	193	638
2260-01	FISHING POND PRESBYTERIAN SCHOOL 51/2 MM FISHING POND ROAD.	95	54	42	2	193	826
2260-02	FISHING POND PRESBYTERIAN SCHOOL 51/2 MM FISHING POND ROAD.	109	37	24	0	170	,
	TOTALS	539	417	1,421	6	2,383	6,530

I hereby certify that the foregoing is a Statement of the Poll showing the number of votes cast for each Candidate, and do on this 22nd day of October, 2013 declare MARTIN RONDON elected.

ANDY PAUL
Returning Officer
Electoral District of TOCO/FISHING POND

ELECTIONS TO THE COUNCIL OF THE SANGRE GRANDE CORPORATION, 2013 ELECTORAL DISTRICT OF VALENCIA

POLLING DIVISION	POLLING STATION	VOTES	VOTES CAST FOR EACH CANDIDATE			VOTES CAST	ELECTORAL LIST
NUMBER	ADDRESS	DE SILVA, SHANE I.L.P.	FRANCOIS, ANDREW MARK U.N.C.	GILL, SIMONE TURNYKA P.N.M.	NUMBER AT EACH POLLING STATION	NUMBER AT EACH POLLING STATION	NUMBER OF NAMES ON LIST BY POLLING DIVISION
2100-01	VALENCIA GOV'T R.C. PRIMARY SCHOOL LP NO. 1, FLAMBOYANT CRESCENT, VALENCIA.	82	46	147	0	275	1,830
2100-02	VALENCIA GOV'T R.C. PRIMARY SCHOOL LP NO. 1, FLAMBOYANT CRESCENT, VALENCIA.	95	32	160	1	288	
2100-03	VALENCIA GOV'T R.C. PRIMARY SCHOOL LP NO. 1, FLAMBOYANT CRESCENT, VALENCIA.	66	22	109	59	256	·
*2101-01	VALENCIA GOV'T R.C. PRIMARY SCHOOL LP NO. 1, FLAMBOYANT CRESCENT, VALENCIA.	126	21	145	0	292	1,701
2101-02	VALENCIA GOV'T R.C. PRIMARY SCHOOL LP NO. 1, FLAMBOYANT CRESCENT, VALENCIA.	118	41	98	1	258	
2101-03	VALENCIA GOV'T R.C. PRIMARY SCHOOL LP NO. 1, FLAMBOYANT CRESCENT, VALENCIA.	81	34	83	0	198	
	TOTALS CARRIED FORWARD	568	196	742	61	1,567	3,531

^{* -} Polling Station where the ballots of Special Electors were intermixed (Rule 93, of the Election (Amendment) Rules, 1986).

ELECTIONS TO THE COUNCIL OF THE SANGRE GRANDE CORPORATION, 2013 ELECTORAL DISTRICT OF VALENCIA

POLLING DIVISION	POLLING STATION	VOTES	CAST FOR EACH CAN	REJECTED BALLOTS	VOTES CAST	ELECTORAL LIST	
NUMBER	ADDRESS	DE SILVA, SHANE I.L.P.	FRANCOIS, ANDREW MARK U.N.C.	GILL, SIMONE TURNYKA P.N.M.	NUMBER AT EACH POLLING STATION	NUMBER AT EACH POLLING STATION	NUMBER OF NAMES ON LIST BY POLLING DIVISION
	TOTALS BROUGHT FORWARD	568	196	742	61	1,567	3,531
2105	CUMACA R.C. PRIMARY SCHOOL CUMACA VILLAGE, CUMACA.	17	3	4	0	24	68
2185-01	VALENCIA SOUTH GOV'T. PRIMARY SCH. ALEXANDER STREET, VALENCIA.	73	31	91	0	195	3,982
2185-02	VALENCIA SOUTH GOV'T. PRIMARY SCH. ALEXANDER STREET, VALENCIA.	73	35	121	0	229	
2185-03	VALENCIA SOUTH GOV'T. PRIMARY SCH. ALEXANDER STREET, VALENCIA.	86	34	110	0	230	
2185-04	VALENCIA SOUTH GOV'T. PRIMARY SCH. ALEXANDER STREET, VALENCIA.	87	51	99	0	237	
2185-05	VALENCIA SOUTH GOV'T. PRIMARY SCH. ALEXANDER STREET, VALENCIA.	63	54	95	5	217	
	TOTALS	967	404	1,262	66	2,699	7,581

POLLING DIVISION	POLLING STATION	VOTES CAST FOR EACH CANDIDATE			REJECTED BALLOTS	VOTES CAST	ELECTORAL LIST
NUMBER	ADDRESS	DE SILVA, SHANE I.L.P.	FRANCOIS, ANDREW MARK U.N.C.	GILL, SIMONE TURNYKA P.N.M.	NUMBER AT EACH POLLING STATION	NUMBER OF NAMES ON LIST BY POLLING DIVISION	
2185-06	TOTALS BROUGHT FORWARD VALENCIA SOUTH GOV'T. PRIMARY SCH. ALEXANDER STREET, VALENCIA.	967 95	404 65	1,262 137	66 1	2,699 298	7,581
	TOTALS	1,062	469	1,399	67	2,997	7,581

I hereby certify that the foregoing is a Statement of the Poll showing the number of votes cast for each Candidate, and do on this 22nd day of October, 2013 declare SIMONE TURNYKA GILL elected.

ANDY PAUL Returning Officer Electoral District of VALENCIA

ELECTIONS TO THE COUNCIL OF THE SANGRE GRANDE CORPORATION, 2013 ELECTORAL DISTRICT OF MANZANILLA

POLLING DIVISION	POLLING STATION	VOTES	CAST FOR EACH CAN	DIDATE	REJECTED BALLOTS	VOTES CAST	ELECTORAL LIST
NUMBER	ADDRESS	LOCHAN, BHARATH BARRY P.N.M.	PHILLIP, KENWYN CLYDE I.L.P.	SOODEEN, ANNAND U.N.C.	NUMBER AT EACH POLLING STATION	NUMBER AT EACH POLLING STATION	NUMBER OF NAMES ON LIST BY POLLING DIVISION
2265	FISHING POND PRESBYTERIAN SCHOOL 5 1/2 MM, FISHING POND ROAD.	79	26	61	0	166	321
2270	SANGRE CHIQUITO PRESBYTERIAN SCHOOL EASTERN MAIN ROAD, MANZANILLA.	29	33	57	1	120	270
2275	SANGRE CHIQUITO PRESBYTERIAN SCHOOL EASTERN MAIN ROAD, SANGRE CHIQUITO.	59	44	78	2	183	361
2315	GROVESNOR PRESBYTERIAN SCHOOL 2 1/2 MM, CUNAPO SOUTHERN ROAD, COALMINE.	70	92	101	1	264	575
*2316	UPPER SANGRE GRANDE R. C. SCHOOL CEMETERY ROAD NO. 2, SANGRE GRANDE.	150	89	80	1	320	553
2320	SANGRE CHIQUITO PRESBYTERIAN SCHOOL EASTERN MAIN ROAD, SANGRE CHIQUITO.	72	57	139	0	268	573
	TOTALS CARRIED FORWARD	459	341	516	5	1,321	2,653

^{* -} Polling Station where the ballots of Special Electors were intermixed (Rule 93, of the Election (Amendment) Rules, 1986).

ELECTIONS TO THE COUNCIL OF THE SANGRE GRANDE CORPORATION, 2013 ELECTORAL DISTRICT OF MANZANILLA

POLLING DIVISION	POLLING STATION	VOTES	CAST FOR EACH CAN	DIDATE	REJECTED BALLOTS	VOTES CAST	ELECTORAL LIST
NUMBER	ADDRESS	LOCHAN, BHARATH BARRY P.N.M.	PHILLIP, KENWYN CLYDE I.L.P.	SOODEEN, ANNAND U.N.C.	NUMBER AT EACH POLLING STATION	NUMBER AT EACH POLLING STATION	NUMBER OF NAMES ON LIST BY POLLING DIVISION
	TOTALS BROUGHT FORWARD	459	341	516	5	1,321	2,653
2321	SANGRE CHIQUITO PRESBYTERIAN SCHOOL EASTERN MAIN ROAD, SANGRE CHIQUITO.	88	70	136	0	294	596
2325	MANZANILLA SECONDARY SCHOOL CEDAR HILL TRACE, MANZANILLA.	72	50	24	1	147	364
2330	MANZANILLA SECONDARY SCHOOL CEDAR HILL TRACE, MANZANILLA.	72	22	26	1	121	220
2335	NORTH MANZANILLA GOV'T SCHOOL NORTH MANZANILLA ROAD, MANZANILLA.	93	32	4	1	130	286
2340	MANZANILLA SECONDARY SCHOOL CEDAR HILL TRACE, MANZANILLA.	221	48	19	0	288	511
2345-01	PLUM ROAD PRESBYTERIAN PRIMARY SCH. PLUM ROAD, MANZANILLA.	47	87	88	3	225	905
	TOTALS CARRIED FORWARD	1,052	650	813	11	2,526	5,535

ELECTIONS TO THE COUNCIL OF THE SANGRE GRANDE CORPORATION, 2013 ELECTORAL DISTRICT OF MANZANILLA

POLLING DIVISION	POLLING STATION	VOTES CAST FOR EACH CANDIDATE			REJECTED BALLOTS	VOTES CAST	ELECTORAL LIST
NUMBER	ADDRESS	LOCHAN, BHARATH BARRY P.N.M.	PHILLIP, KENWYN CLYDE I.L.P.	SOODEEN, ANNAND U.N.C.	NUMBER AT EACH POLLING STATION	NUMBER AT EACH POLLING STATION	NUMBER OF NAMES ON LIST BY POLLING DIVISION
	TOTALS BROUGHT FORWARD	1,052	650	813	11	2,526	5,535
2345-02	PLUM ROAD PRESBYTERIAN PRIMARY SCH. PLUM ROAD, MANZANILLA.	35	76	163	3	277	
2350	MANZANILLA COMMUNITY CENTRE EASTERN MAIN ROAD, MANZANILLA.	92	142	124	2	360	642
	TOTALS CARRIED FORWARD	1,179	868	1,100	16	3,163	6,177

I hereby certify that the foregoing is a Statement of the Poll showing the number of votes cast for each Candidate, and do on this 22nd day of October, 2013 declare BHARATH BARRY LOCHAN elected.

DAVID WARNER
Returning Officer
Electoral District of MANZANILLA

ELECTIONS TO THE COUNCIL OF THE SANGRE GRANDE CORPORATION, 2013 ELECTORAL DISTRICT OF SANGRE GRANDE SOUTH

POLLING DIVISION	POLLING STATION	VOTES	CAST FOR EACH CAN	DIDATE	REJECTED BALLOTS	VOTES CAST	ELECTORAL LIST
NUMBER	ADDRESS	ALI, AZIM P.N.M.	HARRIS, PATRICIA DEBBIE ANN U.N.C.	SUEPAUL, KENRICK A. I.L.P.	NUMBER AT EACH POLLING STATION	NUMBER AT EACH POLLING STATION	NUMBER OF NAMES ON LIST BY POLLING DIVISION
*2290	CUNAPO (ST. FRANCIS) R.C. PRIMARY SCH. BRIERLEY STREET, SANGRE GRANDE.	124	119	99	2	344	608
2295	GUAICO PRESBYTERIAN SCHOOL EASTERN MAIN ROAD, GUAICO.	87	137	97	1	322	619
2296	GUAICO PRESBYTERIAN SCHOOL EASTERN MAIN ROAD, GUAICO.	84	49	58	0	191	446
2297	GUAICO PRESBYTERIAN SCHOOL EASTERN MAIN ROAD, GUAICO.	98	120	67	0	285	603
2300-01	GROVESNOR PRESBYTERIAN SCHOOL 2 1/2 MM, CUNAPO SOUTHERN ROAD, COALMINE.	41	67	85	0	193	795
2300-02	GROVESNOR PRESBYTERIAN SCHOOL 2 1/2 MM, CUNAPO SOUTHERN ROAD, COALMINE.	48	59	78	3	188	
	TOTALS CARRIED FORWARD	482	551	484	6	1,523	3,071

^{* -} Polling Station where the ballots of Special Electors were intermixed (Rule 93, of the Election (Amendment) Rules, 1986).

ELECTIONS TO THE COUNCIL OF THE SANGRE GRANDE CORPORATION, 2013 ELECTORAL DISTRICT OF SANGRE GRANDE SOUTH

POLLING DIVISION	POLLING STATION	VOTES	REJECTED BALLOTS	VOTES CAST	ELECTORAL LIST		
NUMBER	ADDRESS	ALI, AZIM P.N.M.	HARRIS, PATRICIA DEBBIE ANN U.N.C.	SUEPAUL, KENRICK A. I.L.P.	NUMBER AT EACH POLLING STATION	NUMBER AT EACH POLLING STATION	NUMBER OF NAMES ON LIST BY POLLING DIVISION
	TOTALS BROUGHT FORWARD	907	1,117	999	14	3,037	6,731
2310-03	GROVESNOR PRESBYTERIAN SCHOOL 2 1/2 MM, CUNAPO SOUTHERN ROAD, COALMINE.	69	86	115	1	271	
2365	JUBILEE PRESBYTERIAN SCHOOL JUBILEE STREET, GUAICO, TAMANA.	27	26	7	0	60	132
	TOTALS	1,003	1,229	1,121	15	3,368	6,863

I hereby certify that the foregoing is a Statement of the Poll showing the number of votes cast for each Candidate, and do on this 22nd day of October, 2013 declare PATRICIA DEBBIE ANN HARRIS elected.

DAVID WARNER
Returning Officer
Electoral District of SANGRE GRANDE SOUTH

ELECTIONS TO THE COUNCIL OF THE SANGRE GRANDE CORPORATION, 2013 ELECTORAL DISTRICT OF VEGA DE OROPOUCHE

POLLING DIVISION	POLLING STATION	VOTES	CAST FOR EACH CAN	REJECTED BALLOTS	VOTES CAST	ELECTORAL LIST	
NUMBER	ADDRESS	DIAZ-THOMAS, MICHELLE I.L.P.	LAKHAN, RAVI U.N.C.	RAMPERSAD, DARYL P.N.M.	NUMBER AT EACH POLLING STATION	NUMBER AT EACH POLLING STATION	NUMBER OF NAMES ON LIST BY POLLING DIVISION
2175-01	NORTH OROPOUCHE R. C. SCHOOL TOCO ROAD, VEGA DE OROPOUCHE.	142	75	52	0	269	1,514
*2175-02	NORTH OROPOUCHE RC SCHOOL TOCO ROAD, VEGA DE OROPOUCHE.	154	89	75	1	319	
2175-03	NORTH OROPOUCHE RC SCHOOL TOCO ROAD, VEGA DE OROPOUCHE.	81	122	32	0	235	
2250	SANGRE GRANDE GOV'T PRIMARY SCHOOL OROPOUCHE ROAD, SANGRE GRANDE.	61	93	70	1	225	516
2251	SANGRE GRANDE GOV'T PRIMARY SCHOOL OROPOUCHE ROAD, SANGRE GRANDE.	73	145	101	1	320	663
2252	SANGRE GRANDE GOV'T PRIMARY SCHOOL OROPOUCHE ROAD, SANGRE GRANDE.	49	80	75	0	204	500
	TOTALS CARRIED FORWARD	560	604	405	3	1,572	3,193

^{* -} Polling Station where the ballots of Special Electors were intermixed (Rule 93, of the Election (Amendment) Rules, 1986).

POLLING DIVISION	POLLING STATION	VOTES	CAST FOR EACH CAN	REJECTED BALLOTS	VOTES CAST	ELECTORAL LIST	
NUMBER	ADDRESS	DIAZ-THOMAS, MICHELLE I.L.P.	LAKHAN, RAVI U.N.C.	RAMPERSAD, DARYL P.N.M.	NUMBER AT EACH POLLING STATION	NUMBER AT EACH POLLING STATION	NUMBER OF NAMES ON LIST BY POLLING DIVISION
	TOTALS BROUGHT FORWARD	560	604	405	3	1,572	3,193
2255-01	NORTH OROPOUCHE GOV'T PRIMARY SCHOOL 2, RILEY LAND SETTLEMENT ROAD, NORTH OROPOUCHE VILLAGE.	61	118	49	0	228	879
2255-02	NORTH OROPOUCHE GOV'T PRIMARY SCHOOL 2, RILEY LAND SETTLEMENT ROAD, NORTH OROPOUCHE VILLAGE.	46	123	36	2	207	
2280	ST. ANDREWS COMMUNITY REGIONAL LIFE CENTRE/SERVOL EASTERN MAIN ROAD, UPPER SANGRE GRANDE.	39	19	101	3	162	372
2281	SANGRE GRANDE GOV'T PRIMARY SCHOOL OROPOUCHE ROAD, SANGRE GRANDE.	35	72	93	0	200	476
2282	SANGRE CHIQUITO PRESBYTERIAN SCHOOL EASTERN MAIN ROAD, SANGRE CHIQUITO.	51	134	104	1	290	602
2285-01	UPPER SANGRE GRANDE R.C. SCHOOL, CEMETERY ROAD NO. 2, SANGRE GRANDE.	39	31	81	1	152	841
	TOTALS	831	1,101	869	10	2,811	6,363

ELECTIONS TO THE COUNCIL OF THE SANGRE GRANDE CORPORATION, 2013 ELECTORAL DISTRICT OF VEGA DE OROPOUCHE

POLLING DIVISION	POLLING STATION	VOTES	REJECTED BALLOTS	VOTES CAST	ELECTORAL LIST		
NUMBER	ADDRESS	DIAZ-THOMAS, MICHELLE I.L.P.	LAKHAN, RAVI U.N.C.	RAMPERSAD, DARYL P.N.M.	NUMBER AT EACH POLLING STATION	NUMBER AT EACH POLLING STATION	NUMBER OF NAMES ON LIST BY POLLING DIVISION
	TOTALS BROUGHT FORWARD	831	1,101	869	10	2,811	6,363
2285-02	UPPER SANGRE GRANDE R.C. SCHOOL, CEMETERY ROAD NO. 2, SANGRE GRANDE.	45	37	91	2	175	
2286	ST. ANDREWS COMMUNITY REGIONAL LIFE CENTRE/SERVOL EASTERN MAIN ROAD, UPPER SANGRE GRANDE.	35	30	15	0	80	181
	TOTALS	911	1,168	975	12	3,066	6,544

I hereby certify that the foregoing is a Statement of the Poll showing the number of votes cast for each Candidate, and do on this 22nd day of October, 2013 declare RAVI LAKHAN elected.

DAVID WARNER
Returning Officer
Electoral District of VEGA DE OROPOUCHE

ELECTIONS TO THE COUNCIL OF THE SANGRE GRANDE CORPORATION, 2013 ELECTORAL DISTRICT OF SANGRE GRANDE NORTHWEST

POLLING DIVISION	POLLING STATION	VOTES	CAST FOR EACH CAN	DIDATE	REJECTED BALLOTS	VOTES CAST	ELECTORAL LIST
NUMBER	ADDRESS	LUCES, QUINCY DAMIAN I.L.P.	MARAJ, DYANAN U.N.C.	THOMAS, ALICIA P.N.M.	NUMBER AT EACH POLLING STATION	NUMBER AT EACH POLLING STATION	NUMBER OF NAMES ON LIST BY POLLING DIVISION
2205	GUAICO GOV'T PRIMARY SCHOOL EASTERN MAIN ROAD, TURURE.	54	28	75	2	159	503
2206	GUAICO GOV'T PRIMARY SCHOOL EASTERN MAIN ROAD, TURURE.	77	27	129	1	234	520
2207	GUAICO GOV'T PRIMARY SCHOOL EASTERN MAIN ROAD, TURURE.	59	42	165	2	268	669
2208	GUAICO GOV'T PRIMARY SCHOOL EASTERN MAIN ROAD, TURURE.	71	76	89	0	236	581
2210	GUAICO GOV'T PRIMARY SCHOOL EASTERN MAIN ROAD, GUAICO.	43	79	65	2	189	392
2211	SANGRE GRANDE HINDU SCHOOL ROUSSEAU STREET, SANGRE GRANDE.	46	65	74	0	185	407
	TOTALS CARRIED FORWARD	350	317	597	7	1,271	3,072

ELECTIONS TO THE COUNCIL OF THE SANGRE GRANDE CORPORATION, 2013 ELECTORAL DISTRICT OF SANGRE GRANDE NORTHWEST

POLLING DIVISION	POLLING STATION	VOTES	CAST FOR EACH CAN	IDIDATE	REJECTED BALLOTS	VOTES CAST	ELECTORAL LIST
NUMBER	ADDRESS	LUCES, QUINCY DAMIAN I.L.P.	MARAJ, DYANAN U.N.C.	THOMAS, ALICIA P.N.M.	NUMBER AT EACH POLLING STATION	NUMBER AT EACH POLLING STATION	NUMBER OF NAMES ON LIST BY POLLING DIVISION
	TOTALS BROUGHT FORWARD	350	317	597	7	1,271	3,072
2212	SANGRE GRANDE HINDU SCHOOL ROUSSEAU STREET, SANGRE GRANDE.	79	102	60	1	242	502
2214-01	SANGRE GRANDE S.D.A. PRIMARY SCH. OJOE ROAD, SANGRE GRANDE.	54	51	71	1	177	870
2214-02	SANGRE GRANDE S.D.A. PRIMARY SCH. OJOE ROAD, SANGRE GRANDE.	59	79	65	0	203	
2215	SANGRE GRANDE S.D.A. PRIMARY SCHOOL OJOE ROAD, SANGRE GRANDE.	79	63	93	0	235	454
2216	SANGRE GRANDE HINDU SCHOOL ROUSEAU STREET, SANGRE GRANDE.	58	122	97	1	278	571
2220	SANGRE GRANDE CIVIC CENTRE SUKRAM STREET, SANGRE GRANDE.	84	99	71	0	254	546
	TOTALS	763	833	1,054	10	2,660	6,015

ELECTIONS TO THE COUNCIL OF THE SANGRE GRANDE CORPORATION, 2013 ELECTORAL DISTRICT OF SANGRE GRANDE NORTHWEST

POLLING DIVISION	POLLING STATION	VOTES	REJECTED BALLOTS	VOTES CAST	ELECTORAL LIST		
NUMBER	ADDRESS	LUCES, QUINCY DAMIAN I.L.P.	MARAJ, DYANAN U.N.C.	NUMBER AT EACH POLLING STATION	NUMBER AT EACH POLLING STATION	NUMBER OF NAMES ON LIST BY POLLING DIVISION	
*2225	TOTALS BROUGHT FORWARD CUNAPO (ST. FRANCIS) R.C. PRIMARY SCH. BRIERLEY STREET, SANGRE GRANDE.	763 50	833 92	1,054 105	10 0	2,660 247	6,015 495
	TOTALS	813	925	1,159	10	2,907	6,510

^{* -} Polling Station where the ballots of Special Electors were intermixed (Rule 93, of the Election (Amendment) Rules, 1986).

I hereby certify that the foregoing is a Statement of the Poll showing the number of votes cast for each Candidate, and do on this 22nd day of October, 2013 declare ALICIA THOMAS elected.

ZAFRULLAH BAKSH
Returning Officer
Electoral District of SANGRE GRANDE NORTHWEST

ELECTIONS TO THE COUNCIL OF THE SANGRE GRANDE CORPORATION, 2013 ELECTORAL DISTRICT OF SANGRE GRANDE NORTHEAST

POLLING DIVISION	POLLING STATION	VOTES	CAST FOR EACH CAN	IDIDATE	REJECTED BALLOTS	VOTES CAST	ELECTORAL LIST
NUMBER	ADDRESS	CHARLES, CRYSTAL ADAELE I.L.P.	DAVID, AFTAN U.N.C.	HEATH, LORRAINE P.N.M.	NUMBER AT EACH POLLING STATION	NUMBER AT EACH POLLING STATION	NUMBER OF NAMES ON LIST BY POLLING DIVISION
2180-01	NORTH EASTERN COLLEGE GRAHAM TRACE, OJOE ROAD, SANGRE GRANDE.	77	46	156	2	281	2,049
*2180-02	NORTH EASTERN COLLEGE GRAHAM TRACE, OJOE ROAD, SANGRE GRANDE.	112	95	250	1	458	
2180-03	NORTH EASTERN COLLEGE GRAHAM TRACE, OJOE ROAD, SANGRE GRANDE.	56	103	106	0	265	
2230	CUNAPO (ST. FRANCIS) R. C. PRIMARY SCH. BRIERLEY STREET, SANGRE GRANDE.	21	27	63	1	112	241
2235	SANGRE GRANDE CIVIC CENTRE SUKRAM STREET, SANGRE GRANDE.	69	59	182	0	310	628
2240	SANGRE GRANDE SECONDARY SCHOOL GRAHAM TRACE, SANGRE GRANDE.	91	39	102	0	232	558
	TOTALS CARRIED FORWARD	426	369	859	4	1,658	3,476

^{* -} Polling Station where the ballots of Special Electors were intermixed (Rule 93, of the Election (Amendment) Rules, 1986).

POLLING

POLLING STATION

TOTALS

VOTES CAST FOR EACH CANDIDATE

REJECTED

5

2,883

6,361

VOTES

ELECTORAL

555

1,577

746

ELECTIONS TO THE COUNCIL OF THE SANGRE GRANDE CORPORATION, 2013 ELECTORAL DISTRICT OF SANGRE GRANDE NORTHEAST

POLLING DIVISION	POLLING STATION	VOTES CAST FOR EACH CANDIDATE			REJECTED BALLOTS	VOTES CAST	ELECTORAL LIST
NUMBER	ADDRESS	CHARLES, CRYSTAL ADAELE I.L.P.	DAVID, AFTAN U.N.C.	HEATH, LORRAINE P.N.M.	NUMBER AT EACH POLLING STATION	NUMBER AT EACH POLLING STATION	NUMBER OF NAMES ON LIST BY POLLING DIVISION
	TOTALS BROUGHT FORWARD	746	555	1,577	5	2,883	6,361
2245	SANGRE GRANDE CIVIC CENTRE SUKRAM STREET, SANGRE GRANDE.	61	84	85	2	232	567
2246	SANGRE GRANDE CIVIC CENTRE SUKRAM STREET, SANGRE GRANDE.	37	28	107	0	172	405
	TOTALS	844	667	1,769	7	3,287	7,333

I hereby certify that the foregoing is a Statement of the Poll showing the number of votes cast for each Candidate, and do on this 22nd day of October, 2013 declare LORRAINE HEATH elected.

ZAFRULLAH BAKSH
Returning Officer
Electoral District of SANGRE GRANDE NORTHEAST

POLLING

DIVISION

2200

POLLING STATION

CUNARIPO PRESBYTERIAN SCHOOL

TOTALS CARRIED FORWARD

21/2MM GUAICO-TAMANA ROAD,

CUNARIPO.

VOTES CAST FOR EACH CANDIDATE

REJECTED

BALLOTS

0

0

VOTES

CAST

315

1,257

ELECTORAL

LIST

591

2,583

92

281

194

569

29

407

ELECTIONS TO THE COUNCIL OF THE SANGRE GRANDE CORPORATION, 2013 ELECTORAL DISTRICT OF CUMUTO/TAMANA

POLLING DIVISION	POLLING STATION	VOTES	CAST FOR EACH CAN	DIDATE	REJECTED BALLOTS	VOTES CAST	ELECTORAL LIST
NUMBER	ADDRESS	ALI, HAZRAT P.N.M.	BESAI, ZALINA I.L.P.	BHAGALOO, RAJCOOMAR U.N.C.	NUMBER AT EACH POLLING STATION	NUMBER AT EACH POLLING STATION	NUMBER OF NAMES ON LIST BY POLLING DIVISION
	TOTALS BROUGHT FORWARD	407	281	569	0	1,257	2,583
*2201-01	GUAICO PRESBYTERIAN SCHOOL EASTERN MAIN ROAD, GUAICO.	127	65	85	0	277	877
2201-02	GUAICO PRESBYTERIAN SCHOOL EASTERN MAIN ROAD, GUAICO.	89	27	63	0	179	
2370	UPPER GUAICO R.C. SCHOOL NESTOR VILLAGE, NESTOR.	39	59	180	1	279	483
2375-01	CORYALCOMMUNITY CENTRE TAMANA HILL ROAD, CORYAL.	28	30	116	0	174	887
2375-02	CORYALCOMMUNITY CENTRE TAMANA HILL ROAD, CORYAL.	23	24	172	3	222	
2380	CUMUTO PRESBYTERIAN SCHOOL ST. MARIE EMMANUEL ROAD, CARATAL.	13	33	164	1	211	441
	TOTALS CARRIED FORWARD	726	519	1,349	5	2,599	5,271

^{* -} Polling Station where the ballots of Special Electors were intermixed (Rule 93, of the Election (Amendment) Rules, 1986).

ELECTIONS TO THE COUNCIL OF THE SANGRE GRANDE CORPORATION, 2013 ELECTORAL DISTRICT OF CUMUTO/TAMANA

POLLING DIVISION	POLLING STATION	VOTES	CAST FOR EACH CAN	DIDATE	REJECTED BALLOTS	VOTES CAST	ELECTORAL LIST
NUMBER	ADDRESS	ALI, HAZRAT P.N.M.	BESAI, ZALINA I.L.P.	BHAGALOO, RAJCOOMAR U.N.C.	NUMBER AT EACH POLLING STATION	NUMBER AT EACH POLLING STATION	NUMBER OF NAMES ON LIST BY POLLING DIVISION
	TOTALS BROUGHT FORWARD	726	519	1,349	5	2,599	5,271
2385	CORYAL R.C. SCHOOL TAMANA HILL ROAD, CORYAL.	114	67	108	5	294	552
2390	TAMANA R.C. SCHOOL FOUR ROADS, TAMANA.	73	76	37	0	186	392
2395	CORYAL R.C. SCHOOL TAMANA HILL ROAD, CORYAL.	64	28	43	1	136	259
2400	JUBILEE PRESBYTERIAN SCHOOL JUBILEE STREET, GUAICO, TAMANA.	65	34	61	0	160	343
2405	JUBILEE PRESBYTERIAN SCHOOL JUBILEE STREET, GUAICO, TAMANA.	58	40	102	0	200	380
	TOTALS	1,100	764	1,700	11	3,575	7,197

I hereby certify that the foregoing is a Statement of the Poll showing the number of votes cast for each Candidate, and do on this 22nd day of October, 2013 declare RAJCOOMAR BHAGALOO elected.

ZAFRULLAH BAKSH
Returning Officer
Electoral District of CUMUTO/TAMANA

ELECTIONS TO THE COUNCIL OF THE MAYARO/RIO CLARO CORPORATION, 2013 ELECTORAL DISTRICT OF BICHE/CHARUMA

POLLING DIVISION	POLLING STATION	VOTES	CAST FOR EACH CAN	IDIDATE	REJECTED BALLOTS	VOTES CAST	ELECTORAL LIST
NUMBER	ADDRESS	ALI, MONALEIZA J. P.N.M.	GABRIEL, ALEXANDER I.L.P.	RAM, GLEN U.N.C.	NUMBER AT EACH POLLING STATION	NUMBER AT EACH POLLING STATION	NUMBER OF NAMES ON LIST BY POLLING DIVISION
2360	BICHE R.C. SCHOOL LP NO. 427-2 BOREL STREET, NEWLANDS VILLAGE, BICHE.	38	51	163	0	252	448
2361	PLUM MITAN PRESBYTERIAN SCHOOL NO. 6 SETTLEMENT ROAD, PLUM MITAN.	3	26	200	0	229	318
2411	BICHE R.C. SCHOOL LP NO. 427-2 BOREL STREET, NEWLANDS VILLAGE, BICHE.	99	47	96	2	244	462
2530-01	BICHE R.C. SCHOOL LP NO. 427-2 BOREL STREET, NEWLANDS VILLAGE, BICHE.	23	43	153	2	221	756
2530-02	BICHE R.C. SCHOOL LP NO. 427-2 BOREL STREET, NEWLANDS VILLAGE, BICHE.	32	54	146	5	237	
2535	BICHE PRESBYTERIAN SCHOOL CUNAPO SOUTHERN ROAD, BICHE.	27	43	120	0	190	330
	TOTALS CARRIED FORWARD	222	264	878	9	1,373	2,314

ELECTIONS TO THE COUNCIL OF THE MAYARO/RIO CLARO CORPORATION, 2013 ELECTORAL DISTRICT OF BICHE/CHARUMA

POLLING DIVISION	POLLING STATION	VOTES	CAST FOR EACH CAN	DIDATE	REJECTED BALLOTS	VOTES CAST	ELECTORAL LIST
NUMBER	ADDRESS	ALI, MONALEIZA J. P.N.M.	GABRIEL, ALEXANDER I.L.P.	RAM, GLEN U.N.C.	NUMBER AT EACH POLLING STATION	NUMBER AT EACH POLLING STATION	NUMBER OF NAMES ON LIST BY POLLING DIVISION
	TOTALS BROUGHT FORWARD	222	264	878	9	1,373	2,314
2540	CUSHE GOVERNMENT PRIMARY SCHOOL CUSHE VILLAGE STREET, CUSHE.	62	49	194	3	308	483
*2615	NAVET PRESBYTERIAN PRIMARY SCHOOL 25 MM CUNAPO SOUTHERN ROAD, NAVET.	31	76	295	1	403	590
2620	CUSHE GOVERNMENT PRIMARY SCHOOL CUSHE VILLAGE STREET, CUSHE.	75	55	116	0	246	455
2625	BICHE PRESBYTERIAN SCHOOL CUNAPO SOUTHERN ROAD, BICHE.	23	36	96	0	155	263
2630	BICHE PRESBYTERIAN SCHOOL CUNAPO SOUTHERN ROAD, BICHE.	22	41	175	1	239	395
	TOTALS	435	521	1,754	14	2,724	4,500

^{* -} Polling Station where the ballots of Special Electors were intermixed (Rule 93, of the Election (Amendment) Rules, 1986).

I hereby certify that the foregoing is a Statement of the Poll showing the number of votes cast for each Candidate, and do on this 22nd day of October, 2013 declare GLEN RAM elected.

DAVID KOWLESSAR
Returning Officer
Electoral District of BICHE/CHARUMA

POLLING

DIVISION

POLLING STATION

TOTALS CARRIED FORWARD

VOTES CAST FOR EACH CANDIDATE

REJECTED

4

982

2,285

VOTES

ELECTORAL

196

344

438

ELECTIONS TO THE COUNCIL OF THE MAYARO/IO CLARO CORPORATION, 2013 ELECTORAL DISTRICT OF RIO CLARO SOUTH/CAT'S HILL

POLLING DIVISION	POLLING STATION	VOTES	CAST FOR EACH CAN	DIDATE	REJECTED BALLOTS	VOTES CAST	ELECTORAL LIST
NUMBER	ADDRESS	BAHADOOR, ANIL P.N.M.	MOHAMMED, SHAHDEED I.L.P.	NAGASSAR, RAMKISSOON U.N.C.	NUMBER AT EACH POLLING STATION	NUMBER AT EACH POLLING STATION	NUMBER OF NAMES ON LIST BY POLLING DIVISION
	TOTALS BROUGHT FORWARD	438	196	344	4	982	2,285
2576-01	ST. THERESE R.C. PRIMARY SCHOOL NAPARIMA MAYARO ROAD, RIO CLARO.	99	38	91	0	228	895
*2576-02	ST. THERESE R.C. PRIMARY SCHOOL NAPARIMA MAYARO ROAD, RIO CLARO.	98	47	149	5	299	
2580	MUSLIM LEAGUE T.M.L. PRIMARY SCHOOL PAYMAR TRACE, LIBERTVILLE, RIO CLARO.	72	73	102	3	250	503
2581	MUSLIM LEAGUE T.M.L. PRIMARY SCHOOL PAYMAR TRACE, LIBERTVILLE, RIO CLARO.	142	39	141	2	324	615
2585	POOLE RIVER PRESBYTERIAN SCHOOL NAPARIMA MAYARO ROAD, FONROSE VILLAGE, POOLE.	154	37	262	4	457	671
	TOTALS	1,003	430	1,089	18	2,540	4,969

^{* -} Polling Station where the ballots of Special Electors were intermixed (Rule 93, of the Election (Amendment) Rules, 1986).

I hereby certify that the foregoing is a Statement of the Poll showing the number of votes cast for each Candidate, and do on this 22nd day of October, 2013 declare RAMKISSOON NAGASSAR elected.

DAVID KOWLESSAR
Returning Officer
Electoral District of RIO CLARO SOUTH/CAT'S HILL

ELECTIONS TO THE COUNCIL OF THR MAYARO/RIO CLARO CORPORATION, 2013 ELECTORAL DISTRICT OF RIO CLARO NORTH

POLLING DIVISION	POLLING STATION	VOTES CAST FOR EACH CANDIDATE			REJECTED BALLOTS	VOTES CAST	ELECTORAL LIST
NUMBER	ADDRESS	RAMDEEN, HAZARIE U.N.C.	WILLIAMS, JOSEPH I.L.P.	YATHALI, RAHAMUT P.N.M.	NUMBER AT EACH POLLING STATION	NUMBER AT EACH POLLING STATION	NUMBER OF NAMES ON LIST BY POLLING DIVISION
2595	POOLE R.C. SCHOOL NAPARIMA MAYARO ROAD, POOLE.	184	37	43	2	266	520
2600-01	RIO CLARO (A.P.S.) VEDIC SCHOOL 28 1/4 MM TABAQUITE RIO CLARO ROAD, RIO CLARO.	139	20	103	0	262	776
2600-02	RIO CLARO (A.P.S.) VEDIC SCHOOL 28 1/4 MM TABAQUITE RIO CLARO ROAD, RIO CLARO.	115	32	59	1	207	
2601	RIO CLARO (A.P.S.) VEDIC SCHOOL 28 1/4 MM TABAQUITE RIO CLARO ROAD, RIO CLARO.	149	34	72	2	257	489
2605-01	ST. THERESE R.C. PRIMARY SCHOOL NAPARIMA MAYARO ROAD, RIO CLARO.	122	40	101	2	265	1,022
*2605-02	ST. THERESE R.C. PRIMARY SCHOOL NAPARIMA MAYARO ROAD, RIO CLARO.	158	48	112	2	320	
	TOTALS CARRIED FORWARD	867	211	490	9	1,577	2,807

^{* -} Polling Station where the ballots of Special Electors were intermixed (Rule 93, of the Election (Amendment) Rules, 1986).

ELECTIONS TO THE COUNCIL OF THR MAYARO/RIO CLARO CORPORATION, 2013 ELECTORAL DISTRICT OF RIO CLARO NORTH

POLLING DIVISION	POLLING STATION	VOTES	REJECTED BALLOTS	VOTES CAST	ELECTORAL LIST		
NUMBER	ADDRESS	RAMDEEN, HAZARIE U.N.C.	WILLIAMS, JOSEPH I.L.P.	YATHALI, RAHAMUT P.N.M.	NUMBER AT EACH POLLING STATION	NUMBER AT EACH POLLING STATION	NUMBER OF NAMES ON LIST BY POLLING DIVISION
2000	TOTALS BROUGHT FORWARD	867	211	490	9	1,577	2,807
2606	RIO CLARO HINDU (S.D.M.S.) PRIMARY SCHOOL GRANT STREET, RIO CLARO.	184	47	137	1	369	683
2610-01	NAVET PRESBYTERIAN PRIMARY SCHOOL 25 MM CUNAPO SOUTHERN ROAD, NAVET.	173	29	29	6	237	851
2610-02	NAVET PRESBYTERIAN PRIMARY SCHOOL 25 MM CUNAPO SOUTHERN ROAD, NAVET.	194	30	15	1	240	
	TOTALS	1,418	317	671	17	2,423	4,341

I hereby certify that the foregoing is a Statement of the Poll showing the number of votes cast for each Candidate, and do on this 22nd day of October, 2013 declare HAZARIE RAMDEEN elected.

DAVID KOWLESSAR
Returning Officer
Electoral District of RIO CLARO NORTH

ELECTIONS TO THE COUNCIL OF THE MAYARO/RIO CLARO CORPORATION, 2013 ELECTORAL DISTRICT OF COCAL/MAFEKING

POLLING DIVISION	POLLING STATION	VOTES	REJECTED BALLOTS	VOTES CAST	ELECTORAL LIST		
NUMBER	ADDRESS	LYNCH, BARTHOLOMEW I.L.P.	MAHARAJ, BRINSLEY P.N.M.	PANCHOO, CARMEN U.N.C.	NUMBER AT EACH POLLING STATION	NUMBER AT EACH POLLING STATION	NUMBER OF NAMES ON LIST BY POLLING DIVISION
2410	PLUM MITAN PRESBYTERIAN SCHOOL 6 SETTLEMENT ROAD, PLUM MITAN.	51	13	140	0	204	333
*2414	MAFEKING GOV'T PRIMARY SCHOOL NAPARIMA MAYARO ROAD, MAFEKING VILLAGE.	50	113	90	3	256	386
2415	KERNAHAM DEVELOPMENT CENTRE KERNAHAM VILLAGE, ORTOIRE, MAYARO.	0	9	84	0	93	126
2416	MAFEKING GOV'T PRIMARY SCHOOL NAPARIMA MAYARO ROAD, MAFEKING VILLAGE.	45	186	83	0	314	738
2417	MAFEKING COMMUNITY CENTRE NAPARIMA MAYARO ROAD, MAFEKING VILLAGE.	41	63	96	0	200	458
2418	ORTOIRE R.C. PRIMARY SCHOOL MANZANILLA MAYARO ROAD, ST. JOSEPH VILLAGE, MAYARO.	10	35	95	0	140	222
	TOTALS CARRIED FORWARD	197	419	588	3	1,207	2,263

^{* -} Polling Station where the ballots of Special Electors were intermixed (Rule 93, of the Election (Amendment) Rules, 1986).

ELECTIONS TO THE COUNCIL OF THE MAYARO/RIO CLARO CORPORATION, 2013 ELECTORAL DISTRICT OF COCAL/MAFEKING

POLLING DIVISION	POLLING STATION	VOTES	REJECTED BALLOTS	VOTES CAST	ELECTORAL LIST		
NUMBER	ADDRESS	LYNCH, BARTHOLOMEW I.L.P.	MAHARAJ, BRINSLEY P.N.M.	PANCHOO, CARMEN U.N.C.	NUMBER AT EACH POLLING STATION	NUMBER AT EACH POLLING STATION	NUMBER OF NAMES ON LIST BY POLLING DIVISION
	TOTALS BROUGHT FORWARD	197	419	588	3	1,207	2,263
2420	ORTOIRE R.C. PRIMARY SCHOOL MANZANILLA MAYARO ROAD, ST. JOSEPH VILLAGE, MAYARO.	79	136	55	0	270	532
2425-01	MAYARO CIVIC CENTRE PLAISANCE VILLAGE, MAYARO.	30	99	63	1	193	941
2425-02	MAYARO CIVIC CENTRE PLAISANCE VILLAGE, MAYARO.	26	86	91	3	206	
2430-01	MAYARO GOVERNMENT SCHOOL PLAISANCE VILLAGE, MAYARO.	49	137	41	2	229	1,129
2430-02	MAYARO GOVERNMENT SCHOOL PLAISANCE VILLAGE, MAYARO.	53	152	26	1	232	
	TOTALS	434	1,029	864	10	2,337	4,865

I hereby certify that the foregoing is a Statement of the Poll showing the number of votes cast for each Candidate, and do on this 22nd day of October, 2013 declare BRINSLEY MAHARAJ elected.

MOTILAL RAMSINGH
Returning Officer
Electoral District of COCAL/MAFEKING

ELECTIONS TO THE COUNCIL OF THE MAYARO/RIO CLARO CORPORATION, 2013 ELECTORAL DISTRICT OF ECCLESVILLE

POLLING DIVISION	ADDRESS	VOTES CAST FOR EACH CANDIDATE			REJECTED BALLOTS	VOTES CAST	ELECTORAL LIST
NUMBER	ADDRESS	MAHABIRSINGH, SANKAR P.N.M.	MOHAMMED, SHAFFIK U.N.C.	SIEUNARINE, KUMAR I.L.P.	NUMBER AT EACH POLLING STATION	NUMBER AT EACH POLLING STATION	NUMBER OF NAMES ON LIST BY POLLING DIVISION
	TOTALS BROUGHT FORWARD	442	937	257	7	1,643	2,966
2556	ECCLESVILLE PRESBYTERIAN SCHOOL RIO CLARO MAYARO ROAD, ECCLESVILLE.	35	125	27	1	188	321
2560	RIO CLARO EAST SECONDARY SCHOOL NAPARIMA MAYARO ROAD, RIO CLARO.	166	208	34	1	409	730
2565-01	RIO CLARO HINDU (S.D.M.S.) PRIMARY SCHOOL GRANT STREET, RIO CLARO.	127	49	25	0	201	776
2565-02	RIO CLARO HINDU (S.D.M.S.) PRIMARY SCHOOL GRANT STREET, RIO CLARO.	64	73	25	1	163	
*2566	RIO CLARO HINDU (S.D.M.S.) PRIMARY SCHOOL GRANT STREET, RIO CLARO.	89	113	37	0	239	336
	TOTALS	923	1,505	405	10	2,843	5,129

^{* -} Polling Station where the ballots of Special Electors were intermixed (Rule 93, of the Election (Amendment) Rules, 1986).

I hereby certify that the foregoing is a Statement of the Poll showing the number of votes cast for each Candidate, and do on this 22nd day of October, 2013 declare SHAFFIK MOHAMMED elected.

MOTILAL RAMSINGH
Returning Officer
Electoral District of ECCLESVILLE

ELECTIONS TO THE COUNCIL OF THE MAYARO/RIO CLARO CORPORATION, 2013 ELECTORAL DISTRICT OF MAYARO/GUAYAGUAYARE

POLLING DIVISION	POLLING STATION	VOTE	REJECTED BALLOTS	VOTES CAST	ELECTORAL LIST		
NUMBER	ADDRESS	COZIER, RAYMOMD U.N.C.	JAMES, KYRON FABIAN ONIQUE P.N.M.	OMALO, ROXANNE I.L.P.	NUMBER AT EACH POLLING STATION	NUMBER AT EACH POLLING STATION	NUMBER OF NAMES ON LIST BY POLLING DIVISION
2435-01	MAYARO SECONDARY SCHOOL MAYARO GUAYAGUAYARE ROAD, MAYARO.	99	123	21	0	243	923
2435-02	MAYARO SECONDARY SCHOOL MAYARO GUAYAGUAYARE ROAD, MAYARO.	84	129	20	4	237	
2440-01	ST. THOMAS R.C. PRIMARY SCHOOL MAYARO GUAYAGUAYARE ROAD, RADIX VILLAGE, MAYARO.	57	96	35	1	189	772
2440-02	ST. THOMAS R.C. PRIMARY SCHOOL MAYARO GUAYAGUAYARE ROAD, RADIX VILLAGE, MAYARO.	70	93	24	0	187	
2450	ST. THOMAS R.C. PRIMARY SCHOOL MAYARO GUAYAGUAYARE ROAD, RADIX VILLAGE, MAYARO.	62	163	10	2	237	537
*2451	ST. THOMAS R.C. PRIMARY SCHOOL MAYARO GUAYAGUAYARE ROAD, RADIX VILLAGE, MAYARO.	76	124	33	3	236	373
	TOTALS CARRIED FORWARD	448	728	143	10	1,329	2,605

^{* -} Polling Station where the ballots of Special Electors were intermixed (Rule 93, of the Election (Amendment) Rules, 1986).

ELECTIONS TO THE COUNCIL OF THE MAYARO/RIO CLARO CORPORATION, 2013 ELECTORAL DISTRICT OF MAYARO/GUAYAGUAYARE

POLLING DIVISION	POLLING STATION	VOTE	S CAST FOR EACH CAND	REJECTED BALLOTS	VOTES CAST	ELECTORAL LIST	
NUMBER	ADDRESS	COZIER, RAYMOMD U.N.C.	JAMES, KYRON FABIAN ONIQUE P.N.M.	OMALO, ROXANNE I.L.P.	NUMBER AT EACH POLLING STATION	NUMBER AT EACH POLLING STATION	NUMBER OF NAMES ON LIST BY POLLING DIVISION
	TOTALS BROUGHT FORWARD	448	728	143	10	1,329	2,605
2452	MAYARO SECONDARY SCHOOL MAYARO GUAYAGUAYARE ROAD, MAYARO.	86	144	36	1	267	567
2455	GUAYAGUAYARE R.C. PRIMARY SCHOOL WARRICK STREET, NEWLANDS VILLAGE, GUAYAGUAYARE.	116	90	47	5	258	541
2456-01	GUAYAGUAYARE R.C. PRIMARY SCHOOL WARRICK STREET, NEWLANDS VILLAGE, GUAYAGUAYARE.	40	137	39	0	216	763
2456-02	GUAYAGUAYARE R.C. PRIMARY SCHOOL WARRICK STREET, NEWLANDS VILLAGE, GUAYAGUAYARE.	40	106	42	0	188	
2501	GUAYAGUAYARE COMMUNITY CENTRE FERRIER CIRCULAR ROAD, GUAYAGUAYARE.	33	129	18	1	181	386
	TOTALS	763	1,334	325	17	2,439	4,862

I hereby certify that the foregoing is a Statement of the Poll showing the number of votes cast for each Candidate, and do on this 22nd day of October, 2013 declare KYRON FABIAN ONIQUE JAMES elected.

MOTILAL RAMSINGH
Returning Officer
Electoral District of MAYARO/GUAYAGUAYARE

ELECTIONS TO THE COUNCIL OF THE COUVA/TABAQUITE/TALPARO CORPORATION, 2013 ELECTORAL DISTRICT OF FREEPORT/ CHICKLAND

POLLING DIVISION	POLLING STATION	VOTES	CAST FOR EACH CAN	DIDATE	REJECTED BALLOTS	VOTES CAST	ELECTORAL LIST
NUMBER	ADDRESS	BALIRAM, ANIL U.N.C.	CHARLES-JULIEN, FUNISA J. P.N.M.	SEUNARINE, IAN I.L.P.	NUMBER AT EACH POLLING STATION	NUMBER AT EACH POLLING STATION	NUMBER OF NAMES ON LIST BY POLLING DIVISION
3010-01	FREEPORT- LA QUESA COMMUNITY CENTRE LA QUESA ROAD, FREEPORT.	138	16	116	2	272	1,280
3010-02	FREEPORT- LA QUESA COMMUNITY CENTRE LA QUESA ROAD, FREEPORT.	249	20	130	2	401	
3035	GRAN COUVA R.C. SCHOOL ESPERANZA ROAD, PEPPER VILLAGE, GRAN COUVA.	145	25	91	3	264	526
3040	CHICKLAND R.C. SCHOOL CHICKLAND ROAD, UPPER CARAPICHAIMA.	89	22	87	0	198	402
3045	UPPER CARAPICHAIMA PRESBYTERIAN SCHOOL FREEPORT MISSION ROAD, FREEPORT.	137	4	143	0	284	542
3046-01	UPPER CARAPICHAIMA PRESBYTERIAN SCHOOL ESPERANZA ROAD, PEPPER VILLAGE, FREEPORT.	89	7	131	1	228	878
3046-02	UPPER CARAPICHAIMA PRESBYTERIAN SCHOOL FREEPORT MISSION ROAD, FREEPORT.	117	8	88	0	213	
	TOTALS CARRIED FORWARD	964	102	786	8	1,860	3,628

ELECTIONS TO THE COUNCIL OF THE COUVA/TABAQUITE/TALPARO CORPORATION, 2013 ELECTORAL DISTRICT OF FREEPORT/ CHICKLAND

POLLING DIVISION	POLLING STATION	VOTES	CAST FOR EACH CAN	DIDATE	REJECTED BALLOTS	VOTES CAST	ELECTORAL LIST
NUMBER	ADDRESS	BALIRAM, ANIL U.N.C.	CHARLES-JULIEN, FUNISA J. P.N.M.	SEUNARINE, IAN I.L.P.	NUMBER AT EACH POLLING STATION	NUMBER AT EACH POLLING STATION	NUMBER OF NAMES ON LIST BY POLLING DIVISION
	TOTALS BROUGHT FORWARD	964	102	786	8	1,860	3,628
3047	UPPER CARAPICHAIMA PRESBYTERIAN SCHOOL FREEPORT MISSION ROAD, FREEPORT.	167	6	148	2	323	603
*3050	FREEPORT PRESBYTERIAN SCHOOL FREEPORT MISSION ROAD, FREEPORT.	77	26	81	1	185	287
3051	FREEPORT PRESBYTERIAN SCHOOL FREEPORT MISSION ROAD, FREEPORT.	195	22	130	1	348	640
3052	FREEPORT PRESBYTERIAN SCHOOL FREEPORT MISSION ROAD, FREEPORT	143	15	78	3	239	490
3060	FREEPORT PRESBYTERIAN SCHOOL FREEPORT MISSION ROAD, FREEPORT.	180	7	159	0	346	629
3065-01	PREYSAL GOVERNMENT SCHOOL FREEPORT MISSION ROAD, PREYSAL.	130	34	93	0	257	1,753
	TOTALS CARRIED FORWARD	1,856	212	1,475	15	3,558	8,030

^{* -} Polling Station where the ballots of Special Electors were intermixed (Rule 93, of the Election (Amendment) Rules, 1986).

ELECTIONS TO THE COUNCIL OF THE COUVA/TABAQUITE/TALPARO CORPORATION, 2013 ELECTORAL DISTRICT OF FREEPORT/ CHICKLAND

POLLING DIVISION	POLLING STATION	VOTES	CAST FOR EACH CAN	IDIDATE	REJECTED BALLOTS	VOTES CAST	ELECTORAL LIST
NUMBER	ADDRESS	BALIRAM, ANIL U.N.C.	CHARLES-JULIEN, FUNISA J. P.N.M.	SEUNARINE, IAN I.L.P.	NUMBER AT EACH POLLING STATION	NUMBER AT EACH POLLING STATION	NUMBER OF NAMES ON LIST BY POLLING DIVISION
	TOTALS BROUGHT FORWARD	1,856	212	1,475	15	3,558	8,030
3065-02	PREYSAL GOVERNMENT SCHOOL FREEPORT MISSION ROAD, PREYSAL.	143	29	119	0	291	
3065-03	PREYSAL GOVERNMENT SCHOOL FREEPORT MISSION ROAD, PREYSAL.	171	27	99	0	297	
3070-01	PREYSAL SECONDARY SCHOOL COUVA ROAD, PREYSAL.	163	21	87	1	272	1,868
3070-02	PREYSAL SECONDARY SCHOOL COUVA ROAD, PREYSAL.	190	16	101	1	308	
3070-03	PREYSAL SECONDARY SCHOOL COUVA ROAD, PREYSAL.	202	2	109	0	313	
	TOTALS	2,725	307	1,990	17	5,039	9,898

I hereby certify that the foregoing is a Statement of the Poll showing the number of votes cast for each Candidate, and do on this 22nd day of October, 2013 declare ANIL BALIRAM elected.

WALDRON SMART
Returning Officer
Electoral District of FREEPORT/CHICKLAND

POLLING DIVISION	POLLING STATION	VOTES	CAST FOR EACH CA	NDIDATE	REJECTED BALLOTS	VOTES CAST	ELECTORAL LIST
NUMBER	ADDRESS	RAGOONANAN, NEIL P.N.M.	SEEPERSAD, INDARJIT I.L.P.	SOLOMON-RAMESAR, ARELENE S. U.N.C.	NUMBER AT EACH POLLING STATION	NUMBER AT EACH POLLING STATION	NUMBER OF NAMES ON LIST BY POLLING DIVISION
	TOTALS BROUGHT FORWARD	294	504	742	3	1,543	3,775
3066-02	BALMAIN PRESBYTERIAN SCHOOL SCHOOL STREET, BALMAIN.	14	79	160	0	253	
3085	BALMAIN PRESBYTERIAN SCHOOL SCHOOL STREET, BALMAIN.	76	122	167	0	365	724
3090-01	BALMAIN PRESBYTERIAN SCHOOL SCHOOL STREET, BALMAIN.	103	87	172	0	362	2,107
3090-02	BALMAIN PRESBYTERIAN SCHOOL SCHOOL STREET, BALMAIN.	65	67	195	0	327	
3090-03	BALMAIN PRESBYTERIAN SCHOOL SCHOOL STREET, BALMAIN.	67	91	235	1	394	
*3092	MC BEAN PRESBYTERIAN SCHOOL CALCUTTA ROAD #1, MC BEAN.	43	67	91	0	201	237
	TOTALS CARRIED FORWARD	662	1,017	1,762	4	3,445	6,843

^{* -} Polling Station where the ballots of Special Electors were intermixed (Rule 93, of the Election (Amendment) Rules, 1986).

POLLING DIVISION	POLLING STATION	VOTES	CAST FOR EACH CAN	NDIDATE	REJECTED BALLOTS	VOTES CAST	ELECTORAL LIST
NUMBER	ADDRESS	RAGOONANAN, NEIL P.N.M.	SEEPERSAD, INDARJIT I.L.P.	SOLOMON-RAMESAR, ARELENE S. U.N.C.	NUMBER AT EACH POLLING STATION	NUMBER AT EACH POLLING STATION	NUMBER OF NAMES ON LIST BY POLLING DIVISION
	TOTALS BROUGHT FORWARD	662	1,017	1,762	4	3,445	6,843
3097	MC BEAN HINDU SCHOOL SOUTHERN MAIN ROAD, MC BEAN.	88	99	162	0	349	709
3098-01	CARAPICHAIMA R.C.SCHOOL RECREATION GROUND ROAD, ST. MARY'S VILLAGE, CARAPICHAIMA.	72	84	91	1	248	1,642
3098-02	CARAPICHAIMA R.C.SCHOOL RECREATION GROUND ROAD, ST. MARY'S VILLAGE, CARAPICHAIMA.	34	51	83	1	169	
3098-03	CARAPICHAIMA R.C.SCHOOL RECREATION GROUND ROAD, ST. MARY'S VILLAGE, CARAPICHAIMA.	49	67	120	0	236	
3100-01	CARAPICHAIMA R.C.SCHOOL RECREATION GROUND ROAD, ST. MARY'S VILLAGE, CARAPICHAIMA.	93	113	83	0	289	1,896
3100-02	CARAPICHAIMA R.C.SCHOOL RECREATION GROUND ROAD, ST. MARY'S VILLAGE, CARAPICHAIMA.	80	95	107	1	283	
	TOTALS	1,078	1,526	2,408	7	5,019	11,090

POLLING DIVISION	POLLING STATION	VOTES	VOTES CAST FOR EACH CANDIDATE				ELECTORAL LIST
NUMBER	ADDRESS	RAGOONANAN, NEIL P.N.M.	SEEPERSAD, INDARJIT I.L.P.	SOLOMON-RAMESAR, ARELENE S. U.N.C.	NUMBER AT EACH POLLING STATION	NUMBER AT EACH POLLING STATION	NUMBER OF NAMES ON LIST BY POLLING DIVISION
3100-03	TOTALS BROUGHT FORWARD CARAPICHAIMA R.C.SCHOOL RECREATION GROUND ROAD, ST. MARY'S VILLAGE, CARAPICHAIMA.	1,078 58	1,526 70	2,408 119	7	5,019 247	11,090
	TOTALS	1,136	1,596	2,527	7	5,266	11,090

I hereby certify that the foregoing is a Statement of the Poll showing the number of votes cast for each Candidate, and do on this 22nd day of October, 2013 declare ARELENE S. SOLOMON-RAMESAR elected.

WALDRON SMART
Returning Officer
Electoral District of BALMAIN/CALCUTTA NO.2

ELECTIONS TO THE COUNCIL OF THE COUVA/TABAQUITE/TALPARO CORPORATION, 2013 ELECTORAL DISTRICT OF ST. MARY'S/CARLSEN FIELD

POLLING DIVISION	POLLING STATION	VOTES	CAST FOR EACH CA	NDIDATE	REJECTED BALLOTS	VOTES CAST	ELECTORAL LIST
NUMBER	ADDRESS	CHRISTOPHER, PATRINA M.R. P.N.M.	PARAGSINGH, ADESH I.L.P.	RAMSINGH-ABDOOL, SANDRA U.N.C.	NUMBER AT EACH POLLING STATION	NUMBER AT EACH POLLING STATION	NUMBER OF NAMES ON LIST BY POLLING DIVISION
2841-01	CHANDERNAGORE PRESBYTERIAN SCHOOL SOUTHERN MAIN ROAD, EDINBURGH VILLAGE, CHAGUANAS.	80	52	70	0	202	984
2841-02	CHANDERNAGORE PRESBYTERIAN SCHOOL SOUTHERN MAIN ROAD, EDINBURGH VILLAGE, CHAGUANAS.	44	72	91	2	209	
2990	WATERLOO SECONDARY SCHOOL WATERLOO ROAD, CARAPICHAIMA.	39	102	146	1	288	636
*2992	CARAPICHAIMA R.C. SCHOOL RECREATION GROUND ROAD, ST. MARY'S VILLAGE, CARAPICHAIMA.	67	85	75	1	228	436
2993	CARAPICHAIMA R.C. SCHOOL RECREATION GROUND ROAD, ST. MARY'S VILLAGE, CARAPICHAIMA.	104	76	78	2	260	614
2994	WATERLOO SECONDARY SCHOOL WATERLOO ROAD, CARAPICHAIMA.	54	67	101	2	224	391
2995	CARAPICHAIMA R.C. SCHOOL RECREATION GROUND ROAD, ST. MARY'S VILLAGE, CARAPICHAIMA.	40	125	145	0	310	657
	TOTALS CARRIED FORWARD	428	579	706	8	1,721	3,718

^{* -} Polling Station where the ballots of Special Electors were intermixed (Rule 93, of the Election (Amendment) Rules, 1986).

ELECTIONS TO THE COUNCIL OF THE COUVA/TABAQUITE/TALPARO CORPORATION, 2013 ELECTORAL DISTRICT OF ST. MARY'S/CARLSEN FIELD

POLLING DIVISION	POLLING STATION	VOTES	CAST FOR EACH CA	NDIDATE	REJECTED BALLOTS	VOTES CAST	ELECTORAL LIST
NUMBER	ADDRESS	CHRISTOPHER, PATRINA M.R. P.N.M.	PARAGSINGH, ADESH I.L.P.	RAMSINGH-ABDOOL, SANDRA U.N.C.	NUMBER AT EACH POLLING STATION	NUMBER AT EACH POLLING STATION	NUMBER OF NAMES ON LIST BY POLLING DIVISION
	TOTALS BROUGHT FORWARD	428	579	706	8	1,721	3,718
2996	WATERLOO SECONDARY SCHOOL WATERLOO ROAD, CARAPICHAIMA.	132	113	119	0	364	730
3000-01	CARAPICHAIMA EAST SECONDARY SCHOOL MC LEOD TRACE, FREEPORT.	80	72	87	0	239	1,293
3000-02	CARAPICHAIMA EAST SECONDARY SCHOOL MC LEOD TRACE, FREEPORT.	38	123	108	1	270	
3001-01	CHANDERNAGORE PRESBYTERIAN SCHOOL SOUTHERN MAIN ROAD, EDINBURGH VILLAGE, CHAGUANAS.	40	87	160	2	289	1,395
3001-02	CHANDERNAGORE PRESBYTERIAN SCHOOL SOUTHERN MAIN ROAD, EDINBURGH VILLAGE, CHAGUANAS.	24	94	150	2	270	
3002-01	CARAPICHAIMA EAST SECONDARY SCHOOL MC LEOD TRACE, FREEPORT.	47	92	101	0	240	1,332
3002-02	CARAPICHAIMA EAST SECONDARY SCHOOL MC LEOD TRACE, FREEPORT.	29	103	192	1	325	
	TOTALS CARRIED FORWARD	818	1,263	1,623	14	3,718	8,468

ELECTIONS TO THE COUNCIL OF THE COUVA/TABAQUITE/TALPARO CORPORATION, 2013 ELECTORAL DISTRICT OF ST. MARY'S/CARLSEN FIELD

POLLING DIVISION	POLLING STATION	VOTES	CAST FOR EACH CA	REJECTED BALLOTS	VOTES CAST	ELECTORAL LIST	
NUMBER	ADDRESS	CHRISTOPHER, PATRINA M.R. P.N.M.	PARAGSINGH, ADESH I.L.P.	RAMSINGH-ABDOOL, SANDRA U.N.C.	NUMBER AT EACH POLLING STATION	NUMBER AT EACH POLLING STATION	NUMBER OF NAMES ON LIST BY POLLING DIVISION
	TOTALS BROUGHT FORWARD	818	1,263	1,623	14	3,718	8,468
3005-01	CARAPICHAIMA EAST SECONDARY SCHOOL MC LEOD TRACE, FREEPORT.	45	46	44	1	136	749
3005-02	CARAPICHAIMA EAST SECONDARY SCHOOL MC LEOD TRACE, FREEPORT.	23	64	84	1	172	
3006	CARAPICHAIMA EAST SECONDARY SCHOOL MC LEOD TRACE, FREEPORT.	33	95	111	1	240	527
	TOTALS	919	1,468	1,862	17	4,266	9,744

I hereby certify that the foregoing is a Statement of the Poll showing the number of votes cast for each Candidate, and do on this 22nd day of October, 2013 declare SANDRA RAMSINGH-ABDOOL elected.

WALDRON SMART
Returning Officer
Electoral District of ST. MARY'S/CARLSEN FIELD

POLLING DIVISION	POLLING STATION	VOTES	CAST FOR EACH CAN	NDIDATE	REJECTED BALLOTS	VOTES CAST	ELECTORAL LIST
NUMBER	ADDRESS	BOWLAH, NANDA P.N.M.	PHILLIP, CINTRA I.L.P.	SEEPERSAD, ALLAN U.N.C.	NUMBER AT EACH POLLING STATION	NUMBER AT EACH POLLING STATION	NUMBER OF NAMES ON LIST BY POLLING DIVISION
3094-01	MC BEAN PRESBYTERIAN SCHOOL CALCUTTA ROAD NO. 1, MC BEAN.	49	92	172	* 1	314	1,325
3094-02	MC BEAN PRESBYTERIAN SCHOOL CALCUTTA ROAD NO. 1, MC BEAN.	33	93	251	0	377	
3095	MC BEAN HINDU SCHOOL SOUTHERN MAIN ROAD, MC BEAN.	28	127	195	1	351	640
3096-01	MC BEAN HINDU SCHOOL SOUTHERN MAIN ROAD, MC BEAN.	40	68	103	0	211	985
3096-02	MC BEAN HINDU SCHOOL SOUTHERN MAIN ROAD, MC BEAN.	20	71	175	1	267	
3105-01	WATERLOO SECONDARY SCHOOL WATERLOO ROAD, CARAPICHAIMA.	76	65	65	0	206	953
	TOTALS CARRIED FORWARD	246	516	961	3	1,726	3,903

POLLING DIVISION	POLLING STATION	VOTES	CAST FOR EACH CAN	NDIDATE	REJECTED BALLOTS	VOTES CAST	ELECTORAL LIST
NUMBER	ADDRESS	BOWLAH, NANDA P.N.M.	PHILLIP, CINTRA I.L.P.	SEEPERSAD, ALLAN U.N.C.	NUMBER AT EACH POLLING STATION	NUMBER AT EACH POLLING STATION	NUMBER OF NAMES ON LIST BY POLLING DIVISION
	TOTALS BROUGHT FORWARD	246	516	961	3	1,726	3,903
3105-02	WATERLOO SECONDARY SCHOOL WATERLOO ROAD, CARAPICHAIMA.	59	73	87	0	219	
3110	CARAPICHAIMA A.C. SCHOOL WATERLOO ROAD, CARAPICHAIMA.	73	39	93	0	205	400
*3115	EXCHANGE R.C. SCHOOL SOUTHERN MAIN ROAD, COUVA.	81	106	144	1	332	525
3130-01	COUVA EAST SECONDARY SCHOOL CHURCH STREET, COUVA.	136	70	83	0	289	1,730
3130-02	COUVA EAST SECONDARY SCHOOL CHURCH STREET, COUVA.	114	80	101	0	295	
3130-03	COUVA EAST SECONDARY SCHOOL CHURCH STREET, COUVA.	93	87	120	1	301	
	TOTALS CARRIED FORWARD	802	971	1,589	5	3,367	6,558

^{* -} Polling Station where the ballots of Special Electors were intermixed (Rule 93, of the Election (Amendment) Rules, 1986).

POLLING DIVISION	POLLING STATION	VOTES	CAST FOR EACH CAN	NDIDATE	REJECTED BALLOTS	VOTES CAST	ELECTORAL LIST
NUMBER	ADDRESS	BOWLAH, NANDA P.N.M.	PHILLIP, CINTRA I.L.P.	SEEPERSAD, ALLAN U.N.C.	NUMBER AT EACH POLLING STATION	NUMBER AT EACH POLLING STATION	NUMBER OF NAMES ON LIST BY POLLING DIVISION
	TOTALS BROUGHT FORWARD	802	971	1,589	5	3,367	6,558
3135-01	ORANGE VALLEY GOVERNMENT SCHOOL BAY ROAD, ORANGE VALLEY.	9	143	151	0	303	862
3135-02	ORANGE VALLEY GOVERNMENT SCHOOL BAY ROAD, ORANGE VALLEY.	21	64	149	2	236	
3136	ORANGE VALLEY GOVERNMENT SCHOOL BAY ROAD, ORANGE VALLEY.	5	89	164	3	261	427
3140-01	COUVA A.C. SCHOOL COR. SOUTHERN MAIN ROAD & SMITH STREET, COUVA.	131	92	103	1	327	2,140
3140-02	COUVA A.C. SCHOOL COR. SOUTHERN MAIN ROAD & SMITH STREET, COUVA.	120	101	103	0	324	
3140-03	COUVA A.C. SCHOOL COR. SOUTHERN MAIN ROAD & SMITH STREET, COUVA.	124	96	121	0	341	
	TOTALS CARRIED FORWARD	1,212	1,556	2,380	11	5,159	9,987

POLLING DIVISION	POLLING STATION	VOTES CAST FOR EACH CANDIDATE			REJECTED BALLOTS	VOTES CAST	ELECTORAL LIST
NUMBER	ADDRESS	BOWLAH, NANDA P.N.M.	PHILLIP, CINTRA I.L.P.	SEEPERSAD, ALLAN U.N.C.	NUMBER AT EACH POLLING STATION	NUMBER AT EACH POLLING STATION	NUMBER OF NAMES ON LIST BY POLLING DIVISION
	TOTALS BROUGHT FORWARD	1,212	1,556	2,380	11	5,159	9,987
3145	COUVA A.C. SCHOOL COR. SOUTHERN MAIN ROAD & SMITH STREET, COUVA.	64	123	155	0	342	649
3146	COUVA A.C. SCHOOL COR. SOUTHERN MAIN ROAD & SMITH STREET, COUVA.	90	51	180	0	321	572
	TOTALS CARRIED FORWARD	1,366	1,730	2,715	11	5,822	11,208

I hereby certify that the foregoing is a Statement of the Poll showing the number of votes cast for each Candidate, and do on this 22nd day of October, 2013 declare ALLAN SEEPERSAD elected.

SAHADEO SINGH
Returning Officer
Electoral District of CARLI BAY/CALCUTTA NO. 3/MC BEAN

ELECTIONS TO THE COUNCIL OF THE COUVA/TABAQUITE/TALPARO CORPORATION, 2013 ELECTORAL DISTRICT OF PERSEVERANCE/ WATERLOO

POLLING DIVISION	POLLING STATION	VOTES	CAST FOR EACH CAN	REJECTED BALLOTS	VOTES CAST	ELECTORAL LIST	
NUMBER	ADDRESS	DEYAL, DEONARINE P.N.M.	MOHAMMED, EVEROLD I.L.P.	PERSAD, DUBRAJ U.N.C.	NUMBER AT EACH POLLING STATION	NUMBER AT EACH POLLING STATION	NUMBER OF NAMES ON LIST BY POLLING DIVISION
2945-01	WATERLOO HINDU SCHOOL BHAGWANDEEN TRACE, WATERLOO ROAD, CARAPICHAIMA.	22	71	132	0	225	801
2945-02	WATERLOO HINDU SCHOOL BHAGWANDEEN TRACE, WATERLOO ROAD, CARAPICHAIMA.	20	65	112	0	197	
2950	WATERLOO HINDU SCHOOL BHAGWANDEEN TRACE, WATERLOO ROAD, CARAPICHAIMA.	22	146	211	1	380	636
2955-01	WATERLOO PRESBYTERIAN SCHOOL WATERLOO ROAD, CARAPICHAIMA.	86	50	84	0	220	952
2955-02	WATERLOO PRESBYTERIAN SCHOOL WATERLOO ROAD, CARAPICHAIMA.	109	53	108	0	270	,
2960	ORANGE FIELD HINDU SCHOOL APPOO AVE., ORANGE FIELD ROAD, ORANGE FIELD.	122	66	92	1	281	629
	TOTALS CARRIED FORWARD	381	451	739	2	1,573	3,018

POLLING DIVISION	POLLING STATION	VOTES	CAST FOR EACH CAN	IDIDATE	REJECTED BALLOTS	VOTES CAST	ELECTORAL LIST
NUMBER	ADDRESS	DEYAL, DEONARINE P.N.M.	MOHAMMED, EVEROLD I.L.P.	PERSAD, DUBRAJ U.N.C.	NUMBER AT EACH POLLING STATION	NUMBER AT EACH POLLING STATION	NUMBER OF NAMES ON LIST BY POLLING DIVISION
	TOTALS BROUGHT FORWARD	381	451	739	2	1,573	3,018
2961-01	ORANGE FIELD HINDU SCHOOL APPOO AVE., ORANGE FIELD ROAD, ORANGE FIELD.	27	72	102	0	201	937
2961-02	ORANGE FIELD HINDU SCHOOL APPOO AVE., ORANGE FIELD ROAD, ORANGE FIELD.	40	86	148	3	277	
2962	ORANGE FIELD HINDU SCHOOL APPOO AVE., ORANGE FIELD ROAD, ORANGE FIELD.	4	46	111	0	161	284
2963	ORANGE FIELD HINDU SCHOOL APPOO AVE., ORANGE FIELD ROAD, ORANGE FIELD.	13	98	194	1	306	598
2964	ORANGE FIELD HINDU SCHOOL APPOO AVE., ORANGE FIELD ROAD, ORANGE FIELD.	5	128	195	1	329	623
2980-01	CHANDERNAGORE PRESBYTERIAN SCHOOL SOUTHERN MAIN ROAD, EDINBURGH VILLAGE, CHAGUANAS.	28	52	104	1	185	839
	TOTALS CARRIED FORWARD	498	933	1,593	8	3,032	6,299

POLLING DIVISION	POLLING STATION	VOTES	CAST FOR EACH CAN	DIDATE	REJECTED BALLOTS	VOTES CAST	ELECTORAL LIST
NUMBER	ADDRESS	DEYAL, DEONARINE P.N.M.	MOHAMMED, EVEROLD I.L.P.	PERSAD, DUBRAJ U.N.C.	NUMBER AT EACH POLLING STATION	NUMBER AT EACH POLLING STATION	NUMBER OF NAMES ON LIST BY POLLING DIVISION
	TOTALS BROUGHT FORWARD	498	933	1,593	8	3,032	6,299
2980-02	CHANDERNAGORE PRESBYTERIAN SCHOOL SOUTHERN MAIN ROAD, EDINBURGH VILLAGE, CHAGUANAS.	30	81	103	0	214	
2981	AGOSTINI SETTLEMENT KABIR PANTH SCH., LIME HEAD ROAD, CHASE VILLAGE.	42	81	132	0	255	576
2982	AGOSTINI SETTLEMENT KABIR PANTH SCH. LIME HEAD ROAD, CHASE VILLAGE.	17	51	208	1	277	479
2985	AGOSTINI SETTLEMENT KABIR PANTH SCH. LIME HEAD ROAD, CHASE VILLAGE.	53	101	83	0	237	520
2986	AGOSTINI SETTLEMENT KABIR PANTH SCH. LIME HEAD ROAD, CHASE VILLAGE.	47	85	127	0	259	377
2987-01	AGOSTINI SETTLEMENT KABIR PANTH SCH. LIME HEAD ROAD, CHASE VILLAGE.	41	74	98	2	215	922
	TOTALS	728	1,406	2,344	11	4,489	9,173

ELECTIONS TO THE COUNCIL OF THE COUVA/TABAQUITE/TALPARO CORPORATION, 2013 ELECTORAL DISTRICT OF PERSEVERANCE/WATERLOO

POLLING DIVISION	POLLING STATION	VOTES CAST FOR EACH CANDIDATE			REJECTED BALLOTS	VOTES CAST	ELECTORAL LIST
NUMBER	ADDRESS	DEYAL, DEONARINE P.N.M.	MOHAMMED, EVEROLD I.L.P.	PERSAD, DUBRAJ U.N.C.	NUMBER AT EACH POLLING STATION	NUMBER AT EACH POLLING STATION	NUMBER OF NAMES ON LIST BY POLLING DIVISION
	TOTALS BROUGHT FORWARD	728	1,406	2,344	11	4,489	9,173
2987-02	AGOSTINI SETTLEMENT KABIR PANTH SCH. LIME HEAD ROAD, CHASE VILLAGE.	22	63	103	0	188	
*2991	CARAPICHAIMA R.C. SCHOOL RECREATION GROUND ROAD, ST. MARY'S VILLAGE.	47	98	112	1	258	658
	TOTALS	797	1,567	2,559	12	4,935	9,831

^{* -} Polling Station where the ballots of Special Electors were intermixed (Rule 93, of the Election (Amendment) Rules, 1986).

I hereby certify that the foregoing is a Statement of the Poll showing the number of votes cast for each Candidate, and do on this 22nd day of October, 2013 declare DUBRAJ PERSAD elected.

SAHADEO SINGH
Returning Officer
Electoral District of PERSEVERANCE/WATERLOO

POLLING DIVISION	POLLING STATION	VOTES	CAST FOR EACH CAN	IDIDATE	REJECTED BALLOTS	VOTES CAST	ELECTORAL LIST
NUMBER	ADDRESS	ALI, IMSHAN U.N.C.	MOHAMMED, ALIF RODNEY P.N.M.	RAMKISSOON, STEPHEN I.L.P.	NUMBER AT EACH POLLING STATION	NUMBER AT EACH POLLING STATION	NUMBER OF NAMES ON LIST BY POLLING DIVISION
3121	COUVA EAST SECONDARY SCHOOL CHURCH STREET, COUVA.	22	231	42	0	295	634
3122	COUVA EAST SECONDARY SCHOOL CHURCH STREET, COUVA.	4	30	4	0	38	91
3123	COUVA SOUTH GOV'T PRIMARY SCHOOL LISAS BOULEVARD, LISAS GARDENS, COUVA.	16	169	27	0	212	451
3124	COUVA SOUTH GOV'T PRIMARY SCHOOL LISAS BOULEVARD, LISAS GARDENS, COUVA.	14	143	24	1	182	400
3125	COUVA EAST SECONDARY SCHOOL CHURCH STREET, COUVA.	11	184	37	0	232	480
3126	COUVA EAST SECONDARY SCHOOL CHURCH STREET, COUVA.	98	60	51	0	209	468
	TOTALS CARRIED FORWARD	165	817	185	1	1,168	2,524

ELECTIONS TO THE COUNCIL OF THE COUVA/TABAQUITE/TALPARO CORPORATION, 2013 ELECTORAL DISTRICT OF CALIFORNIA/POINT LISAS

POLLING DIVISION	POLLING STATION	VOTES	CAST FOR EACH CAN	DIDATE	REJECTED BALLOTS	VOTES CAST	ELECTORAL LIST
NUMBER	ADDRESS	ALI, IMSHAN U.N.C.	MOHAMMED, ALIF RODNEY P.N.M.	RAMKISSOON, STEPHEN I.L.P.	NUMBER AT EACH POLLING STATION	NUMBER AT EACH POLLING STATION	NUMBER OF NAMES ON LIST BY POLLING DIVISION
	TOTALS BROUGHT FORWARD	165	817	185	1	1,168	2,524
*3127	COUVA EAST SECONDARY SCHOOL CHURCH STREET, COUVA.	25	223	31	1	280	352
3150-01	COUVA SOUTH GOVERNMENT PRIMARY SCH. LISAS BOULEVARD, LISAS GARDENS, COUVA.	47	123	42	0	212	903
3150-02	COUVA SOUTH GOVERNMENT PRIMARY SCH. LISAS BOULEVARD, LISAS GARDENS, COUVA.	85	80	38	0	203	
3151	COUVA SOUTH GOVERNMENT PRIMARY SCH. LISAS BOULEVARD, LISAS GARDENS, COUVA.	9	199	29	1	238	463
3152	COUVA SOUTH GOVERNMENT PRIMARY SCH. LISAS BOULEVARD, LISAS GARDENS, COUVA.	10	140	22	2	174	353
3155	CALIFORNIA GOVERNMENT SCHOOL SOUTHERN MAIN ROAD, CALIFORNIA.	30	36	37	1	104	238
	TOTALS CARRIED FORWARD	371	1,618	384	6	2,379	4,833

^{* -} Polling Station where the ballots of Special Electors were intermixed (Rule 93, of the Election (Amendment) Rules, 1986).

ELECTIONS TO THE COUNCIL OF THE COUVA/TABAQUITE/TALPARO CORPORATION, 2013 ELECTORAL DISTRICT OF CALIFORNIA/POINT LISAS

POLLING DIVISION	POLLING STATION	VOTES	CAST FOR EACH CAN	IDIDATE	REJECTED BALLOTS	VOTES CAST	ELECTORAL LIST
NUMBER	ADDRESS	ALI, IMSHAN U.N.C.	MOHAMMED, ALIF RODNEY P.N.M.	RAMKISSOON, STEPHEN I.L.P.	NUMBER AT EACH POLLING STATION	NUMBER AT EACH POLLING STATION	NUMBER OF NAMES ON LIST BY POLLING DIVISION
	TOTALS BROUGHT FORWARD	371	1,618	384	6	2,379	4,833
3160	CALIFORNIA GOVERNMENT SCHOOL SOUTHERN MAIN ROAD, CALIFORNIA.	116	56	21	0	193	378
3165	CALIFORNIA GOVERNMENT SCHOOL SOUTHERN MAIN ROAD, CALIFORNIA.	89	66	50	1	206	396
3170	CALDRAC CLUB RAILWAY ROAD, CALIFORNIA.	89	63	41	0	193	389
3175	CALDRAC CLUB RAILWAY ROAD, CALIFORNIA.	123	76	72	0	271	484
3180	ESPERANZA PRESBYTERIAN SCHOOL HOSEIN STREET, DOW VILLAGE, CALIFORNIA.	104	115	70	0	289	669
3185-01	DOW VILLAGE GOVERNMENT SCHOOL DOW VILLAGE, CALIFORNIA.	221	28	74	0	323	2,786
	TOTALS	1,113	2,022	712	7	3,854	9,935

ELECTIONS TO THE COUNCIL OF THE COUVA/TABAQUITE/TALPARO CORPORATION, 2013 ELECTORAL DISTRICT OF CALIFORNIA/POINT LISAS

POLLING DIVISION	POLLING STATION	VOTES	CAST FOR EACH CAN	REJECTED BALLOTS	VOTES CAST	ELECTORAL LIST	
NUMBER	ADDRESS	ALI, IMSHAN U.N.C.	MOHAMMED, ALIF RODNEY P.N.M.	RAMKISSOON, STEPHEN I.L.P.	NUMBER AT EACH POLLING STATION	NUMBER AT EACH POLLING STATION	NUMBER OF NAMES ON LIST BY POLLING DIVISION
	TOTALS BROUGHT FORWARD	1,113	2,022	712	7	3,854	9,935
3185-02	DOW VILLAGE GOVERNMENT SCHOOL DOW VILLAGE, CALIFORNIA.	191	50	65	0	306	
3185-03	DOW VILLAGE GOVERNMENT SCHOOL DOW VILLAGE, CALIFORNIA.	190	45	96	1	332	,
3185-04	DOW VILLAGE GOVERNMENT SCHOOL DOW VILLAGE, CALIFORNIA.	211	7	57	0	275	
3185-05	DOW VILLAGE GOVERNMENT SCHOOL DOW VILLAGE, CALIFORNIA.	128	29	33	0	190	
3190	ESPERANZA PRESBYTERIAN SCHOOL HOSEIN STREET, DOW VILLAGE, CALIFORNIA.	158	6	38	2	204	360
	TOTALS	1,991	2,159	1,001	10	5,161	10,295

I hereby certify that the foregoing is a Statement of the Poll showing the number of votes cast for each Candidate, and do on this 22nd day of October, 2013 declare ALIF RODNEY MOHAMMED elected.

CAROL DYAL
Returning Officer
Electoral District of CALIFORNIA/POINT LISAS

POLLING

DIVISION

3198

POLLING STATION

MILTON PRESBYTERAN SCHOOL

MILTON PRESBYTERAN SCHOOL

TOTALS CARRIED FORWARD

RIVULET ROAD,

VOTES CAST FOR EACH CANDIDATE

GOPAUL,

ALI,

96

481

REJECTED

BALLOTS

NUMBER

AT EACH

2

4

MAHARAJ,

16

168

VOTES

CAST

NUMBER

AT EACH

321

1,714

ELECTORAL

LIST

NUMBER OF

NAMES ON LIST

533

3,259

207

1,061

POLLING DIVISION	POLLING STATION	VOTES	CAST FOR EACH CAN	DIDATE	REJECTED BALLOTS	VOTES CAST	ELECTORAL LIST
NUMBER	ADDRESS	ALI, HADEED I.L.P.	GOPAUL, GANGARAM U.N.C.	MAHARAJ, HARRYNATH P.N.M.	NUMBER AT EACH POLLING STATION	NUMBER AT EACH POLLING STATION	NUMBER OF NAMES ON LIST BY POLLING DIVISION
	TOTALS BROUGHT FORWARD	481	1,061	168	4	1,714	3,259
3199	MILTON PRESBYTERAN SCHOOL RIVULET ROAD, MILTON.	75	167	31	0	273	535
3200-01	MILTON PRESBYTERAN SCHOOL RIVULET ROAD, MILTON.	43	141	45	7	236	1,219
3200-02	MILTON PRESBYTERAN SCHOOL RIVULET ROAD, MILTON.	56	166	41	1	264	
3201	PHOENIX PARK GOV'T SCHOOL PHOENIX PARK ROAD, CALIFORNIA.	48	125	12	1	186	342
3206-01	SPRINGVALE HINDU SCHOOL, MT. PLEASANT ROAD, SPRINGVALE.	60	93	34	0	187	847
3206-02	SPRINGVALE HINDU SCHOOL, MT. PLEASANT ROAD, SPRINGVALE.	68	131	28	0	227	
	TOTALS CARRIED FORWARD	831	1,884	359	13	3,087	6,202

ELECTIONS TO THE COUNCIL OF THE COUVA/TABAQUITE/TALPARO CORPORATION, 2013 ELECTORAL DISTRICT OF BRECHIN CASTLE/ESPERANZA

ELECTIONS TO THE COUNCIL OF THE COUVA/TABAQUITE/TALPARO CORPORATION, 2013 ELECTORAL DISTRICT OF BRECHIN CASTLE/ESPERANZA

POLLING DIVISION	POLLING STATION	VOTES	CAST FOR EACH CAN	IDIDATE	REJECTED BALLOTS	VOTES CAST	ELECTORAL LIST
NUMBER	ADDRESS	ALI, HADEED I.L.P.	GOPAUL, GANGARAM U.N.C.	MAHARAJ, HARRYNATH P.N.M.	NUMBER AT EACH POLLING STATION	NUMBER AT EACH POLLING STATION	NUMBER OF NAMES ON LIST BY POLLING DIVISION
	TOTALS BROUGHT FORWARD	831	1884	359	13	3087	6202
3210-01	SPRINGVALE HINDU SCHOOL, MT. PLEASANT ROAD, SPRINGVALE.	35	72	107	0	214	903
3210-02	SPRINGVALE HINDU SCHOOL, MT. PLEASANT ROAD, SPRINGVALE.	39	99	91	1	230	
*3215	PHOENIX PARK GOV'T SCHOOL PHOENIX PARK ROAD, CALIFORNIA.	47	115	79	1	242	317
3220-01	CLAXTON BAY JUNIOR A.C. SCHOOL CEDAR HILL ROAD, CLAXTON BAY.	58	83	87	1	229	1,037
3220-02	CLAXTON BAY JUNIOR A.C. SCHOOL CEDAR HILL ROAD, CLAXTON BAY.	66	118	104	1	289	
3225-01	CLAXTON BAY JUNIOR A.C. SCHOOL CEDAR HILL ROAD, CLAXTON BAY.	42	74	111	2	229	2,008
	TOTALS	1,118	2,445	938	19	4,520	10,467

^{* -} Polling Station where the ballots of Special Electors were intermixed (Rule 93, of the Election (Amendment) Rules, 1986).

ELECTIONS TO THE COUNCIL OF THE COUVA/TABAQUITE/TALPARO CORPORATION, 2013 ELECTORAL DISTRICT OF BRECHIN CASTLE/ESPERANZA

POLLING DIVISION	POLLING STATION	VOTES CAST FOR EACH CANDIDATE			REJECTED BALLOTS	VOTES CAST	ELECTORAL LIST
NUMBER	ADDRESS	ALI, HADEED I.L.P.	GOPAUL, GANGARAM U.N.C.	MAHARAJ, HARRYNATH P.N.M.	NUMBER AT EACH POLLING STATION	NUMBER AT EACH POLLING STATION	NUMBER OF NAMES ON LIST BY POLLING DIVISION
	TOTALS BROUGHT FORWARD	1,118	2,445	938	19	4,520	10,467
3225-02	CLAXTON BAY JUNIOR A.C. SCHOOL CEDAR HILL ROAD, CLAXTON BAY.	72	93	122	0	287	
3225-03	CLAXTON BAY JUNIOR A.C. SCHOOL CEDAR HILL ROAD, CLAXTON BAY.	70	91	89	1	251	
	TOTALS	1,260	2,629	1,149	20	5,058	10,467

I hereby certify that the foregoing is a Statement of the Poll showing the number of votes cast for each Candidate, and do on this 22nd day of October, 2013 declare GANGARAM GOPAUL elected.

CAROL DYAL
Returning Officer
Electoral District of BRECHIN CASTLE/ESPERANZA

ELECTIONS TO THE COUNCIL OF THE COUVA/TABAQUITE/TALPARO CORPORATION, 2013 ELECTORAL DISTRICT OF CLAXTON BAY/POINTE-A-PIERRE

POLLING DIVISION	POLLING STATION	VOTES	CAST FOR EACH CAN	DIDATE	REJECTED BALLOTS	VOTES CAST	ELECTORAL LIST
NUMBER	ADDRESS	KHAN-MOHAMMED, SHAZEEDA NADIA U.N.C.	LEWIS, ENOCH P.N.M.	MARK-BASCOMBE, PATRINA I.L.P.	NUMBER AT EACH POLLING STATION	NUMBER AT EACH POLLING STATION	NUMBER OF NAMES ON LIST BY POLLING DIVISION
3230-01	UNION/CLAXTON BAY SECONDARY SCHOOL SOUTHERN MAIN ROAD, CLAXTON BAY.	100	139	44	2	285	1,795
3230-02	UNION/CLAXTON BAY SECONDARY SCHOOL SOUTHERN MAIN ROAD, CLAXTON BAY.	129	104	65	0	298	
3230-03	UNION/CLAXTON BAY SECONDARY SCHOOL SOUTHERN MAIN ROAD, ST. MARGARET'S VILLAGE, CLAXTON BAY.	137	75	49	0	261	×
3235-01	MT. PLEASANT GOVERNMENT SCHOOL SOLEDAD ROAD NORTH, CLAXTON BAY.	167	91	51	3	312	1,104
3235-02	MT. PLEASANT GOVERNMENT SCHOOL SOLEDAD ROAD NORTH, CLAXTON BAY.	181	65	60	0	306	
3240	MT. PLEASANT GOVERNMENT SCHOOL SOLEDAD ROAD NORTH, CLAXTON BAY.	206	18	73	1	298	544
	TOTALS CARRIED FORWARD	920	492	342	6	1,760	3,443

ELECTIONS TO THE COUNCIL OF THE COUVA/TABAQUITE/TALPARO CORPORATION, 2013 ELECTORAL DISTRICT OF CLAXTON BAY/POINTE-A-PIERRE

POLLING DIVISION	POLLING STATION	VOTES	CAST FOR EACH CAN	IDIDATE	REJECTED BALLOTS	VOTES CAST	ELECTORAL LIST
NUMBER	ADDRESS	KHAN-MOHAMMED, SHAZEEDA NADIA U.N.C.	LEWIS, ENOCH P.N.M.	MARK-BASCOMBE, PATRINA I.L.P.	NUMBER AT EACH POLLING STATION	NUMBER AT EACH POLLING STATION	NUMBER OF NAMES ON LIST BY POLLING DIVISION
	TOTALS BROUGHT FORWARD	920	492	342	6	1,760	3,443
3295-01	UNION PRESBYTERIAN SCHOOL HERMITAGE ROAD, CLAXTON BAY.	129	13	39	1	182	851
3295-02	UNION PRESBYTERIAN SCHOOL HERMITAGE ROAD, CLAXTON BAY.	206	13	57	0	276	
3296-01	UNION COMMUNITY CENTRE UNION COMMUNITY CENTRE ROAD, HERITAGE VILLAGE, CLAXTON BAY.	82	62	53	0	197	986
3296-02	UNION COMMUNITY CENTRE UNION COMMUNITY CENTRE ROAD, HERITAGE VILLAGE, CLAXTON BAY.	155	43	62	1	261	
*3300-01	MACAULAY GOVERNMENT SCHOOL HERMITAGE ROAD, HERMITAGE VILLAGE, CLAXTON BAY.	210	82	85	1	378	1,075
3300-02	MACAULAY GOVERNMENT SCHOOL HERMITAGE ROAD, HERMITAGE VILLAGE, CLAXTON BAY.	224	14	85	3	326	
	TOTALS CARRIED FORWARD	1,926	719	723	12	3,380	6,355

^{* -} Polling Station where the ballots of Special Electors were intermixed (Rule 93, of the Election (Amendment) Rules, 1986).

ELECTIONS TO THE COUNCIL OF THE COUVA/TABAQUITE/TALPARO CORPORATION, 2013 ELECTORAL DISTRICT OF CLAXTON BAY/POINTE-A-PIERRE

POLLING DIVISION	POLLING STATION	VOTES	CAST FOR EACH CAN	IDIDATE	REJECTED BALLOTS	VOTES CAST	ELECTORAL LIST
NUMBER	ADDRESS	KHAN-MOHAMMED, SHAZEEDA NADIA U.N.C.	LEWIS, ENOCH P.N.M.	MARK-BASCOMBE, PATRINA I.L.P.	NUMBER AT EACH POLLING STATION	NUMBER AT EACH POLLING STATION	NUMBER OF NAMES ON LIST BY POLLING DIVISION
	TOTALS BROUGHT FORWARD	2403	1375	1033	15	4826	9540
3320	POINTE-A-PIERRE GOV'T SPECIAL SCHOOL CASUARINA DRIVE, PETROTRIN, POINTE-A-PIERRE.	0	5	4	0	9	41
3325	POINTE-A-PIERRE GOV'T SPECIAL SCHOOL CASUARINA DRIVE, PETROTRIN, POINTE-A-PIERRE.	11	22	22	0	55	156
3330	POINTE-A-PIERRE GOV'T SPECIAL SCHOOL CASUARINA DRIVE, PETROTRIN, POINTE-A-PIERRE.	27	33	15	0	75	179
3331-01	PLAISANCE PARK REGIONAL COMPLEX LONG CIRCULAR ROAD, PLAISANCE PARK, POINTE-A-PIERRE.	17	181	30	0	228	960
3331-02	PLAISANCE PARK REGIONAL COMPLEX LONG CIRCULAR ROAD, PLAISANCE PARK, POINTE-A-PIERRE.	18	188	32	0	238	
	TOTALS	2,476	1,804	1,136	15	5,431	10,876

I hereby certify that the foregoing is a Statement of the Poll showing the number of votes cast for each Candidate, and do on this 22nd day of October, 2013 declare SHAZEEDA NADIA KHAN-MOHAMMED elected.

EVERIL ANTHONY ROSS
Returning Officer
Electoral District of CLAXTON BAY/POINTE-A-PIERRE

ELECTIONS TO THE COUNCIL OF THE COUVA/TABAQUITE/TALPARO CORPORATION, 2013 ELECTORAL DISTRICT OF CARATAL/TORTUGA

POLLING DIVISION	POLLING STATION	VOTES	CAST FOR EACH CAN	DIDATE	REJECTED BALLOTS	VOTES CAST	ELECTORAL LIST
NUMBER	ADDRESS	KOWLESSAR, RISHI I.L.P.	POORAN MAHARAJ, SURESH U.N.C.	WATSON, SETHJEARD P.N.M.	NUMBER AT EACH POLLING STATION	NUMBER AT EACH POLLING STATION	NUMBER OF NAMES ON LIST BY POLLING DIVISION
3080	TORTUGA GOVERNMENT SCHOOL CEDAR HILL ROAD, TORTUGA.	94	172	35	2	303	648
3081	BREAD OF LIFE CENTRE (CHURCH HALL) 246, INDIAN TRAIL VILLAGE, INDIAN TRAIL.	43	104	36	2	185	452
3205	BREAD OF LIFE CENTRE (CHURCH HALL) 246, INDIAN TRAIL VILLAGE, INDIAN TRAIL.	34	74	60	0	168	439
3245-01	FORRES PARK SERVOL LIFE CENTRE CEDAR HILL ROAD, FORRES PARK.	63	167	5	1	236	1,045
3245-02	FORRES PARK SERVOL LIFE CENTRE CEDAR HILL ROAD, FORRES PARK.	49	196	4	0	249	
3250-01	MAYO R.C. SCHOOL 5-7 D'ABADIE STREET, MAYO .	56	96	83	0	235	1,086
	TOTALS CARRIED FORWARD	339	809	223	5	1,376	3,670

ELECTIONS TO THE COUNCIL OF THE COUVA/TABAQUITE/TALPARO CORPORATION, 2013 ELECTORAL DISTRICT OF CARATAL/TORTUGA

POLLING DIVISION	POLLING STATION	VOTES	CAST FOR EACH CAN	DIDATE	REJECTED BALLOTS	VOTES CAST	ELECTORAL LIST
NUMBER	ADDRESS	KOWLESSAR, RISHI I.L.P.	POORAN MAHARAJ, SURESH U.N.C.	WATSON, SETHJEARD P.N.M.	NUMBER AT EACH POLLING STATION	NUMBER AT EACH POLLING STATION	NUMBER OF NAMES ON LIST BY POLLING DIVISION
	TOTALS BROUGHT FORWARD	339	809	223	5	1,376	3,670
3250-02	MAYO R.C. SCHOOL 5-7 D'ABADIE STREET, MAYO.	56	124	32	2	214	
3270	BONNE AVENTURE PRESBYTERIAN SCHOOL SCHOOL TRACE, BONNE AVENTURE.	48	135	15	0	198	477
3271	BONNE AVENTURE PRESBYTERIAN SCHOOL SCHOOL TRACE, BONNE AVENTURE.	69	104	19	0	192	500
3272	WHITELAND COMMUNITY CENTRE COROSAL ROAD, WHITELAND.	42	105	45	1	193	437
3275-01	BONNE AVENTURE PRESBYTERIAN SCHOOL SCHOOL TRACE, BONNE AVENTURE.	44	129	37	0	210	774
3275-02	BONNE AVENTURE PRESBYTERIAN SCHOOL SCHOOL TRACE, BONNE AVENTURE.	40	153	11	0	204	
	TOTALS CARRIED FORWARD	638	1,559	382	8	2,587	5,858

ELECTIONS TO THE COUNCIL OF THE COUVA/TABAQUITE/TALPARO CORPORATION, 2013 ELECTORAL DISTRICT OF CARATAL/TORTUGA

POLLING DIVISION	POLLING STATION	VOTES	CAST FOR EACH CAN	IDIDATE	REJECTED BALLOTS	VOTES CAST	ELECTORAL LIST
NUMBER	ADDRESS	KOWLESSAR, RISHI I.L.P.	POORAN MAHARAJ, SURESH U.N.C.	WATSON, SETHJEARD P.N.M.	NUMBER AT EACH POLLING STATION	NUMBER AT EACH POLLING STATION	NUMBER OF NAMES ON LIST BY POLLING DIVISION
	TOTALS BROUGHT FORWARD	638	1,559	382	8	2,587	5,858
3276	GASPARILLO SECONDARY SCHOOL RAHAMAN AVENUE, BONNE AVENTURE ROAD, GASPARILLO.	28	93	61	1	183	444
*3280-1	GASPARILLO GOVERNMENT PRIMARY SCHOOL CHURCH STREET, GASPARILLO.	50	94	103	0	247	894
3280-2	GASPARILLO GOVERNMENT PRIMARY SCHOOL CHURCH STREET, GASPARILLO.	45	101	67	0	213	
3281	CARATAL SACRED HEART R.C SCHOOL GASPARILLO CARATAL ROAD, CARATAL.	55	71	119	1	246	585
3282	CARATAL SACRED HEART R.C SCHOOL GASPARILLO CARATAL ROAD, CARATAL.	14	83	17	1	115	237
3285	MACAULAY GOVERNMENT SCHOOL HERMITAGE ROAD, HERMITAGE VILLAGE, CLAXTON BAY.	52	279	19	0	350	565
	TOTALS	882	2,280	768	11	3,941	8,583

^{* -} Polling Station where the ballots of Special Electors were intermixed (Rule 93, of the Election (Amendment) Rules, 1986).

ELECTIONS TO THE COUNCIL OF THE COUVA/TABAQUITE/TALPARO CORPORATION, 2013 ELECTORAL DISTRICT OF CARATAL/TORTUGA

POLLING DIVISION	POLLING STATION	VOTES	VOTES CAST FOR EACH CANDIDATE			VOTES CAST	ELECTORAL LIST
NUMBER	ADDRESS	KOWLESSAR, RISHI I.L.P.	POORAN MAHARAJ, SURESH U.N.C.	WATSON, SETHJEARD P.N.M.	NUMBER AT EACH POLLING STATION	NUMBER AT EACH POLLING STATION	NUMBER OF NAMES ON LIST BY POLLING DIVISION
	TOTALS BROUGHT FORWARD	882	2,280	768	11	3,941	8,583
3286	MACAULAY GOVERNMENT SCHOOL HERMITAGE ROAD, HERMITAGE VILLAGE, CLAXTON BAY.	32	86	17	0	135	264
3287	CARATAL SACRED HEART R.C. SCHOOL GASPARILLO-CARATAL ROAD, CARATAL.	20	11	51	0	82	175
3290-01	CARATAL SACRED HEART R.C. SCHOOL GASPARILLO-CARATAL ROAD, CARATAL.	27	18	152	1	198	891
3290-02	CARATAL SACRED HEART R.C. SCHOOL GASPARILLO-CARATAL ROAD, CARATAL.	39	36	127	1	203	
	TOTALS	1,000	2,431	1,115	13	4,559	9,913

I hereby certify that the foregoing is a Statement of the Poll showing the number of votes cast for each Candidate, and do on this 22nd day of October, 2013 declare SURESH POORAN MAHARAJ elected.

EVERIL ROSS
Returning Officer
Electoral District of CARATAL/TORTUGA

ELECTIONS TO THE COUNCIL OF THE COUVA/TABAQUITE/TALPARO CORPORATION, 2013 ELECTORAL DISTRICT OF GASPARILLO/BONNE AVENTURE

POLLING DIVISION	POLLING STATION	VOTES	CAST FOR EACH CAN	DIDATE	REJECTED BALLOTS	VOTES CAST	ELECTORAL LIST
NUMBER	ADDRESS	ALI, SAFRAZ NAVEED U.N.C.	GRANT, WENDELL I.L.P.	SEEGOBIN, DEORAJ P.N.M.	NUMBER AT EACH POLLING STATION	NUMBER AT EACH POLLING STATION	NUMBER OF NAMES ON LIST BY POLLING DIVISION
3335-01	GASPARILLO HINDU SCHOOL RAMSAWAK MAHARAJ TRACE, GASPARILLO.	58	58	179	1	296	1,355
3335-02	GASPARILLO HINDU SCHOOL RAMSAWAK MAHARAJ TRACE, GASPARILLO.	129	70	116	0	315	
3340	VOS GOVERNMENT SCHOOL CHARLES STREET SOUTH, GASPARILLO.	180	38	72	0	290	561
3341	VOS GOVERNMENT SCHOOL CHARLES STREET SOUTH, GASPARILLO.	197	108	82	3	390	685
3345	VOS GOVERNMENT SCHOOL CHARLES STREET SOUTH, GASPARILLO.	192	58	80	3	333	657
3350-01	GASPARILLO HINDU SCHOOL RAMSAWAK MAHARAJ TRACE, GASPARILLO.	111	35	67	0	213	899
	TOTALS CARRIED FORWARD	867	367	596	7	1,837	4,157

ELECTIONS TO THE COUNCIL OF THE COUVA/TABAQUITE/TALPARO CORPORATION, 2013 ELECTORAL DISTRICT OF GASPARILLO/BONNE AVENTURE

POLLING DIVISION	POLLING STATION	VOTES	CAST FOR EACH CAN	DIDATE	REJECTED BALLOTS	VOTES CAST	ELECTORAL LIST
NUMBER	ADDRESS	ALI, SAFRAZ NAVEED U.N.C.	GRANT, WENDELL I.L.P.	SEEGOBIN, DEORAJ P.N.M.	NUMBER AT EACH POLLING STATION	NUMBER AT EACH POLLING STATION	NUMBER OF NAMES ON LIST BY POLLING DIVISION
	TOTALS BROUGHT FORWARD	867	367	596	7	1,837	4,157
3350-02	GASPARILLO HINDU SCHOOL RAMSAWAK MAHARAJ TRACE, GASPARILLO.	127	43	35	1	206	
3351-01	GASPARILLO SECONDARY SCHOOL RAHAMAN AVENUE, BONNE AVENTURE ROAD, HAPPY HILL, GASPARILLO.	71	46	87	0	204	800
3351-02	GASPARILLO SECONDARY SCHOOL RAHAMAN AVENUE, BONNE AVENTURE ROAD, HAPPY HILL, GASPARILLO.	95	32	37	0	164	
3352-01	GASPARILLO GOVERNMENT SCHOOL CHURCH STREET, GASPARILLO.	83	43	96	1	223	763
*3352-02	GASPARILLO GOVERNMENT SCHOOL CHURCH STREET, GASPARILLO.	139	50	32	1	222	
3353-01	GASPARILLO SECONDARY SCHOOL RAHAMAN AVENUE, BONNE AVENTURE ROAD, HAPPY HILL, GASPARILLO.	87	50	119	0	256	1,194
	TOTALS CARRIED FORWARD	1,469	631	1,002	10	3,112	6,914

^{* -} Polling Station where the ballots of Special Electors were intermixed (Rule 93, of the Election (Amendment) Rules, 1986).

ELECTIONS TO THE COUNCIL OF THE COUVA/TABAQUITE/TALPARO CORPORATION, 2013 ELECTORAL DISTRICT OF GASPARILLO/BONNE AVENTURE

POLLING DIVISION	POLLING STATION	VOTES	CAST FOR EACH CAN	DIDATE	REJECTED BALLOTS	VOTES CAST	ELECTORAL LIST
NUMBER	ADDRESS	ALI, SAFRAZ NAVEED U.N.C.	GRANT, WENDELL I.L.P.	SEEGOBIN, DEORAJ P.N.M.	NUMBER AT EACH POLLING STATION	NUMBER AT EACH POLLING STATION	NUMBER OF NAMES ON LIST BY POLLING DIVISION
	TOTALS BROUGHT FORWARD	1,469	631	1,002	10	3,112	6,914
3353-02	GASPARILLO SECONDARY SCHOOL RAHAMAN AVENUE, BONNE AVENTURE ROAD, HAPPY HILL, GASPARILLO.	137	43	93	0	273	
3355	HAPPY HILL HINDU SCHOOL BONNE AVENTURE ROAD, GASPARILLO.	160	56	115	0	331	718
3356	HAPPY HILL HINDU SCHOOL BONNE AVENTURE ROAD, GASPARILLO.	99	27	169	1	296	552
3360-01	GASPARILLO SECONDARY SCHOOL RAHAMAN AVENUE, BONNE AVENTURE ROAD, HAPPY HILL, GASPARILLO.	227	63	58	1	349	1,439
3360-02	GASPARILLO SECONDARY SCHOOL RAHAMAN AVENUE, BONNE AVENTURE ROAD, HAPPY HILL, GASPARILLO.	261	72	25	7	365	
	TOTALS	2,353	892	1,462	19	4,726	9,623

I hereby certify that the foregoing is a Statement of the Poll showing the number of votes cast for each Candidate, and do on this 22nd day of October, 2013 declare SAFRAZ NAVEED ALI elected.

EVERIL ROSS

Returning Officer

Electoral District of GASPARILLO/BONNE AVENTURE

ELECTIONS TO THE COUNCIL OF THE COUVA/TABAQUITE/TALPARO CORPORATION, 2013 ELECTORAL DISTRICT OF LAS LOMAS/SAN RAFAEL

POLLING DIVISION	POLLING STATION	VOTES	CAST FOR EACH CAN	DIDATE	REJECTED BALLOTS	VOTES CAST	ELECTORAL LIST
NUMBER	ADDRESS	MOHAMMED, ANJIE I.L.P.	PATHRON, CANDIDA CAMELIA P.N.M.	SAROOP, DHANRAJ U.N.C.	NUMBER AT EACH POLLING STATION	NUMBER AT EACH POLLING STATION	NUMBER OF NAMES ON LIST BY POLLING DIVISION
*2055-01	SAN RAFAEL R.C. SCHOOL TUMPUNA ROAD, SAN RAFAEL.	112	70	82	1	265	1,634
2055-02	SAN RAFAEL R.C. SCHOOL TUMPUNA ROAD, SAN RAFAEL.	86	59	87	0	232	
2055-03	SAN RAFAEL R.C. SCHOOL TUMPUNA ROAD, SAN RAFAEL.	55	31	81	0	167	
2680-01	LAS LOMAS NO. 2 GOV'T. SCHOOL CARONI SOUTH BANK ROAD, LAS LOMAS NO. 2.	108	27	149	0	284	2,342
2680-02	LAS LOMAS NO. 2 GOV'T. SCHOOL CARONI SOUTH BANK ROAD, LAS LOMAS NO. 2.	117	28	162	1	308	
2680-03	LAS LOMAS NO. 2 GOV'T. SCHOOL CARONI SOUTH BANK ROAD, LAS LOMAS NO. 2.	99	22	178	0	299	
	TOTALS CARRIED FORWARD	577	237	739	2	1,555	3,976

^{* -} Polling Station where the ballots of Special Electors were intermixed (Rule 93, of the Election (Amendment) Rules, 1986).

POLLING DIVISION	POLLING STATION	VOTES	CAST FOR EACH CAN	DIDATE	REJECTED BALLOTS	VOTES CAST	ELECTORAL LIST
NUMBER	ADDRESS	MOHAMMED, ANJIE I.L.P.	PATHRON, CANDIDA CAMELIA P.N.M.	SAROOP, DHANRAJ U.N.C.	NUMBER AT EACH POLLING STATION	NUMBER AT EACH POLLING STATION	NUMBER OF NAMES ON LIST BY POLLING DIVISION
	TOTALS BROUGHT FORWARD	577	237	739	2	1,555	3,976
2680-04	LAS LOMAS NO. 2 GOV'T. SCHOOL CARONI SOUTH BANK ROAD, LAS LOMAS NO. 2.	73	18	94	2	187	
2690-01	LAS LOMAS R.C. SCHOOL L.P. NO. 192 LAS LOMAS NO. 1, LAS LOMAS.	85	84	55	0	224	1,854
2690-02	LAS LOMAS R.C. SCHOOL L.P. NO. 192 LAS LOMAS NO. 1, LAS LOMAS.	99	72	65	0	236	
2690-03	LAS LOMAS R.C. SCHOOL L.P. NO. 192 LAS LOMAS NO. 1, LAS LOMAS.	95	51	98	1	245	
2691	MADRAS GOVERNMENT SCHOOL MADRAS ROAD, CUNUPIA.	72	11	102	0	185	408
2692-01	MADRAS GOVERNMENT SCHOOL MADRAS ROAD, CUNUPIA.	85	33	122	1	241	1,874
	TOTALS CARRIED FORWARD	1,086	506	1,275	6	2,873	8,112

ELECTIONS TO THE COUNCIL OF THE COUVA/TABAQUITE/TALPARO CORPORATION, 2013 ELECTORAL DISTRICT OF LAS LOMAS/SAN RAFAEL

POLLING DIVISION	POLLING STATION	VOTES	CAST FOR EACH CAN	DIDATE	REJECTED BALLOTS	VOTES CAST	ELECTORAL LIST
NUMBER	ADDRESS	MOHAMMED, ANJIE I.L.P.	PATHRON, CANDIDA CAMELIA P.N.M.	SAROOP, DHANRAJ U.N.C.	NUMBER AT EACH POLLING STATION	NUMBER AT EACH POLLING STATION	NUMBER OF NAMES ON LIST BY POLLING DIVISION
	TOTALS BROUGHT FORWARD	1,086	506	1,275	6	2,873	8,112
2692-02	MADRAS GOVERNMENT SCHOOL MADRAS ROAD, CUNUPIA.	94	14	114	1	223	
2692-03	MADRAS GOVERNMENT SCHOOL MADRAS ROAD, CUNUPIA.	136	22	150	2	310	
2693	MADRAS GOVERNMENT SCHOOL MADRAS ROAD, CUNUPIA.	149	9	150	0	308	716
2706	WARRENVILLE PRESBYTERIAN SCHOOL SOUTHERN MAIN ROAD, WARRENVILLE.	63	18	168	1	250	525
2717	WARRENVILLE T.I.A. MUSLIM SCHOOL SOUTHERN MAIN ROAD, WARRENVILLE.	52	19	122	0	193	410
	TOTALS	1,580	588	1,979	10	4,157	9,763

I hereby certify that the foregoing is a Statement of the Poll showing the number of votes cast for each Candidate, and do on this 22nd day of October, 2013 declare DHANRAJ SAROOP elected.

ANDREW RAMNARACE
Returning Officer
Electoral District of LAS LOMAS/SAN RAFAEL

POLLING DIVISION	POLLING STATION	VOTES	CAST FOR EACH CAN	DIDATE	REJECTED BALLOTS	VOTES CAST	ELECTORAL LIST
NUMBER	ADDRESS	GOODING, RENIE P.N.M.	MOHAMMED, CHARMON JEANELLE I.L.P.	RAMPERSAD, RYAN U.N.C.	NUMBER AT EACH POLLING STATION	NUMBER AT EACH POLLING STATION	NUMBER OF NAMES ON LIST BY POLLING DIVISION
2056-01	BRAZIL SECONDARY SCHOOL BRAZIL ARENA ROAD, BRAZIL VILLAGE.	106	65	34	0	205	1,094
2056-02	BRAZIL SECONDARY SCHOOL BRAZIL ARENA ROAD, BRAZIL VILLAGE.	86	66	48	1	201	
2060	TALPARO R.C. SCHOOL SCHOOL STREET, TALPARO.	97	51	82	0	230	566
2065-01	MUNDO NUEVO R.C. SCHOOL 56, JOHN DILLON TRACE, MUNDO NUEVO.	62	40	60	0	162	842
2065-02	MUNDO NUEVO R.C. SCHOOL 56, JOHN DILLON TRACE, MUNDO NUEVO.	51	34	74	0	159	
2070	TALPARO R.C. SCHOOL SCHOOL STREET, TALPARO.	5	21	61	0	87	188
	TOTALS CARRIED FORWARD	407	277	359	1	1,044	2,690

POLLING DIVISION	POLLING STATION	VOTES	CAST FOR EACH CAN	DIDATE	REJECTED BALLOTS	VOTES CAST	ELECTORAL LIST
NUMBER	ADDRESS	GOODING, RENIE P.N.M.	MOHAMMED, CHARMON JEANELLE I.L.P.	RAMPERSAD, RYAN U.N.C.	NUMBER AT EACH POLLING STATION	NUMBER AT EACH POLLING STATION	NUMBER OF NAMES ON LIST BY POLLING DIVISION
	TOTALS BROUGHT FORWARD	407	277	359	1	1,044	2,690
2075	TALPARO R.C. SCHOOL SCHOOL STREET, TALPARO.	23	24	6	0	53	152
2080-01	SAN RAFAEL PARISH HALL L.P. NO. 196 TUMPUNA ROAD, SAN RAFAEL JUNCTION.	103	69	66	0	238	1,325
2080-02	SAN RAFAEL PARISH HALL L.P. NO. 196 TUMPUNA ROAD, SAN RAFAEL JUNCTION.	100	72	83	0	255	
2670-01	TODD'S ROAD R.C. SCHOOL FLETCHER'S ROAD, TODD'S ROAD.	112	35	177	1	325	1,307
2670-02	TODD'S ROAD R.C. SCHOOL FLETCHER'S ROAD, TODD'S ROAD.	83	45	195	3	326	
*2671	TALPARO R.C. SCHOOL SCHOOL STREET, TALPARO.	98	32	33	1	164	207
	TOTALS CARRIED FORWARD	926	554	919	6	2,405	5,681

^{* -} Polling Station where the ballots of Special Electors were intermixed (Rule 93, of the Election (Amendment) Rules, 1986).

POLLING DIVISION	POLLING STATION	VOTES	CAST FOR EACH CAN	DIDATE	REJECTED BALLOTS	VOTES CAST	ELECTORAL LIST
NUMBER	ADDRESS	GOODING, RENIE P.N.M.	MOHAMMED, CHARMON JEANELLE I.L.P.	RAMPERSAD, RYAN U.N.C.	NUMBER AT EACH POLLING STATION	NUMBER AT EACH POLLING STATION	NUMBER OF NAMES ON LIST BY POLLING DIVISION
	TOTALS BROUGHT FORWARD	926	554	919	6	2,405	5,681
2675	LAS LOMAS R.C. SCHOOL L.P. NO. 192 LAS LOMAS NO. 1, LAS LOMAS.	26	111	146	0	283	648
2780-01	RAGOONANAN ROAD GOV'T SCHOOL RAGOONANAN ROAD, LONGDENVILLE.	22	92	95	0	209	1,632
2780-02	RAGOONANAN ROAD GOV'T SCHOOL RAGOONANAN ROAD, LONGDENVILLE.	25	78	119	0	222	
2780-03	RAGOONANAN ROAD GOV'T SCHOOL RAGOONANAN ROAD, LONGDENVILLE.	26	91	158	0	275	
2785	PALMISTE GOVERNMENT SCHOOL SCHOOL ROAD, PALMISTE.	54	129	113	0	296	713
2805-01	RAGOONANAN ROAD GOV'T SCHOOL RAGOONANAN ROAD, LONGDENVILLE.	79	104	137	0	320	2,082
	TOTALS	1,158	1,159	1,687	6	4,010	10,756

POLLING DIVISION	POLLING STATION	VOTES CAST FOR EACH CANDIDATE			REJECTED BALLOTS	VOTES CAST	ELECTORAL LIST
NUMBER	ADDRESS	GOODING, RENIE P.N.M.	MOHAMMED, CHARMON JEANELLE I.L.P.	RAMPERSAD, RYAN U.N.C.	NUMBER AT EACH POLLING STATION	NUMBER AT EACH POLLING STATION	NUMBER OF NAMES ON LIST BY POLLING DIVISION
	TOTALS BROUGHT FORWARD	1,158	1,159	1,687	6	4,010	10,756
2805-02	RAGOONANAN ROAD GOV'T SCHOOL RAGOONANAN ROAD, LONGDENVILLE.	55	110	133	0	298	
2805-03	RAGOONANAN ROAD GOV'T SCHOOL RAGOONANAN ROAD, LONGDENVILLE.	41	87	208	0	336	
	TOTALS	1,254	1,356	2,028	6	4,644	10,756

I hereby certify that the foregoing is a Statement of the Poll showing the number of votes cast for each Candidate, and do on this 22nd day of October, 2013 declare RYAN RAMPERSAD elected.

ANDREW RAMNARACE
Returning Officer
Electoral District of LONGDENVILLE/TALPARO

ELECTIONS TO THE COUNCIL OF THE COUVA/TABAQUITE/TALPARO CORPORATION, 2013 ELECTORAL DISTRICT OF PIPARO/SAN PEDRO/TABAQUITE

POLLING DIVISION	POLLING STATION	VOTES	CAST FOR EACH CAN	NDIDATE	REJECTED BALLOTS	VOTES CAST	ELECTORAL LIST
NUMBER	ADDRESS	AWONG, HENRY U.N.C.	FIGARO, VINDRA P.N.M.	PERSAD-MOHAMMED, FARALEE I.L.P.	NUMBER AT EACH POLLING STATION	NUMBER AT EACH POLLING STATION	NUMBER OF NAMES ON LIST BY POLLING DIVISION
2590	SANTA RITA R.C. SCHOOL TABAQUITE-RIO CLARO ROAD, SAN PEDRO, POOLE.	164	4	32	2	202	351
2635-01	SANTA RITA R.C. SCHOOL TABAQUITE-RIO CLARO ROAD, SAN PEDRO, POOLE.	62	101	74	0	237	1,006
2635-02	SANTA RITA R.C. SCHOOL TABAQUITE-RIO CLARO ROAD, SAN PEDRO, POOLE.	118	63	51	0	232	
2636	TORRIB TRACE PRESBYTERIAN SCHOOL TORRIB-TABAQUITE ROAD, TORRIB TRACE.	91	29	59	0	179	416
2640	TORRIB TRACE PRESBYTERIAN SCHOOL TORRIB-TABAQUITE ROAD, TORRIB TRACE.	182	68	97	0	347	683
*2641-01	TABAQUITE SECONDARY SCHOOL MANUEL JUNCTION, GUARACARA-TABAQUITE ROAD, TABAQUITE.	72	58	124	1	255	795
	TOTALS CARRIED FORWARD	689	323	437	3	1,452	3,251

^{* -} Polling Station where the ballots of Special Electors were intermixed (Rule 93, of the Election (Amendment) Rules, 1986).

POLLING DIVISION	POLLING STATION	VOTES	CAST FOR EACH CAI	NDIDATE	REJECTED BALLOTS	VOTES CAST	ELECTORAL LIST
NUMBER	ADDRESS	AWONG, HENRY U.N.C.	FIGARO, VINDRA P.N.M.	PERSAD-MOHAMMED, FARALEE I.L.P.	NUMBER AT EACH POLLING STATION	NUMBER AT EACH POLLING STATION	NUMBER OF NAMES ON LIST BY POLLING DIVISION
	TOTALS BROUGHT FORWARD	689	323	437	3	1,452	3,251
2641-02	TABAQUITE SECONDARY SCHOOL MANUEL JUNCTION, GUARACARA-TABAQUITE ROAD, TABAQUITE.	76	24	75	0	175	
2645-01	TABAQUITE R.C. SCHOOL SAND HILL ROAD, TABAQUITE.	76	38	126	1	241	939
2645-02	TABAQUITE R.C. SCHOOL SAND HILL ROAD, TABAQUITE.	66	34	142	1	243	
2650	TABAQUITE EARLY CHILDHOOD CENTRE MAIN ROAD, TABAQUITE.	93	38	81	0	212	474
3255	GUARACARA HINDU SCHOOL GUARACARA JUNCTION, GUARACARA. TABAQUITE.	112	18	97	0	227	516
3260	PIPARO PRESBYTERIAN SCHOOL PASCUAL ROAD, PIPARO.	170	8	79	0	257	610
	TOTALS CARRIED FORWARD	1,282	483	1,037	5	2,807	5,790

ELECTIONS TO THE COUNCIL OF THE COUVA/TABAQUITE/TALPARO CORPORATION, 2013 ELECTORAL DISTRICT OF PIPARO/SAN PEDRO/TABAQUITE

POLLING DIVISION	POLLING STATION	VOTES	CAST FOR EACH CAN	NDIDATE	REJECTED BALLOTS	VOTES CAST	ELECTORAL LIST
NUMBER	ADDRESS	AWONG, HENRY U.N.C.	FIGARO, VINDRA P.N.M.	PERSAD-MOHAMMED, FARALEE I.L.P.	NUMBER AT EACH POLLING STATION	NUMBER AT EACH POLLING STATION	NUMBER OF NAMES ON LIST BY POLLING DIVISION
	TOTALS BROUGHT FORWARD	1,282	483	1,037	5	2,807	5,790
3261-01	PIPARO PRESBYTERIAN SCHOOL PASCUAL ROAD, PIPARO.	125	12	40	1	178	755
3261-02	PIPARO PRESBYTERIAN SCHOOL PASCUAL ROAD, PIPARO.	95	5	40	0	140	
3265-01	RIVERSDALE PRESBYTERIAN SCHOOL GUARACARA-TABAQUITE ROAD, RIVERSDALE, WILLIAMSVILLE.	110	31	67	1	209	973
3265-02	RIVERSDALE PRESBYTERIAN SCHOOL GUARACARA-TABAQUITE ROAD, RIVERSDALE, WILLIAMSVILLE.	147	35	49	1	232	
3266	RIVERSDALE PRESBYTERIAN SCHOOL GUARACARA-TABAQUITE ROAD, RIVERSDALE, WILLIAMSVILLE.	95	76	69	0	240	558
3365-01	WHITELAND COMMUNITY CENTRE COROSAL ROAD, WHITELAND.	126	70	44	0	240	1,787
	TOTALS	1,980	712	1,346	8	4,046	9,863

ELECTIONS TO THE COUNCIL OF THE COUVA/TABAQUITE/TALPARO CORPORATION, 2013 ELECTORAL DISTRICT OF PIPARO/SAN PEDRO/TABAQUITE

POLLING DIVISION	POLLING STATION	VOTES CAST FOR EACH CANDIDATE			REJECTED BALLOTS	VOTES CAST	ELECTORAL LIST
NUMBER	ADDRESS	AWONG, HENRY U.N.C.	FIGARO, VINDRA P.N.M.	PERSAD-MOHAMMED, FARALEE I.L.P.	NUMBER AT EACH POLLING STATION	NUMBER AT EACH POLLING STATION	NUMBER OF NAMES ON LIST BY POLLING DIVISION
3365-02 3365-03	TOTALS BROUGHT FORWARD WHITELAND COMMUNITY CENTRE COROSAL ROAD, WHITELAND. WHITELAND COMMUNITY CENTRE COROSAL ROAD, WHITELAND.	1,980 120 217	712 51 40	1,346 47 82	8 0 0	4,046 218 339	9,863
	TOTALS	2,317	803	1,475	8	4,603	9,863

I hereby certify that the foregoing is a Statement of the Poll showing the number of votes cast for each Candidate, and do on this 22nd day of October, 2013 declare HENRY AWONG elected.

LAUMAN ESPINOZA
Returning Officer
Electoral District of PIPARO/SAN PEDRO/TABAQUITE

POLLING

DIVISION

PALMISTE.

POLLING STATION

TOTALS CARRIED FORWARD

VOTES CAST FOR EACH CANDIDATE

REJECTED

BALLOTS

5

1,395

3,081

VOTES

CAST

ELECTORAL

LIST

259

484

647

ELECTIONS TO THE COUNCIL OF THE COUVA/TABAQUITE/TALPARO CORPORATION, 2013 ELECTORAL DISTRICT OF CAPARO/MAMORAL

POLLING DIVISION	POLLING STATION	VOTES (CAST FOR EACH CAN	IDIDATE	REJECTED BALLOTS	VOTES CAST	ELECTORAL LIST
NUMBER	ADDRESS	FRANCIS, NEIL U.N.C.	MANSANO, RICARDO P.N.M.	MIGUEL, Angus I.L.P.	NUMBER AT EACH POLLING STATION	NUMBER AT EACH POLLING STATION	NUMBER OF NAMES ON LIST BY POLLING DIVISION
	TOTALS BROUGHT FORWARD	647	259	484	5	1,395	3,081
2790-01	CAPARO R.C. SCHOOL BRASSO-CAPARO VALLEY ROAD, CAPARO.	71	32	57	0	160	748
2790-02	CAPARO R.C. SCHOOL BRASSO-CAPARO VALLEY ROAD, CAPARO.	122	22	56	0	200	
2795	PALMISTE GOVERNMENT SCHOOL SCHOOL ROAD, PALMISTE.	107	42	68	0	217	432
2796-01	PALMISTE GOVERNMENT SCHOOL SCHOOL ROAD, PALMISTE.	121	46	98	3	268	1,701
2796-02	PALMISTE GOVERNMENT SCHOOL SCHOOL ROAD, PALMISTE.	125	21	101	1	248	
2796-03	PALMISTE GOVERNMENT SCHOOL SCHOOL ROAD, PALMISTE.	158	22	104	0	284	
	TOTALS CARRIED FORWARD	1,351	444	968	9	2,772	5,962

ELECTIONS TO THE COUNCIL OF THE COUVA/TABAQUITE/TALPARO CORPORATION, 2013 ELECTORAL DISTRICT OF CAPARO/MAMORAL

POLLING DIVISION	POLLING STATION	VOTES (CAST FOR EACH CAN	IDIDATE	REJECTED BALLOTS	VOTES CAST	ELECTORAL LIST
NUMBER	ADDRESS	FRANCIS, NEIL U.N.C.	MANSANO, RICARDO P.N.M.	MIGUEL, ANGUS I.L.P.	NUMBER AT EACH POLLING STATION	NUMBER AT EACH POLLING STATION	NUMBER OF NAMES ON LIST BY POLLING DIVISION
	TOTALS BROUGHT FORWARD	1,351	444	968	9	2,772	5,962
*3015-01	CAPARO R.C. SCHOOL BRASSO-CAPARO VALLEY ROAD, CAPARO.	145	26	124	1	296	832
3015-02	CAPARO R.C. SCHOOL BRASSO CAPRAO VALLEY ROAD, CAPARO.	127	7	79	0	213	
3020	FLANAGIN TOWN R.C. SCHOOL BRASSO CAPARO VALLEY ROAD, FLANAGIN TOWN.	100	85	116	0	301	624
3025-01	TABAQUITE SECONDARY SCHOOL MANUEL JUNCTION, GUARACARA-TABAQUITE ROAD, TABAQUITE.	62	54	100	1	217	1,002
3025-02	TABAQUITE SECONDARY SCHOOL MANUEL JUNCTION, GUARACARA-TABAQUITE ROAD, TABAQUITE.	75	25	109	0	209	
3030	GRAN COUVA R.C. SCHOOL ESPERANZA ROAD, PEPPER VILLAGE, GRAN COUVA.	72	11	61	0	144	339
	TOTALS	1,932	652	1,557	11	4,152	8,759

^{* -} Polling Station where the ballots of Special Electors were intermixed (Rule 93, of the Election (Amendment) Rules, 1986).

Appendix I

ELECTIONS TO THE COUNCIL OF THE COUVA/TABAQUITE/TALPARO CORPORATION, 2013 ELECTORAL DISTRICT OF CAPARO/MAMORAL

POLLING DIVISION	POLLING STATION	VOTES (CAST FOR EACH CAN	REJECTED BALLOTS	VOTES CAST	ELECTORAL LIST	
NUMBER	ADDRESS	FRANCIS, NEIL U.N.C.	MANSANO, RICARDO P.N.M.	MIGUEL, ANGUS I.L.P.	NUMBER AT EACH POLLING STATION	NUMBER AT EACH POLLING STATION	NUMBER OF NAMES ON LIST BY POLLING DIVISION
3075	TOTALS BROUGHT FORWARD COUVA/TABAQUITE/TALPARO REG. CORP. OFFICE COUVA ROAD, GRAN COUVA.	1,932 78	652 19	1,557 58	11 0	4,152 155	8,759 380
	TOTALS	2,010	671	1,615	11	4,307	9,139

I hereby certify that the foregoing is a Statement of the Poll showing the number of votes cast for each Candidate, and do on this 22nd day of October, 2013 declare NEIL FRANCIS elected.

LAUMAN ESPINOZA
Returning Officer
Electoral District of CAPARO / MAMORAL

ELECTIONS TO THE COUNCIL OF THE PENAL/DEBE CORPORATION, 2013 ELECTORAL DISTRICT OF PALMISTE/HERMITAGE

POLLING DIVISION	POLLING STATION	VOTES	CAST FOR EACH CAN	DIDATE	REJECTED BALLOTS	VOTES CAST	ELECTORAL LIST
NUMBER	ADDRESS	BIPTAR, HARRY P.N.M.	HALL, ROLAND U.N.C.	SOOKOO, CHARRAN KRISHNA I.L.P.	NUMBER AT EACH POLLING STATION	NUMBER AT EACH POLLING STATION	NUMBER OF NAMES ON LIST BY POLLING DIVISION
3755-01	HERMITAGE COMMUNITY CENTRE DUMFRIES ROAD, HERMITAGE SETTLEMENT.	14	172	28	0	214	809
3755-02	HERMITAGE COMMUNITY CENTRE DUMFRIES ROAD, HERMITAGE SETTLEMENT.	7	164	19	0	190	
3781-01	ST. BENEDICT'S COLLEGE SOUTHERN MAIN ROAD, LA ROMAIN.	101	56	24	0	181	919
3781-02	ST. BENEDICT'S COLLEGE SOUTHERN MAIN ROAD, LA ROMAIN.	74	112	36	0	222	
3785	LA ROMAINE R.C. SCHOOL VICTORIA STREET EXTENSION, (OPPOSITE HEALTH CENTRE), LA ROMAINE.	90	82	41	1	214	475
*3787	ST. BENEDICT'S COLLEGE SOUTHERN MAIN ROAD, LA ROMAIN.	133	92	48	0	273	472
	TOTALS CARRIED FORWARD	419	678	196	1	1,294	2,675

^{* -} Polling Station where the ballots of Special Electors were intermixed (Rule 93, of the Election (Amendment) Rules, 1986).

ELECTIONS TO THE COUNCIL OF THE PENAL/DEBE CORPORATION, 2013 ELECTORAL DISTRICT OF PALMISTE/HERMITAGE

POLLING DIVISION	POLLING STATION	VOTES	REJECTED BALLOTS	VOTES CAST	ELECTORAL LIST		
NUMBER	ADDRESS	BIPTAR, HARRY P.N.M.	HALL, ROLAND U.N.C.	SOOKOO, CHARRAN KRISHNA I.L.P.	NUMBER AT EACH POLLING STATION	NUMBER AT EACH POLLING STATION	NUMBER OF NAMES ON LIST BY POLLING DIVISION
3795-04	TOTALS BROUGHT FORWARD CANAAN PRESBYTERIAN SCHOOL SAN FERNANDO-SIPARIA-ERIN ROAD, DUNCAN VILLAGE.	945 81	1,532 117	540 77	5 3	3,022 278	7,737
3795-05	CANAAN PRESBYTERIAN SCHOOL SAN FERNANDO-SIPARIA-ERIN ROAD, DUNCAN VILLAGE.	66	111	38	0	215	
3877	LA ROMAINE R.C. SCHOOL VICTORIA STREET EXTENSION, (OPPOSITE HEALTH CENTRE), LA ROMAINE.	85	109	65	0	259	628
	TOTALS	1,177	1,869	720	8	3,774	8,365

I hereby certify that the foregoing is a Statement of the Poll showing the number of votes cast for each Candidate, and do on this 22nd day of October, 2013 declare ROLAND HALL elected.

ROMA RAMDEEN
Returning Officer
Electoral District of PALMISTE/HERMITAGE

POLLING

DIVISION

POLLING STATION

LA PLAISANCE ROAD, LA ROMAIN.

TOTALS CARRIED FORWARD

VOTES CAST FOR EACH CANDIDATE

REJECTED

BALLOTS

VOTES

CAST

1,403

3

ELECTORAL

LIST

4,296

875

290

235

ELECTIONS TO THE COUNCIL OF THE PENAL/DEBE CORPORATION, 2013 ELECTORAL DISTRICT OF LA FORTUNE

POLLING DIVISION	POLLING STATION	VOTES	CAST FOR EACH CAN	DIDATE	REJECTED BALLOTS	VOTES CAST	ELECTORAL LIST
NUMBER	ADDRESS	BYNOE, ANSELM I.L.P.	LAL, SHELDON U.N.C.	RAMBHAROSE, CLIFFORD P.N.M.	NUMBER AT EACH POLLING STATION	NUMBER AT EACH POLLING STATION	NUMBER OF NAMES ON LIST BY POLLING DIVISION
	TOTALS BROUGHT FORWARD	235	875	290	3	1,403	4,296
3770-02	BIEN VENUE PRESBYTERIAN SCHOOL LA PLAISANCE ROAD, LA ROMAIN.	51	103	159	0	313	
3770-03	BIEN VENUE PRESBYTERIAN SCHOOL LA PLAISANCE ROAD, LA ROMAIN.	35	108	75	0	218	
3775-01	LA ROMAIN SECONDARY SCHOOL CHURCH STREET EAST, LA ROMAIN.	70	124	71	1	266	1,463
3775-02	LA ROMAIN SECONDARY SCHOOL CHURCH STREET EAST, LA ROMAIN.	73	153	68	0	294	
3776-01	LA ROMAIN SECONDARY SCHOOL CHURCH STREET EAST, LA ROMAIN.	31	33	96	2	162	892
3776-02	LA ROMAIN SECONDARY SCHOOL CHURCH STREET EAST, LA ROMAIN.	44	74	81	1	200	
	TOTALS	539	1,470	840	7	2,856	6,651

ELECTIONS TO THE COUNCIL OF THE PENAL/DEBE CORPORATION, 2013 ELECTORAL DISTRICT OF LA FORTUNE

POLLING DIVISION	POLLING STATION	VOTES	REJECTED BALLOTS	VOTES CAST	ELECTORAL LIST		
NUMBER	ADDRESS	BYNOE, ANSELM I.L.P.	LAL, SHELDON U.N.C.	RAMBHAROSE, CLIFFORD P.N.M.	NUMBER AT EACH POLLING STATION	NUMBER AT EACH POLLING STATION	NUMBER OF NAMES ON LIST BY POLLING DIVISION
*3780-01	TOTALS BROUGHT FORWARD ST. BENEDICT'S COLLEGE SOUTHERN MAIN ROAD, LA ROMAIN.	539 50	1,470 141	840 112	7	2,856 304	6,651 1,809
3780-02	ST. BENEDICT'S COLLEGE SOUTHERN MAIN ROAD, LA ROMAIN.	35	129	90	1	255	
3780-03	ST. BENEDICT'S COLLEGE SOUTHERN MAIN ROAD, LA ROMAIN.	51	148	81	1	281	
	TOTALS	675	1,888	1,123	10	3,696	8,460

^{* -} Polling Station where the ballots of Special Electors were intermixed (Rule 93, of the Election (Amendment) Rules, 1986).

I hereby certify that the foregoing is a Statement of the Poll showing the number of votes cast for each Candidate, and do on this 22nd day of October, 2013 declare SHELDON LAL elected.

ROMA RAMDEEN
Returning Officer
Electoral District of LA FORTUNE

ELECTIONS TO THE COUNCIL OF THE PENAL/DEBE CORPORATION, 2013 ELECTORAL DISTRICT OF BRONTE

POLLING DIVISION	POLLING STATION	VOTES	CAST FOR EACH CA	NDIDATE	REJECTED BALLOTS	VOTES CAST	ELECTORAL LIST
NUMBER	ADDRESS	BROWNE-ALLAH, ADRINA KERIN I.L.P.	JULIEN, BRIAN NOEL U.N.C.	QUAMMIE, GERARD ADRIAN DAVE P.N.M.	NUMBER AT EACH POLLING STATION	NUMBER AT EACH POLLING STATION	NUMBER OF NAMES ON LIST BY POLLING DIVISION
3690-01	LENGUA PRESBYTERIAN PRIMARY SCHOOL PAPOURIE ROAD, LENGUA.	56	138	12	2	208	1,000
3690-02	LENGUA PRESBYTERIAN PRIMARY SCHOOL PAPOURIE ROAD, LENGUA.	68	188	7	0	263	£
3695-01	INVERNESS PRESBYTERIAN SCHOOL PAPOURIE ROAD, UPPER BARRACKPORE.	37	107	9	0	153	838
3695-02	INVERNESS PRESBYTERIAN SCHOOL PAPOURIE ROAD, UPPER BARRACKPORE.	36	142	6	2	186	
*3820-01	PICTON PRESBYTERIAN SCHOOL PAPOURIE ROAD, PICTON.	69	165	44	1	279	1,486
3820-02	PICTON PRESBYTERIAN SCHOOL PAPOURIE ROAD, PICTON.	48	168	20	0	236	
	TOTALS CARRIED FORWARD	314	908	98	5	1,325	3,324

^{* -} Polling Station where the ballots of Special Electors were intermixed (Rule 93, of the Election (Amendment) Rules, 1986).

POLLING DIVISION	POLLING STATION	VOTES	CAST FOR EACH CAI	NDIDATE	REJECTED BALLOTS	VOTES CAST	ELECTORAL LIST
NUMBER	ADDRESS	BROWNE-ALLAH, ADRINA KERIN I.L.P.	JULIEN, BRIAN NOEL U.N.C.	QUAMMIE, GERARD ADRIAN DAVE P.N.M.	NUMBER AT EACH POLLING STATION	NUMBER AT EACH POLLING STATION	NUMBER OF NAMES ON LIST BY POLLING DIVISION
	TOTALS BROUGHT FORWARD	314	908	98	5	1,325	3,324
3820-03	PICTON PRESBYTERIAN SCHOOL PAPOURIE ROAD, PICTON.	37	192	23	1	253	
3825-01	GOLCONDA COMMUNITY CENTRE GOLCONDA ROAD, GOLCONDA VILLAGE.	72	183	59	1	315	2,045
3825-02	GOLCONDA COMMUNITY CENTRE GOLCONDA ROAD, GOLCONDA VILLAGE.	68	185	59	0	312	
3825-03	GOLCONDA COMMUNITY CENTRE GOLCONDA ROAD, GOLCONDA VILLAGE.	71	204	51	1	327	
3830	ST. JOHN'S A.C. SCHOOL CIPERO ROAD, ST. JOHN'S VILLAGE.	75	159	83	0	317	729
3835-01	MONKEY TOWN GOV'T PRIMARY SCHOOL PAPOURIE ROAD, MONKEY TOWN.	30	138	0	1	169	787
	TOTALS	667	1,969	373	9	3,018	6,885

ELECTIONS TO THE COUNCIL OF THE PENAL/DEBE CORPORATION, 2013 ELECTORAL DISTRICT OF BRONTE

POLLING DIVISION	POLLING STATION	VOTES	VOTES CAST FOR EACH CANDIDATE				ELECTORAL LIST
NUMBER	ADDRESS	BROWNE-ALLAH, ADRINA KERIN I.L.P.	JULIEN, BRIAN NOEL U.N.C.	QUAMMIE, GERARD ADRIAN DAVE P.N.M.	NUMBER AT EACH POLLING STATION	NUMBER AT EACH POLLING STATION	NUMBER OF NAMES ON LIST BY POLLING DIVISION
	TOTALS BROUGHT FORWARD	667	1,969	373	9	3,018	6,885
3835-02	MONKEY TOWN GOV'T PRIMARY SCHOOL PAPOURIE ROAD, MONKEY TOWN.	38	144	2	1	185	
3840-01	ST. JOHN'S A.C. SCHOOL CIPERO ROAD, ST. JOHN'S VILLAGE.	58	124	35	0	217	1,156
3840-02	ST. JOHN'S A.C. SCHOOL CIPERO ROAD, ST. JOHN'S VILLAGE.	66	122	21	0	209	
3870	STE. MADELEINE SECONDARY SCHOOL CORINTH ROAD, CORINTH, STE. MADELEINE.	30	55	8	0	93	215
	TOTALS	859	2,414	439	10	3,722	8,256

I hereby certify that the foregoing is a Statement of the Poll showing the number of votes cast for each Candidate, and do on this 22nd day of October, 2013 declare BRIAN NOEL JULIEN elected.

CECIL BAILEY
Returning Officer
Electoral District of BRONTE

ELECTIONS TO THE COUNCIL OF THE PENAL/DEBE CORPORATION, 2013 ELECTORAL DISTRICT OF DEBE EAST/ L'ESPERANCE/UNION HALL

POLLING DIVISION	POLLING STATION	VOTE	S CAST FOR EACH CA	NDIDATE	REJECTED BALLOTS	VOTES CAST	ELECTORAL LIST
NUMBER	ADDRESS	BRATHWAITE, STEPHEN P.N.M.	JAIMUNGAL-KHAN, MARSHA U.N.C.	MENDOZA, CLARANCE GARFIELD R. I.L.P.	NUMBER AT EACH POLLING STATION	NUMBER AT EACH POLLING STATION	NUMBER OF NAMES ON LIST BY POLLING DIVISION
3730-01	DEBE HINDU SCHOOL SAN FERNANDO-SIPARIA-ERIN ROAD, DEBE.	9	164	33	0	206	799
3730-02	DEBE HINDU SCHOOL SAN FERNANDO-SIPARIA-ERIN ROAD, DEBE.	1	156	29	3	189	
3800-01	CANAAN PRESBYTERAN SCHOOL SAN FERNANDO-SIPARIA-ERIN ROAD, DUNCAN VILLAGE.	52	126	49	1	228	1,503
3800-02	CANAAN PRESBYTERAN SCHOOL SAN FERNANDO-SIPARIA-ERIN ROAD, DUNCAN VILLAGE.	38	112	47	1	198	
3800-03	CANAAN PRESBYTERAN SCHOOL SAN FERNANDO-SIPARIA-ERIN ROAD, DUNCAN VILLAGE.	26	145	56	0	227	
3805-01	HERMITAGE PRESBYTERIAN SCHOOL DUMFRIES ROAD, HERMITAGE.	26	195	87	0	308	1,280
	TOTALS CARRIED FORWARD	152	898	301	5	1,356	3,582

ELECTIONS TO THE COUNCIL OF THE PENAL/DEBE CORPORATION, 2013 ELECTORAL DISTRICT OF DEBE EAST/L'ESPERANCE/UNION HALL

POLLING DIVISION	POLLING STATION	VOTE	S CAST FOR EACH CA	NDIDATE	REJECTED BALLOTS	VOTES CAST	ELECTORAL LIST
NUMBER	ADDRESS	BRATHWAITE, STEPHEN P.N.M.	JAIMUNGAL-KHAN, MARSHA U.N.C.	MENDOZA, CLARANCE GARFIELD R. I.L.P.	NUMBER AT EACH POLLING STATION	NUMBER AT EACH POLLING STATION	NUMBER OF NAMES ON LIST BY POLLING DIVISION
	TOTALS BROUGHT FORWARD	152	898	301	5	1,356	3,582
3805-02	HERMITAGE PRESBYTERIAN SCHOOL DUMFRIES ROAD, HERMITAGE.	11	207	68	1	287	
3810-01	PICTON PRESBYTERIAN SCHOOL PAPOURIE ROAD, PICTON.	39	121	46	1	207	1,606
3810-02	PICTON PRESBYTERIAN SCHOOL PAPOURIE ROAD, PICTON.	37	134	44	1	216	
3810-03	PICTON PRESBYTERIAN SCHOOL PAPOURIE ROAD, PICTON.	33	180	61	0	274	
3815-01	DEBE COMMUNITY CENTRE WELLINGTON ROAD, DEBE.	12	129	42	1	184	848
3815-02	DEBE COMMUNITY CENTRE WELLINGTON ROAD, DEBE.	3	175	56	0	234	
	TOTALS CARRIED FORWARD	287	1,844	618	9	2,758	6,036

ELECTIONS TO THE COUNCIL OF THE PENAL/DEBE CORPORATION, 2013 ELECTORAL DISTRICT OF DEBE EAST/ L'ESPERANCE/UNION HALL

POLLING DIVISION	POLLING STATION	VOTE	S CAST FOR EACH CA	NDIDATE	REJECTED BALLOTS	VOTES CAST	ELECTORAL LIST
NUMBER	ADDRESS	BRATHWAITE, STEPHEN P.N.M.	JAIMUNGAL-KHAN, MARSHA U.N.C.	MENDOZA, CLARANCE GARFIELD R. I.L.P.	NUMBER AT EACH POLLING STATION	NUMBER AT EACH POLLING STATION	NUMBER OF NAMES ON LIST BY POLLING DIVISION
	TOTALS BROUGHT FORWARD	287	1,844	618	9	2,758	6,036
*3871-01	SOUTHERN ACADEMY OF S.D.A. PALMISTE BRANCH STREET, DUNCAN VILLAGE.	234	104	84	4	426	3,328
3871-02	SOUTHERN ACADEMY OF S.D.A. PALMISTE BRANCH STREET, DUNCAN VILLAGE.	199	95	56	0	350	
3871-03	SOUTHERN ACADEMY OF S.D.A. PALMISTE BRANCH STREET, DUNCAN VILLAGE.	161	104	79	0	344	
3871-04	SOUTHERN ACADEMY OF S.D.A. PALMISTE BRANCH STREET, DUNCAN VILLAGE.	45	117	51	1	214	
3871-05	SOUTHERN ACADEMY OF S.D.A. PALMISTE BRANCH STREET, DUNCAN VILLAGE.	124	78	47	0	249	
	TOTALS	1,050	2,342	935	14	4,341	9,364

^{* -} Polling Station where the ballots of Special Electors were intermixed (Rule 93, of the Election (Amendment) Rules, 1986).

I hereby certify that the foregoing is a Statement of the Poll showing the number of votes cast for each Candidate, and do on this 22nd day of October, 2013 declare MARSHA JAIMUNGAL-KHAN elected.

CECIL BAILEY
Returning Officer
Electoral District of DEBE EAST/L' ESPERANCE/UNION HALL

ELECTIONS TO THE COUNCIL OF THE PENAL/DEBE CORPORATION, 2013 ELECTORAL DISTRICT OF DEBE WEST

POLLING DIVISION	POLLING STATION	VOTES	CAST FOR EACH CAN	IDIDATE	REJECTED BALLOTS	VOTES CAST	ELECTORAL LIST
NUMBER	ADDRESS	MOONAN, THAKOOR I.L.P.	RAMNATH, RAJESH P.N.M.	RAMPERSAD, VIJAY DEVANAND U.N.C.	NUMBER AT EACH POLLING STATION	NUMBER AT EACH POLLING STATION	NUMBER OF NAMES ON LIST BY POLLING DIVISION
3735	DEBE HINDU SCHOOL SAN FERNANDO-SIPARIA-ERIN ROAD, DEBE.	22	2	218	1	243	506
*3736-01	DEBE PRESBYTERIAN SCHOOL NO. 1 PERIWINKLE DRIVE, OFF WELLINGTON ROAD, DEBE.	60	10	218	0	288	1,143
3736-02	DEBE PRESBYTERIAN SCHOOL NO. 1 PERIWINKLE DRIVE, OFF WELLINGTON ROAD, DEBE.	43	1	213	1	258	
3740	PARVATI GIRLS' HINDU COLLEGE SAN FERNANDO-SIPARIA-ERIN ROAD, DEBE.	41	6	278	0	325	715
3745	PARVATI GIRLS' HINDU COLLEGE SAN FERNANDO-SIPARIA-ERIN ROAD, DEBE.	27	8	210	2	247	521
4215-01	SUCHIT TRACE HINDU SCHOOL RAILWAY LINE ROAD, SUCHIT TRACE, PENAL.	41	8	266	3	318	1,214
	TOTALS CARRIED FORWARD	234	35	1,403	7	1,679	4,099

^{* -} Polling Station where the ballots of Special Electors were intermixed (Rule 93, of the Election (Amendment) Rules, 1986).

ELECTIONS TO THE COUNCIL OF THE PENAL/DEBE CORPORATION, 2013 ELECTORAL DISTRICT OF DEBE WEST

POLLING DIVISION	POLLING STATION	VOTES	CAST FOR EACH CAN	IDIDATE	REJECTED BALLOTS	VOTES CAST	ELECTORAL LIST
NUMBER	ADDRESS	MOONAN, THAKOOR I.L.P.	RAMNATH, RAJESH P.N.M.	RAMPERSAD, VIJAY DEVANAND U.N.C.	NUMBER AT EACH POLLING STATION	NUMBER AT EACH POLLING STATION	NUMBER OF NAMES ON LIST BY POLLING DIVISION
	TOTALS BROUGHT FORWARD	234	35	1,403	7	1,679	4,099
4215-02	SUCHIT TRACE HINDU SCHOOL RAILWAY LINE ROAD, SUCHIT TRACE, PENAL.	42	9	256	0	307	
4220-01	PENAL GOVERNMENT PRIMARY SCHOOL SAN FERNANDO-SIPARIA-ERIN ROAD, ABDOOL VILLAGE, PENAL.	86	2	191	0	279	1,003
4220-02	PENAL GOVERNMENT PRIMARY SCHOOL SAN FERNANDO-SIPARIA-ERIN ROAD, ABDOOL VILLAGE, PENAL.	46	6	216	0	268	
4225-01	PENAL PRESBYTERIAN SCHOOL SAN FERNANDO-SIPARIA-ERIN ROAD, PENAL.	48	8	171	0	227	989
4225-02	PENAL PRESBYTERIAN SCHOOL SAN FERNANDO-SIPARIA-ERIN ROAD, PENAL.	41	1	183	0	225	
4330-01	PENAL PRESBYTERIAN SCHOOL SAN FERNANDO-SIPARIA-ERIN ROAD, PENAL.	56	18	134	0	208	935
	TOTALS	553	79	2,554	7	3,193	7,026

ELECTIONS TO THE COUNCIL OF THE PENAL/DEBE CORPORATION, 2013 ELECTORAL DISTRICT OF DEBE WEST

POLLING DIVISION	POLLING STATION	VOTES CAST FOR EACH CANDIDATE			REJECTED BALLOTS	VOTES CAST	ELECTORAL LIST
NUMBER	ADDRESS	MOONAN, THAKOOR I.L.P.	RAMNATH, RAJESH P.N.M.	RAMPERSAD, VIJAY DEVANAND U.N.C.	NUMBER AT EACH POLLING STATION	NUMBER AT EACH POLLING STATION	NUMBER OF NAMES ON LIST BY POLLING DIVISION
	TOTALS BROUGHT FORWARD	553	79	2,554	7	3,193	7,026
4330-02	PENAL PRESBYTERIAN SCHOOL SAN FERNANDO-SIPARIA-ERIN ROAD, PENAL.	46	7	174	1	228	
4335	TULSA TRACE HINDU SCHOOL NO. 175 GOPEE TRACE, PENAL.	55	5	212	0	272	578
	TOTALS	654	91	2,940	8	3,693	7,604

I hereby certify that the foregoing is a Statement of the Poll showing the number of votes cast for each Candidate, and do on this 22nd day of October, 2013 declare VIJAY DEVANAND RAMPERSAD elected.

SHAHEED MOHAMMED
Returning Officer
Electoral District of DEBE WEST

ELECTIONS TO THE COUNCIL OF THE PENAL/DEBE CORPORATION, 2013 ELECTORAL DISTRICT OF PENAL

POLLING DIVISION	POLLING STATION	VOTES CAST FOR EACH CANDIDATE			REJECTED BALLOTS	VOTES CAST	ELECTORAL LIST
NUMBER	ADDRESS	BOODRAM, SHANTY U.N.C.	BRIDGELAL, DEODATH I.L.P.	KOYLASS, CECIL P.N.M.	NUMBER AT EACH POLLING STATION	NUMBER AT EACH POLLING STATION	NUMBER OF NAMES ON LIST BY POLLING DIVISION
4275-01	CLARKE ROAD HINDU SCHOOL CLARKE ROAD, PENAL.	176	22	1	0	199	827
4275-02	CLARKE ROAD HINDU SCHOOL CLARKE ROAD, PENAL.	186	55	1	0	242	
4280-01	PENAL SECONDARY SCHOOL OLIVIERRE DRIVE, PENAL.	80	25	50	1	156	833
4280-02	PENAL SECONDARY SCHOOL OLIVIERRE DRIVE, PENAL.	111	35	51	0	197	
4285-01	PENAL SECONDARY SCHOOL OLIVIERRE DRIVE, PENAL.	34	37	123	0	194	926
4285-02	PENAL SECONDARY SCHOOL OLIVIERRE DRIVE, PENAL.	66	32	72	1	171	
	TOTALS CARRIED FORWARD	653	206	298	2	1,159	2,586

ELECTIONS TO THE COUNCIL OF THE PENAL/DEBE CORPORATION, 2013 ELECTORAL DISTRICT OF PENAL

POLLING DIVISION	POLLING STATION	VOTES	CAST FOR EACH CAN	IDIDATE	REJECTED BALLOTS	VOTES CAST	ELECTORAL LIST
NUMBER	ADDRESS	BOODRAM, SHANTY U.N.C.	BRIDGELAL, DEODATH I.L.P.	KOYLASS, CECIL P.N.M.	NUMBER AT EACH POLLING STATION	NUMBER AT EACH POLLING STATION	NUMBER OF NAMES ON LIST BY POLLING DIVISION
	TOTALS BROUGHT FORWARD	653	206	298	2	1,159	2,586
4290-01	PENAL SECONDARY SCHOOL OLIVIERRE DRIVE, PENAL.	183	54	15	0	252	966
4290-02	PENAL SECONDARY SCHOOL OLIVIERRE DRIVE, PENAL.	197	49	8	1	255	,
4320-01	DAYANAND MEMORIAL (A.P.S.) VEDIC SCHOOL RAMJOHN AVENUE, PENAL.	148	50	28	1	227	1,126
4320-02	DAYANAND MEMORIAL (A.P.S.) VEDIC SCHOOL RAMJOHN AVENUE, PENAL.	198	21	28	0	247	
*4325	ST. DOMINIC'S R.C. SCHOOL OLIVIERRE DRIVE, PENAL.	117	40	108	0	265	616
4345-01	POWERGEN SPORTS CLUB SYNE VILLAGE, PENAL.	148	23	38	0	209	1,523
	TOTALS	1,644	443	523	4	2,614	6,817

^{* -} Polling Station where the ballots of Special Electors were intermixed (Rule 93, of the Election (Amendment) Rules, 1986).

ELECTIONS TO THE COUNCIL OF THE PENAL/DEBE CORPORATION, 2013 ELECTORAL DISTRICT OF PENAL

POLLING DIVISION	POLLING STATION	VOTES CAST FOR EACH CANDIDATE			REJECTED BALLOTS	VOTES CAST	ELECTORAL LIST
NUMBER	ADDRESS	BOODRAM, SHANTY U.N.C.	BRIDGELAL, DEODATH I.L.P.	KOYLASS, CECIL P.N.M.	NUMBER AT EACH POLLING STATION	NUMBER AT EACH POLLING STATION	NUMBER OF NAMES ON LIST BY POLLING DIVISION
4345-02	TOTALS BROUGHT FORWARD POWERGEN SPORTS CLUB SYNE VILLAGE, PENAL.	1,644 101	443 27	523 51	4 0	2,614 179	6,817
4345-03	POWERGEN SPORTS CLUB SYNE VILLAGE, PENAL.	174	38	18	3	233	
4350	POWERGEN SPORTS CLUB SYNE VILLAGE, PENAL.	226	41	41	1	309	653
	TOTALS	2,145	549	633	8	3,335	7,470

I hereby certify that the foregoing is a Statement of the Poll showing the number of votes cast for each Candidate, and do on this 22nd day of October, 2013 declare SHANTY BOODRAM elected.

SHAHEED MOHAMMED
Returning Officer
Electoral District of PENAL

ELECTIONS TO THE COUNCIL OF THE PENAL/DEBE CORPORATION, 2013 ELECTORAL DISTRICT OF BARRACKPORE WEST

POLLING DIVISION	POLLING STATION	VOTES CAST FOR	EACH CANDIDATE	REJECTED BALLOTS	VOTES CAST	ELECTORAL LIST
NUMBER	ADDRESS	COLLIN, KARISSA I.L.P.	SOOKOO, PREMCHAND U.N.C.	NUMBER AT EACH POLLING STATION	NUMBER AT EACH POLLING STATION	NUMBER OF NAMES ON LIST BY POLLING DIVISION
3710-01	MOHESS ROAD HINDU SCHOOL PANOO TRACE, OFF MOHESS ROAD, DEBE.	45	309	6	360	1,385
3710-02	MOHESS ROAD HINDU SCHOOL PANOO TRACE, OFF MOHESS ROAD, DEBE.	38	319	0	357	
3715-01	MONKEY TOWN GOVERNMENT PRIMARY SCHOOL PAPOURIE ROAD, MONKEY TOWN.	50	206	1	257	1,092
3715-02	MONKEY TOWN GOVERNMENT PRIMARY SCHOOL PAPOURIE ROAD, MONKEY TOWN.	70	151	0	221	
3720-01	RAMAI TRACE HINDU SCHOOL CONGO VILLAGE TRACE, DEBE.	47	199	0	246	1,129
3720-02	RAMAI TRACE HINDU SCHOOL CONGO VILLAGE TRACE, DEBE.	43	220	0	263	
	TOTALS CARRIED FORWARD	293	1,404	7	1,704	3,606

ELECTIONS TO THE COUNCIL OF THE PENAL/DEBE CORPORATION, 2013 ELECTORAL DISTRICT OF BARRACKPORE WEST

POLLING DIVISION	POLLING STATION	VOTES CAST FOR	EACH CANDIDATE	REJECTED BALLOTS	VOTES CAST	ELECTORAL LIST
NUMBER	ADDRESS	COLLIN, KARISSA I.L.P.	SOOKOO, PREMCHAND U.N.C.	NUMBER AT EACH POLLING STATION	NUMBER AT EACH POLLING STATION	NUMBER OF NAMES ON LIST BY POLLING DIVISION
	TOTALS BROUGHT FORWARD	293	1,404	7	1,704	3,606
3725-01	RAMAI TRACE HINDU SCHOOL CONGO VILLAGE TRACE, DEBE.	30	239	2	271	1,575
3725-02	RAMAI TRACE HINDU SCHOOL CONGO VILLAGE TRACE, DEBE.	40	206	0	246	
3725-03	RAMAI TRACE HINDU SCHOOL CONGO VILLAGE TRACE, DEBE.	45	291	8	344	
*4230-01	PENAL GOVERNMENT PRIMARY SCHOOL SAN FERNANDO-SIPARIA-ERIN ROAD, ABDOOL VILLAGE, PENAL.	63	203	1	267	1,047
4230-02	PENAL GOVERNMENT PRIMARY SCHOOL SAN FERNANDO-SIPARIA-ERIN ROAD, ABDOOL VILLAGE, PENAL.	54	213	0	267	
4235-01	PENAL SECONDARY SCHOOL OLIVIERRE DRIVE, PENAL.	58	271	1	330	1,789
	TOTALS	583	2,827	19	3,429	8,017

^{* -} Polling Station where the ballots of Special Electors were intermixed (Rule 93, of the Election (Amendment) Rules, 1986).

ELECTIONS TO THE COUNCIL OF THE PENAL/DEBE CORPORATION, 2013 ELECTORAL DISTRICT OF BARRACKPORE WEST

POLLING DIVISION	POLLING STATION	VOTES CAST FOR	EACH CANDIDATE	REJECTED BALLOTS	VOTES CAST	ELECTORAL LIST
NUMBER	ADDRESS	COLLIN, SOOKOO, A KARISSA PREMCHAND P		NUMBER AT EACH POLLING STATION	NUMBER AT EACH POLLING STATION	NUMBER OF NAMES ON LIST BY POLLING DIVISION
	TOTALS BROUGHT FORWARD	583	2,827	19	3,429	8,017
4235-02	PENAL SECONDARY SCHOOL OLIVIERRE DRIVE, PENAL.	44	289	3	336	
4235-03	PENAL SECONDARY SCHOOL OLIVIERRE DRIVE, PENAL.	40	171	3	214	
	TOTALS	667	3,287	25	3,979	8,017

I hereby certify that the foregoing is a Statement of the Poll showing the number of votes cast for each Candidate, and do on this 22nd day of October, 2013 declare PREMCHAND SOOKOO elected.

SHAHEED MOHAMMED
Returning Officer
Electoral District of BARRACKPORE WEST

ELECTIONS TO THE COUNCIL OF THE PENAL/DEBE CORPORATION, 2013 ELECTORAL DISTRICT OF ROCHARD/BARRACKPORE EAST

POLLING DIVISION	POLLING STATION	VOTES	VOTES CAST FOR EACH CANDIDATE			VOTES CAST	ELECTORAL LIST
NUMBER	ADDRESS	ALLADIN, VEENA P.N.M.	MITCHELL-KHAN, PATRICIA LYSTRA I.L.P.	RAMLAKHAN, VISHNU U.N.C.	NUMBER AT EACH POLLING STATION	NUMBER AT EACH POLLING STATION	NUMBER OF NAMES ON LIST BY POLLING DIVISION
*3700-01	BARRACKPORE WEST SECONDARY SCHOOL PAPOURIE ROAD, BARRACKPORE.	2	28	156	0	186	787
3700-02	BARRACKPORE WEST SECONDARY SCHOOL PAPOURIE ROAD, BARRACKPORE.	2	26	128	0	156	
3705-01	BARRACKPORE WEST SECONDARY SCHOOL PAPOURIE ROAD, BARRACKPORE	5	59	152	0	216	1,124
3705-02	BARRACKPORE WEST SECONDARY SCHOOL PAPOURIE ROAD, BARRACKPORE	7	52	187	2	248	
4240-01	CLARKE ROAD HINDU SCHOOL CLARKE ROAD, PENAL.	3	46	340	1	390	1,474
4240-02	CLARKE ROAD HINDU SCHOOL CLARKE ROAD, PENAL.	1	35	314	2	352	
	TOTALS CARRIED FORWARD	20	246	1,277	5	1,548	3,385

^{* -} Polling Station where the ballots of Special Electors were intermixed (Rule 93, of the Election (Amendment) Rules, 1986).

ELECTIONS TO THE COUNCIL OF THE PENAL/DEBE CORPORATION, 2013 ELECTORAL DISTRICT OF ROCHARD/BARRACKPORE EAST

POLLING DIVISION	POLLING STATION	VOTES	CAST FOR EACH CAN	DIDATE	REJECTED BALLOTS	VOTES CAST	ELECTORAL LIST
NUMBER	ADDRESS	ALLADIN, VEENA P.N.M.	MITCHELL-KHAN, PATRICIA LYSTRA I.L.P.	RAMLAKHAN, VISHNU U.N.C.	NUMBER AT EACH POLLING STATION	NUMBER AT EACH POLLING STATION	NUMBER OF NAMES ON LIST BY POLLING DIVISION
	TOTALS BROUGHT FORWARD	20	246	1,277	5	1,548	3,385
4245-01	CLARKE ROCHARD GOV'T PRIMARY SCHOOL CLARKE ROAD, PENAL.	1	38	201	0	240	1,735
4245-02	CLARKE ROCHARD GOV'T PRIMARY SCHOOL CLARKE ROAD, PENAL.	1	33	197	3	234	
4245-03	CLARKE ROCHARD GOV'T PRIMARY SCHOOL CLARKE ROAD, PENAL.	0	37	262	3	302	
4250-01	CLARKE ROCHARD GOV'T PRIMARY SCHOOL CLARKE ROAD, PENAL.	21	27	162	1	211	1,792
4250-02	CLARKE ROCHARD GOV'T PRIMARY SCHOOL CLARKE ROAD, PENAL.	10	30	159	0	199	
4250-03	CLARKE ROCHARD GOV'T PRIMARY SCHOOL CLARKE ROAD, PENAL.	17	43	262	2	324	
	TOTALS	70	454	2,520	14	3,058	6,912

ELECTIONS TO THE COUNCIL OF THE PENAL/DEBE CORPORATION, 2013 ELECTORAL DISTRICT OF ROCHARD/BARRACKPORE EAST

POLLING DIVISION	POLLING STATION	VOTES CAST FOR EACH CANDIDATE			REJECTED BALLOTS	VOTES CAST	ELECTORAL LIST
NUMBER	ADDRESS	ALLADIN, VEENA P.N.M.	MITCHELL-KHAN, PATRICIA LYSTRA I.L.P.	RAMLAKHAN, VISHNU U.N.C.	NUMBER AT EACH POLLING STATION	NUMBER AT EACH POLLING STATION	NUMBER OF NAMES ON LIST BY POLLING DIVISION
	TOTALS BROUGHT FORWARD	70	454	2,520	14	3,058	6,912
4270-01	CLARKE ROCHARD GOV'T PRIMARY SCHOOL CLARKE ROAD, PENAL.	19	45	199	1	264	1,243
4270-02	CLARKE ROCHARD GOV'T PRIMARY SCHOOL CLARKE ROAD, PENAL.	7	36	242	1	286	
	TOTALS	96	535	2,961	16	3,608	8,155

I hereby certify that the foregoing is a Statement of the Poll showing the number of votes cast for each Candidate, and do on this 22nd day of October, 2013 declare VISHNU RAMLAKHAN elected.

RAYMOND ANTHONY SEEPAUL
Returning Officer
Electoral District of ROCHARD/BARRACKPORE EAST

ELECTIONS TO THE COUNCIL OF THE PENAL/DEBE CORPORATION, 2013 ELECTORAL DISTRICT OF QUINAM/MORNE DIABLO

POLLING DIVISION	POLLING STATION	VOTES	CAST FOR EACH CAN	IDIDATE	REJECTED BALLOTS	VOTES CAST	ELECTORAL LIST
NUMBER	ADDRESS	BABOOLAL, RENATA I.L.P.	PERSADIE, MARIO LINCOLN P.N.M.	RAMNATH, DIPTEE U.N.C.	NUMBER AT EACH POLLING STATION	NUMBER AT EACH POLLING STATION	NUMBER OF NAMES ON LIST BY POLLING DIVISION
4255-01	PENAL ROCK ROAD R.C. SCHOOL 8 MM, PENAL ROCK ROAD, PENAL.	50	50	261	1	362	1,475
4255-02	PENAL ROCK ROAD R.C. SCHOOL 8 MM, PENAL ROCK ROAD, PENAL.	44	38	281	0	363	
*4260-01	MOOLCHAN TRACE COMMUNITY CENTRE MOOLCHAN TRACE, PENAL.	65	22	202	0	289	812
4260-02	MOOLCHAN TRACE COMMUNITY CENTRE MOOLCHAN TRACE, PENAL.	32	5	167	0	204	
4265-01	PENAL ROCK ROAD HINDU SCHOOL PENAL ROCK ROAD, PENAL.	28	4	304	2	338	1,162
4265-02	PENAL ROCK ROAD HINDU SCHOOL PENAL ROCK ROAD, PENAL.	20	9	271	0	300	
	TOTALS CARRIED FORWARD	239	128	1,486	3	1,856	3,449

^{* -} Polling Station where the ballots of Special Electors were intermixed (Rule 93, of the Election (Amendment) Rules, 1986).

ELECTIONS TO THE COUNCIL OF THE PENAL/DEBE CORPORATION, 2013 ELECTORAL DISTRICT OF QUINAM/MORNE DIABLO

POLLING DIVISION	POLLING STATION	VOTES	VOTES CAST FOR EACH CANDIDATE			VOTES CAST	ELECTORAL LIST
NUMBER	ADDRESS	BABOOLAL, RENATA I.L.P.	PERSADIE, MARIO LINCOLN P.N.M.	RAMNATH, DIPTEE U.N.C.	NUMBER AT EACH POLLING STATION	NUMBER AT EACH POLLING STATION	NUMBER OF NAMES ON LIST BY POLLING DIVISION
	TOTALS BROUGHT FORWARD	239	128	1,486	3	1,856	3,449
4295-01	PENAL ROCK ROAD PRESBYTERIAN SCHOOL PENAL ROCK ROAD, PENAL.	34	10	140	1	185	933
4295-02	PENAL ROCK ROAD PRESBYTERIAN SCHOOL PENAL ROCK ROAD, PENAL.	23	6	207	0	236	
4300-01	PENAL ROCK ROAD PRESBYTERIAN SCHOOL PENAL ROCK ROAD, PENAL.	42	32	151	1	226	1,049
4300-02	PENAL ROCK ROAD PRESBYTERIAN SCHOOL PENAL ROCK ROAD, PENAL.	55	31	210	2	298	
4305	MORNE DIABLO R.C. SCHOOL SCOTTS ROAD, MORNE DIABLO.	32	172	37	0	241	540
4310	MORNE DIABLO R.C. SCHOOL SCOTTS ROAD, MORNE DIABLO.	19	73	304	0	396	732
	TOTALS CARRIED FORWARD	444	452	2,535	7	3,438	6,703

ELECTIONS TO THE COUNCIL OF THE PENAL/DEBE CORPORATION, 2013 ELECTORAL DISTRICT OF QUINAM/MORNE DIABLO

POLLING DIVISION	POLLING STATION	VOTES	CAST FOR EACH CAN	REJECTED BALLOTS	VOTES CAST	ELECTORAL LIST	
NUMBER	ADDRESS	BABOOLAL, RENATA I.L.P.	PERSADIE, MARIO LINCOLN P.N.M.	RAMNATH, DIPTEE U.N.C.	NUMBER AT EACH POLLING STATION	NUMBER AT EACH POLLING STATION	NUMBER OF NAMES ON LIST BY POLLING DIVISION
	TOTALS BROUGHT FORWARD	444	452	2,535	7	3,438	6,703
4315-01	MORNE DIABLO R.C. SCHOOL SCOTTS ROAD, MORNE DIABLO.	29	36	172	0	237	1,098
4315-02	MORNE DIABLO R.C. SCHOOL SCOTTS ROAD, MORNE DIABLO.	41	29	234	4	308	,
4355-01	PENAL QUINAM GOVERNMENT SCHOOL PENAL QUINAM ROAD, PENAL.	31	38	211	3	283	1,027
4355-02	PENAL QUINAM GOVERNMENT SCHOOL PENAL QUINAM ROAD, PENAL.	24	22	211	2	259	
	TOTALS	569	577	3,363	16	4,525	8,828

I hereby certify that the foregoing is a Statement of the Poll showing the number of votes cast for each Candidate, and do on this 22nd day of October, 2013 declare DIPTEE RAMNATH elected.

RAYMOND ANTHONY SEEPAUL
Returning Officer
Electoral District of QUINAM/MORNE DIABLO

ELECTIONS TO THE COUNCIL OF THE PRINCES TOWN CORPORATION, 2013 ELECTORAL DISTRICT OF REFORM /MANAHAMBRE

POLLING DIVISION	POLLING STATION	VOTES	CAST FOR EACH CAI	NDIDATE	REJECTED BALLOTS	VOTES CAST	ELECTORAL LIST
NUMBER	ADDRESS	GARIB, TERRY P.N.M.	HART, JUDY BARBARA I.L.P.	KARAPAN, RAMESH U.N.C.	NUMBER AT EACH POLLING STATION	NUMBER AT EACH POLLING STATION	NUMBER OF NAMES ON LIST BY POLLING DIVISION
3366-01	REFORM COMMUNITY CENTRE GUARACARA TABAQUITE ROAD, REFORM VILLAGE.	35	42	155	1	233	1,061
3366-02	REFORM COMMUNITY CENTRE GUARACARA TABAQUITE ROAD, REFORM VILLAGE.	25	48	177	0	250	
3367	REFORM HINDU SCHOOL GUARACARA TABAQUITE ROAD, REFORM VILLAGE.	2	33	114	1	150	293
3370	REFORM HINDU SCHOOL GUARACARA TABAQUITE ROAD, REFORM VILLAGE.	7	57	113	2	179	329
3910-01	STE. MADELEINE GOVERNMENT SCHOOL MANAHAMBRE ROAD, STE. MADELEINE.	152	30	33	1	216	1,079
3910-02	STE. MADELEINE GOVERNMENT SCHOOL MANAHAMBRE ROAD, STE. MADELEINE.	156	34	57	0	247	
	TOTALS CARRIED FORWARD	377	244	649	5	1,275	2,762

ELECTIONS TO THE COUNCIL OF THE PRINCES TOWN CORPORATION, 2013 ELECTORAL DISTRICT OF REFORM /MANAHAMBRE

POLLING DIVISION	POLLING STATION	VOTES	CAST FOR EACH CAI	NDIDATE	REJECTED BALLOTS	VOTES CAST	ELECTORAL LIST
NUMBER	ADDRESS	GARIB, TERRY P.N.M.	HART, JUDY BARBARA I.L.P.	KARAPAN, RAMESH U.N.C.	NUMBER AT EACH POLLING STATION	NUMBER AT EACH POLLING STATION	NUMBER OF NAMES ON LIST BY POLLING DIVISION
	TOTALS BROUGHT FORWARD	377	244	649	5	1,275	2,762
3915	STE. MADELEINE GOVERNMENT SCHOOL MANAHAMBRE ROAD, STE. MADELEINE.	47	23	82	0	152	360
3935-01	JORDAN HILL PRESBYTERIAN SCHOOL MANAHAMBRE ROAD, JORDAN HILL VILLAGE.	74	34	67	0	175	889
3935-02	JORDAN HILL PRESBYTERIAN SCHOOL MANAHAMBRE ROAD, JORDAN HILL VILLAGE.	65	48	87	1	201	
3940-01	IERE VILLAGE GOVERNMENT SCHOOL FRIENDSHIP ROAD, IERE VILLAGE.	22	49	107	1	179	980
3940-02	IERE VILLAGE GOVERNMENT SCHOOL FRIENDSHIP ROAD, IERE VILLAGE.	17	66	157	3	243	
3945-01	PALMYRA (S.D.M.S.) HINDU SCHOOL NAPARIMA MAYARO ROAD, PALMYRA VILLAGE.	52	29	116	1	198	1,179
	TOTALS CARRIED FORWARD	654	493	1,265	11	2,423	6,170

ELECTIONS TO THE COUNCIL OF THE PRINCES TOWN CORPORATION, 2013 ELECTORAL DISTRICT OF REFORM /MANAHAMBRE

POLLING DIVISION	POLLING STATION	VOTES	CAST FOR EACH CA	NDIDATE	REJECTED BALLOTS	VOTES CAST	ELECTORAL LIST
NUMBER	ADDRESS	GARIB, TERRY P.N.M.	HART, JUDY BARBARA I.L.P.	KARAPAN, RAMESH U.N.C.	NUMBER AT EACH POLLING STATION	NUMBER AT EACH POLLING STATION	NUMBER OF NAMES ON LIST BY POLLING DIVISION
	TOTALS BROUGHT FORWARD	654	493	1,265	11	2,423	6,170
3945-02	PALMYRA (S.D.M.S.) HINDU SCHOOL NAPARIMA MAYARO ROAD, PALMYRA VILLAGE.	49	42	170	0	261	
3950	PALMYRA (S.D.M.S.) HINDU SCHOOL NAPARIMA MAYARO ROAD, PALMYRA VILLAGE.	19	81	178	0	278	700
4011-01	ST. CLEMENT (A.P.S.) VEDIC SCHOOL 104 NAPARIMA MAYARO ROAD, ST. CLEMENT VILLAGE.	112	29	48	1	190	946
4011-02	ST. CLEMENT (A.P.S.) VEDIC SCHOOL 104 NAPARIMA MAYARO ROAD, ST. CLEMENT VILLAGE.	118	30	63	0	211	
*4016	ST. CLEMENT (A.P.S.) VEDIC SCHOOL 104 NAPARIMA MAYARO ROAD, ST. CLEMENT VILLAGE.	50	8	22	0	80	86
	TOTALS	1,002	683	1,746	12	3,443	7,902

^{* -} Polling Station where the ballots of Special Electors were intermixed (Rule 93, of the Election (Amendment) Rules, 1986).

I hereby certify that the foregoing is a Statement of the Poll showing the number of votes cast for each Candidate, and do on this 22nd day of October, 2013 declare RAMESH KARAPAN elected.

DAVID GENE
Returning Officer
Electoral District of REFORM/MANAHAMBRE

ELECTIONS TO THE COUNCIL OF THE PRINCES TOWN CORPORATION, 2013 ELECTORAL DISTRICT OF BEN LOMOND/HARDBARGAIN/WILLIAMSVILLE

POLLING DIVISION	POLLING STATION	VOTES	CAST FOR EACH CAN	IDIDATE	REJECTED BALLOTS	VOTES CAST	ELECTORAL LIST
NUMBER	ADDRESS	NORTON, MILLICENT P.N.M.	SINGH, KRISHNA I.L.P.	SOOKHOO, VASHTI U.N.C.	NUMBER AT EACH POLLING STATION	NUMBER AT EACH POLLING STATION	NUMBER OF NAMES ON LIST BY POLLING DIVISION
3374	PALMYRA (S.D.M.S.) HINDU SCHOOL NAPARIMA MAYARO ROAD, PALMYRA VILLAGE.	20	73	113	1	207	546
3375	REFORM PRESBYTERIAN SCHOOL GUARACARA TABAQUITE ROAD, REFORM VILLAGE.	3	52	113	2	170	401
3376	REFORM PRESBYTERIAN SCHOOL GUARACARA TABAQUITE ROAD, REFORM VILLAGE.	12	83	202	0	297	726
*3377	REFORM PRESBYTERIAN SCHOOL GUARACARA TABAQUITE ROAD, REFORM VILLAGE.	28	44	92	0	164	230
3380	WILLIAMSVILLE SECONDARY SCHOOL GUARACARA TABAQUITE ROAD, WILLIAMSVILLE.	8	77	216	1	302	701
3385	BROTHERS PRESBYTERIAN SCHOOL 73 GARTH ROAD, WILLIAMSVILLE.	23	53	148	0	224	524
	TOTALS CARRIED FORWARD	94	382	884	4	1,364	3,128

^{* -} Polling Station where the ballots of Special Electors were intermixed (Rule 93, of the Election (Amendment) Rules, 1986).

ELECTIONS TO THE COUNCIL OF THE PRINCES TOWN CORPORATION, 2013 ELECTORAL DISTRICT OF BEN LOMOND/HARDBARGAIN/WILLIAMSVILLE

POLLING DIVISION	POLLING STATION	VOTES	CAST FOR EACH CAN	DIDATE	REJECTED BALLOTS	VOTES CAST	ELECTORAL LIST
NUMBER	ADDRESS	NORTON, MILLICENT P.N.M.	SINGH, KRISHNA I.L.P.	SOOKHOO, VASHTI U.N.C.	NUMBER AT EACH POLLING STATION	NUMBER AT EACH POLLING STATION	NUMBER OF NAMES ON LIST BY POLLING DIVISION
	TOTALS BROUGHT FORWARD	94	382	884	4	1,364	3,128
3386	BROTHERS PRESBYTERIAN SCHOOL 73 GARTH ROAD, WILLIAMSVILLE.	16	53	164	0	233	737
3387	BROTHERS PRESBYTERIAN SCHOOL 73 GARTH ROAD, WILLIAMSVILLE.	4	9	19	0	32	94
3388	BROTHERS PRESBYTERIAN SCHOOL 73 GARTH ROAD, WILLIAMSVILLE.	0	37	154	0	191	421
3390	WILLIAMSVILLE SECONDARY SCHOOL GUARACARA TABAQUITE ROAD, WILLIAMSVILLE.	44	39	97	0	180	406
3391	WILLIAMSVILLE SECONDARY SCHOOL GUARACARA TABAQUITE ROAD, WILLIAMSVILLE.	68	57	173	1	299	663
3620-01	PRINCES TOWN R.C. SCHOOL BUEN INTENTO ROAD, PRINCES TOWN.	57	74	107	0	238	2,218
	TOTALS CARRIED FORWARD	283	651	1,598	5	2,537	7,667

ELECTIONS TO THE COUNCIL OF THE PRINCES TOWN CORPORATION, 2013 ELECTORAL DISTRICT OF BEN LOMOND/HARDBARGAIN/WILLIAMSVILLE

POLLING DIVISION	POLLING STATION	VOTES	REJECTED BALLOTS	VOTES CAST	ELECTORAL LIST		
NUMBER	ADDRESS	NORTON, MILLICENT P.N.M.	SINGH, KRISHNA I.L.P.	SOOKHOO, VASHTI U.N.C.	NUMBER AT EACH POLLING STATION	NUMBER AT EACH POLLING STATION	NUMBER OF NAMES ON LIST BY POLLING DIVISION
	TOTALS BROUGHT FORWARD	283	651	1,598	5	2,537	7,667
3620-02	PRINCES TOWN R.C. SCHOOL BUEN INTENTO ROAD, PRINCES TOWN.	55	77	138	0	270	
3620-03	PRINCES TOWN R.C. SCHOOL BUEN INTENTO ROAD, PRINCES TOWN.	16	78	163	2	259	
3620-04	PRINCES TOWN R.C. SCHOOL BUEN INTENTO ROAD, PRINCES TOWN.	22	44	101	1	168	
3625-01	IERE VILLAGE GOVERNMENT SCHOOL FRIENDSHIP ROAD, IERE VILLAGE.	13	53	127	0	193	944
3625-02	IERE VILLAGE GOVERNMENT SCHOOL FRIENDSHIP ROAD, IERE VILLAGE.	19	71	135	0	225	
	TOTALS	408	974	2,262	8	3,652	8,611

I hereby certify that the foregoing is a Statement of the Poll showing the number of votes cast for each Candidate, and do on this 22nd day of October, 2013 declare VASHTI SOOKHOO elected.

DAVID GENE
Returning Officer
Electoral District of BEN LOMOND/HARDBARGAIN/WILLIAMSVILLE

ELECTIONS TO THE COUNCIL OF THE PRINCES TOWN CORPORATION, 2013 ELECTORAL DISTRICT OF ST. JULIEN/PRINCES TOWN NORTH

POLLING DIVISION	POLLING STATION	VOTES	CAST FOR EACH CAN	IDIDATE	REJECTED BALLOTS	VOTES CAST	ELECTORAL LIST
NUMBER	ADDRESS	LUTCHMAN, ALVIN I.L.P.	MOORE, PATRICK P.N.M.	RAMDHAN, LATCHMI NARINE U.N.C.	NUMBER AT EACH POLLING STATION	NUMBER AT EACH POLLING STATION	NUMBER OF NAMES ON LIST BY POLLING DIVISION
3400-01	HARDBARGAIN GOVERNMENT SCHOOL BUEN INTENTO ROAD, WILLIAMSVILLE.	44	28	98	0	170	797
3400-02	HARDBARGAIN GOVERNMENT SCHOOL BUEN INTENTO ROAD, WILLIAMSVILLE.	40	9	128	0	177	
3595-01	PRINCES TOWN EAST SECONDARY SCHOOL NAPARIMA MAYARO ROAD, ST. JULIEN VILLAGE.	48	76	111	3	238	1,141
3595-02	PRINCES TOWN EAST SECONDARY SCHOOL NAPARIMA MAYARO ROAD, ST. JULIEN VILLAGE.	57	93	145	0	295	
*3600-01	PRINCES TOWN EAST SECONDARY SCHOOL NAPARIMA MAYARO ROAD, ST. JULIEN VILLAGE.	78	67	91	0	236	869
3600-02	PRINCES TOWN EAST SECONDARY SCHOOL NAPARIMA MAYARO ROAD, ST. JULIEN VILLAGE.	62	27	153	0	242	
	TOTALS CARRIED FORWARD	329	300	726	3	1,358	2,807

^{* -} Polling Station where the ballots of Special Electors were intermixed (Rule 93, of the Election (Amendment) Rules, 1986).

ELECTIONS TO THE COUNCIL OF THE PRINCES TOWN CORPORATION, 2013 ELECTORAL DISTRICT OF ST. JULIEN/PRINCES TOWN NORTH

POLLING DIVISION	POLLING STATION	VOTES	CAST FOR EACH CAN	DIDATE	REJECTED BALLOTS	VOTES CAST	ELECTORAL LIST
NUMBER	ADDRESS	LUTCHMAN, ALVIN I.L.P.	MOORE, PATRICK P.N.M.	RAMDHAN, LATCHMI NARINE U.N.C.	NUMBER AT EACH POLLING STATION	NUMBER AT EACH POLLING STATION	NUMBER OF NAMES ON LIST BY POLLING DIVISION
	TOTALS BROUGHT FORWARD	329	300	726	3	1,358	2,807
3606-01	PRINCES TOWN EAST SECONDARY SCHOOL NAPARIMA MAYARO ROAD, ST. JULIEN VILLAGE.	55	37	114	1	207	1,041
3606-02	PRINCES TOWN EAST SECONDARY SCHOOL NAPARIMA MAYARO ROAD, ST. JULIEN VILLAGE.	62	18	148	0	228	
3610-01	ST. JULIEN PRESBYTERIAN SCHOOL ST. JULIEN ROAD, NEW GRANT.	67	28	99	0	194	771
3610-02	ST. JULIEN PRESBYTERIAN SCHOOL ST. JULIEN ROAD, NEW GRANT.	31	10	122	0	163	
3615	ST. MICHAEL'S A.C. SCHOOL NAPARIMA MAYARO ROAD, CRAIGNISH.	75	45	179	1	300	607
3635	PRINCES TOWN PRESBYTERIAN SCHOOL #1 EDWARD STREET, PRINCES TOWN.	54	60	89	0	203	646
	TOTALS CARRIED FORWARD	673	498	1,477	5	2,653	5,872

ELECTIONS TO THE COUNCIL OF THE PRINCES TOWN CORPORATION, 2013 ELECTORAL DISTRICT OF ST. JULIEN/PRINCES TOWN NORTH

POLLING DIVISION	POLLING STATION	VOTES	REJECTED BALLOTS	VOTES CAST	ELECTORAL LIST		
NUMBER	ADDRESS	LUTCHMAN, ALVIN I.L.P.	MOORE, PATRICK P.N.M.	RAMDHAN, LATCHMI NARINE U.N.C.	NUMBER AT EACH POLLING STATION	NUMBER AT EACH POLLING STATION	NUMBER OF NAMES ON LIST BY POLLING DIVISION
	TOTALS BROUGHT FORWARD	673	498	1,477	5	2,653	5,872
3640	PRINCES TOWN R.C. SCHOOL BUEN INTENTO ROAD, PRINCES TOWN.	70	128	69	1	268	684
3645	PRINCES TOWN COMMUNITY CENTRE KNOLLY STREET, PRINCES TOWN.	68	120	81	1	270	668
	TOTALS CARRIED FORWARD	811	746	1,627	7	3,191	7,224

I hereby certify that the foregoing is a Statement of the Poll showing the number of votes cast for each Candidate, and do on this 22nd day of October, 2013 declare LATCHMI NARINE RAMDHAN elected.

DAVID GENE
Returning Officer
Electoral District of ST. JULIEN/PRINCES TOWN NORTH

ELECTIONS TO THE COUNCIL OF THE PRINCES TOWN CORPORATION, 2013 ELECTORAL DISTRICT OF CORINTH/CEDAR HILL

POLLING DIVISION	POLLING STATION	VOTES	CAST FOR EACH CAN	DIDATE	REJECTED BALLOTS	VOTES CAST	ELECTORAL LIST
NUMBER	ADDRESS	PREMCHAND, STEVE SHAWN U.N.C.	RAMADHAR, BASDAYE I.L.P.	THOMPSON, RICHARD P.N.M.	NUMBER AT EACH POLLING STATION	NUMBER AT EACH POLLING STATION	NUMBER OF NAMES ON LIST BY POLLING DIVISION
3845	JORDAN HILL PRESBYTERIAN SCHOOL MANAHAMBRE ROAD, JORDAN HILL VILLAGE.	138	43	50	1	232	570
3850	JORDAN HILL PRESBYTERIAN SCHOOL MANAHAMBRE ROAD, JORDAN HILL VILLAGE.	235	47	8	2	292	647
3855	ST. JOHN'S A.C. SCHOOL CIPERO ROAD, ST. JOHN'S VILLAGE.	131	46	26	2	205	445
3860-01	ST. CHARLES COMMUNITY CENTRE ST. CHARLES ROAD, ST. CHARLES VILLAGE, PRINCES TOWN.	147	37	81	0	265	1,221
3860-02	ST. CHARLES COMMUNITY CENTRE ST. CHARLES ROAD, ST. CHARLES VILLAGE, PRINCES TOWN.	181	55	28	4	268	
~ *3872	STE. MADELEINE GOVERNMENT SCHOOL MANAHAMBRE ROAD, STE. MADELEINE.	31	18	12	0	61	63
~3885	STE. MADELEINE GOVERNMENT SCHOOL MANAHAMBRE ROAD, STE. MADELEINE.	10	22	11	0	43	141
	TOTALS CARRIED FORWARD	873	268	216	9	1,366	3,087

^{* -} Polling Station where the ballots of Special Electors were intermixed (Rule 93, of the Election (Amendment) Rules, 1986).

ELECTIONS TO THE COUNCIL OF THE PRINCES TOWN CORPORATION, 2013 ELECTORAL DISTRICT OF CORINTH/CEDAR HILL

POLLING DIVISION	POLLING STATION	VOTES	CAST FOR EACH CAN	DIDATE	REJECTED BALLOTS	VOTES CAST	ELECTORAL LIST
NUMBER	ADDRESS	PREMCHAND, STEVE SHAWN U.N.C.	RAMADHAR, BASDAYE I.L.P.	THOMPSON, RICHARD P.N.M.	NUMBER AT EACH POLLING STATION	NUMBER AT EACH POLLING STATION	NUMBER OF NAMES ON LIST BY POLLING DIVISION
	TOTALS BROUGHT FORWARD	1,369	562	608	14	2,553	5,927
~3911	STE. MADELEINE GOVERNMENT SCHOOL MANAHAMBRE ROAD, STE. MADELEINE.	8	3	39	0	50	96
^3920	PETIT MORNE COMMUNITY CENTRE PETIT MORNE SETTLEMENT, STE. MADELEINE.	14	9	8	1	32	82
3925	JORDAN HILL PRESBYTERIAN SCHOOL MANAHAMBRE ROAD, JORDAN HILL VILLAGE.	254	55	29	2	340	699
3930-01	JORDAN HILL PRESBYTERIAN SCHOOL MANAHAMBRE ROAD, JORDAN HILL VILLAGE.	157	58	36	1	252	1,187
3930-02	JORDAN HILL PRESBYTERIAN SCHOOL MANAHAMBRE ROAD, JORDAN HILL VILLAGE.	159	44	26	0	229	
	TOTALS	1,961	731	746	18	3,456	7,991

[~] Merged Polling Stations

I hereby certify that the foregoing is a Statement of the Poll showing the number of votes cast for each Candidate, and do on this 22nd day of October, 2013 declare STEVE SHAWN PREMCHAND elected.

DENYSE SIMERON-TYSON
Returning Officer
Electoral District of CORINTH/CEDAR HILL

[^] Merged Polling Stations

ELECTIONS TO THE COUNCIL OF THE PRINCES TOWN CORPORATION, 2013 ELECTORAL DISTRICT OF INVERNESS/PRINCES TOWN SOUTH

POLLING DIVISION	POLLING STATION	VOTES	S CAST FOR EACH CAN	NDIDATE	REJECTED BALLOTS	VOTES CAST	ELECTORAL LIST
NUMBER	ADDRESS	CRAWFORD, JOY P.N.M.	JOHN, TRICIA ANNE RACHEL I.L.P.	MATHURA, DERYCK DENZYL U.N.C.	NUMBER AT EACH POLLING STATION	NUMBER AT EACH POLLING STATION	NUMBER OF NAMES ON LIST BY POLLING DIVISION
3575	LENGUA ISLAMIA T.I.A. PRIMARY SCHOOL REALIZE ROAD, LENGUA.	20	56	169	1	246	476
3630-01	PRINCES TOWN PRESBYTERIAN SCHOOL #1 EDWARD STREET, PRINCES TOWN.	64	33	45	0	142	833
3630-02	PRINCES TOWN PRESBYTERIAN SCHOOL #1 EDWARD STREET, PRINCES TOWN.	34	41	71	0	146	
3650	PRINCES TOWN A.S.J.A. PRIMARY SCHOOL HIGH STREET, PRINCES TOWN.	100	21	50	0	171	454
*3660	ST. STEPHEN'S ANGLICAN SCHOOL HIGH STREET, PRINCES TOWN.	82	46	118	2	248	495
3661	ST. STEPHEN'S ANGLICAN SCHOOL HIGH STREET, PRINCES TOWN.	77	23	57	0	157	442
	TOTALS CARRIED FORWARD	377	220	510	3	1,110	2,700

^{* -} Polling Station where the ballots of Special Electors were intermixed (Rule 93, of the Election (Amendment) Rules, 1986).

ELECTIONS TO THE COUNCIL OF THE PRINCES TOWN CORPORATION, 2013 ELECTORAL DISTRICT OF INVERNESS/PRINCES TOWN SOUTH

POLLING DIVISION	POLLING STATION	VOTES	S CAST FOR EACH CAN	NDIDATE	REJECTED BALLOTS	VOTES CAST	ELECTORAL LIST
NUMBER	ADDRESS	CRAWFORD, JOY P.N.M.	JOHN, TRICIA ANNE RACHEL I.L.P.	MATHURA, DERYCK DENZYL U.N.C.	NUMBER AT EACH POLLING STATION	NUMBER AT EACH POLLING STATION	NUMBER OF NAMES ON LIST BY POLLING DIVISION
	TOTALS BROUGHT FORWARD	377	220	510	3	1,110	2,700
3662	ST. STEPHEN'S ANGLICAN SCHOOL HIGH STREET, PRINCES TOWN.	100	52	34	0	186	436
3665	ST. STEPHEN'S ANGLICAN SCHOOL HIGH STREET, PRINCES TOWN.	116	36	36	1	189	547
3670	ST. STEPHEN'S ANGLICAN SCHOOL HIGH STREET, PRINCES TOWN.	96	55	87	0	238	598
3675-01	MANAHAMBRE COMMUNITY CENTRE LP NO. 7-1 HOPE ROAD, PRINCES TOWN.	45	79	121	0	245	978
3675-02	MANAHAMBRE COMMUNITY CENTRE LP NO. 7-1 HOPE ROAD, PRINCES TOWN.	39	44	148	0	231	
3676	PRINCES TOWN PRESBYTERIAN SCHOOL #1 EDWARD STREET, PRINCES TOWN.	54	58	169	1	282	529
	TOTALS	827	544	1,105	5	2,481	5,788

ELECTIONS TO THE COUNCIL OF THE PRINCES TOWN CORPORATION, 2013 ELECTORAL DISTRICT OF INVERNESS/PRINCES TOWN SOUTH

POLLING DIVISION	POLLING STATION	VOTES	S CAST FOR EACH CAN	IDIDATE	REJECTED BALLOTS	VOTES CAST	ELECTORAL LIST
NUMBER	ADDRESS	CRAWFORD, JOHN, TRICIA ANNE RACHEL DERYCK DENZYL P.N.M. I.L.P. U.N.C.		NUMBER AT EACH POLLING STATION	NUMBER AT EACH POLLING STATION	NUMBER OF NAMES ON LIST BY POLLING DIVISION	
	TOTALS BROUGHT FORWARD	827	544	1,105	5	2,481	5,788
3680	PRINCES TOWN A.S.J.A. PRIMARY SCHOOL HIGH STREET, PRINCES TOWN.	36	36	71	0	143	349
3681-01	PRINCES TOWN A.S.J.A. PRIMARY SCHOOL HIGH STREET, PRINCES TOWN.	35	44	75	0	154	854
3681-02	PRINCES TOWN A.S.J.A. PRIMARY SCHOOL HIGH STREET, PRINCES TOWN.	58	43	96	1	198	
3685	LENGUA ISLAMIA T.I.A. PRIMARY SCHOOL REALIZE ROAD, LENGUA.	42 78 176			1	297	695
	TOTALS	998	745	1,523	7	3,273	7,686

I hereby certify that the foregoing is a Statement of the Poll showing the number of votes cast for each Candidate, and do on this 22nd day of October, 2013 declare DERYCK DENZYL MATHURA elected.

DENYSE SIMERON-TYSON
Returning Officer
Electoral District of INVERNESS/PRINCES TOWN SOUTH

ELECTIONS TO THE COUNCIL OF THE PRINCES TOWN CORPORATION, 2013 ELECTORAL DISTRICT OF NEW GRANT/ TABLELAND

POLLING DIVISION	POLLING STATION	VOTES	CAST FOR EACH CA	NDIDATE	REJECTED BALLOTS	VOTES CAST	ELECTORAL LIST
NUMBER	ADDRESS	ADOLPHUS, DAVID P.N.M.	BAJNATHSINGH, AVANISH I.L.P.	ROOPNARINE, GOWRIE NARINE U.N.C.	NUMBER AT EACH POLLING STATION	NUMBER AT EACH POLLING STATION	NUMBER OF NAMES ON LIST BY POLLING DIVISION
3395-01	HARDBARGAIN R.C. SCHOOL LP NO. 108 SISTERS ROAD, HARDBARGAIN.	54	26	61	0	141	743
3395-02	HARDBARGAIN R.C. SCHOOL LP NO. 108 SISTERS ROAD, HARDBARGAIN.	25	34	111	1	171	
3396	PIPARO PRESBYTERIAN SCHOOL LP NO. 72 PASCUAL ROAD, PIPARO.	22	65	136	0	223	487
3405	ST. JULIEN EARLY CHILDHOOD CENTRE (OPPOSITE ST. JULIEN PRESBYTERIAN SCH.) ST. JULIEN ROAD, NEW GRANT	21	71	200	2	294	703
3410-01	SISTERS ROAD ANGLICAN SCHOOL LP NO. 54 SISTERS ROAD, BUSY CORNER.	48	77	102	0	227	1,161
3410-02	SISTERS ROAD ANGLICAN SCHOOL LP NO. 54 SISTERS ROAD, BUSY CORNER.	56	59	137	1	253	
	TOTALS CARRIED FORWARD	226	332	747	4	1,309	3,094

ELECTIONS TO THE COUNCIL OF THE PRINCES TOWN CORPORATION, 2013 ELECTORAL DISTRICT OF NEW GRANT/TABLELAND

POLLING DIVISION	POLLING STATION	VOTES	CAST FOR EACH CA	NDIDATE	REJECTED BALLOTS	VOTES CAST	ELECTORAL LIST
NUMBER	ADDRESS	ADOLPHUS, DAVID P.N.M.	BAJNATHSINGH, AVANISH I.L.P.	ROOPNARINE, GOWRIE NARINE U.N.C.	NUMBER AT EACH POLLING STATION	NUMBER AT EACH POLLING STATION	NUMBER OF NAMES ON LIST BY POLLING DIVISION
	TOTALS BROUGHT FORWARD	226	332	747	4	1,309	3,094
3415	SISTERS ROAD ANGLICAN SCHOOL LP NO. 54 SISTERS ROAD, BUSY CORNER.	43	100	129	11	283	601
3420-01	CHANDRIEKA MAHARAJ ROBERT VILLAGE HINDU SCH. ROBERT VILLAGE NORTH TRACE, ROBERT VILLAGE, TABLELAND.	82	47	115	0	244	1,031
3420-02	CHANDRIEKA MAHARAJ ROBERT VILLAGE HINDU SCH. ROBERT VILLAGE NORTH TRACE, ROBERT VILLAGE, TABLELAND.	38	37	142	0	217	
3520	TABLELAND SECONDARY SCHOOL NAPARIMA MAYARO ROAD, GEORGE VILLAGE, TABLELAND.	60	47	198	2	307	728
3525-01	NEW GRANT A.C. SCHOOL NAPARIMA MAYARO ROAD, NEW GRANT.	117	39	99	1	256	1,247
3525-02	NEW GRANT A.C. SCHOOL NAPARIMA MAYARO ROAD, NEW GRANT.	106	69	117	0	292	
	TOTALS CARRIED FORWARD	672	671	1,547	18	2,908	6,701

ELECTIONS TO THE COUNCIL OF THE PRINCES TOWN CORPORATION, 2013 ELECTORAL DISTRICT OF NEW GRANT/TABLELAND

POLLING DIVISION	POLLING STATION	VOTES	CAST FOR EACH CA	REJECTED BALLOTS	VOTES CAST	ELECTORAL LIST	
NUMBER	ADDRESS	ADOLPHUS, DAVID P.N.M.	BAJNATHSINGH, AVANISH I.L.P.	ROOPNARINE, GOWRIE NARINE U.N.C.	NUMBER AT EACH POLLING STATION	NUMBER AT EACH POLLING STATION	NUMBER OF NAMES ON LIST BY POLLING DIVISION
	TOTALS BROUGHT FORWARD	672	671	1,547	18	2,908	6,701
*3526	NORTH TRACE GOVERNMENT SCHOOL NORTH TRACE, NEW GRANT.	66	25	50	5	146	270
3605-01	ST. JULIEN PRESBYTERIAN SCHOOL ST. JULIEN ROAD, NEW GRANT.	49	42	137	1	229	1,022
3605-02	ST. JULIEN PRESBYTERIAN SCHOOL ST. JULIEN ROAD, NEW GRANT.	39	38	130	0	207	
	TOTALS	826	776	1,864	24	3,490	7,993

^{* -} Polling Station where the ballots of Special Electors were intermixed (Rule 93, of the Election (Amendment) Rules, 1986).

I hereby certify that the foregoing is a Statement of the Poll showing the number of votes cast for each Candidate, and do on this 22nd day of October, 2013 declare GOWRIE NARINE ROOPNARINE elected.

ROY AJODHA DOOKIE

Returning Officer
Electoral District of NEW GRANT/TABLELAND

ELECTIONS TO THE COUNCIL OF THE PRINCES TOWN CORPORATION, 2013 ELECTORAL DISTRICT OF HINDUSTAN/ST. MARY'S

POLLING DIVISION	POLLING STATION	V	OTES CAST FOR	R EACH CANDIDAT	ΓE	REJECTED BALLOTS	VOTES CAST	ELECTORAL LIST
NUMBER	ADDRESS	FLAVINNEY, WILTON I.L.P.	MENDEZ, NATALIA P.N.M.	MOORE LUCES, WILMA SEERS TEAM	POORANLAL, USHA U.N.C.	NUMBER AT EACH POLLING STATION	NUMBER AT EACH POLLING STATION	NUMBER OF NAMES ON LIST BY POLLING DIVISION
3425	CHANDRIEKA MAHARAJ ROBERT VILLAGE HINDU SCH. ROBERT VILLAGE NORTH TRACE, ROBERT VILLAGE, TABLELAND.	49	18	0	148	1	216	396
3430-01	ST. MARY'S GOVERNMENT SCHOOL MORUGA ROAD, ST. MARY'S VILLAGE.	36	117	0	33	1	187	955
3430-02	ST. MARY'S GOVERNMENT SCHOOL MORUGA ROAD, ST. MARY'S VILLAGE.	38	115	1	71	3	228	
3500-01	COWEN HAMILTON SECONDARY SCHOOL MORUGA ROAD, FIFTH COMPANY VILLAGE.	33	181	0	82	0	296	1,084
3500-02	COWEN HAMILTON SECONDARY SCHOOL MORUGA ROAD, FIFTH COMPANY VILLAGE.	59	99	2	92	2	254	
3505	WILLIAM WEBB MEMORIAL PRIMARY BAPTIST SCH. HINDUSTAN ESTATE ROAD, HINDUSTAN.	44	96	2	267	0	409	700
	TOTALS CARRIED FORWARD	259	626	5	693	7	1,590	3,135

ELECTIONS TO THE COUNCIL OF THE PRINCES TOWN CORPORATION, 2013 ELECTORAL DISTRICT OF HINDUSTAN/ST. MARY'S

POLLING DIVISION	POLLING STATION	V	OTES CAST FOR	R EACH CANDIDAT	ΓE	REJECTED BALLOTS	VOTES CAST	ELECTORAL LIST
NUMBER	ADDRESS	FLAVINNEY, WILTON I.L.P.	MENDEZ, NATALIA P.N.M.	MOORE LUCES, WILMA SEERS TEAM	POORANLAL, USHA U.N.C.	NUMBER AT EACH POLLING STATION	NUMBER AT EACH POLLING STATION	NUMBER OF NAMES ON LIST BY POLLING DIVISION
	TOTALS BROUGHT FORWARD	259	626	5	693	7	1,590	3,135
3510	NIPAL PRESBYTERIAN SCHOOL POORAN ROAD, GEORGE VILLAGE, TABLELAND.	45	16	1	253	4	319	630
3515-01	TABLELAND SECONDARY SCHOOL NAPARIMA MAYARO ROAD, GEORGE VILLAGE, TABLELAND.	50	54	0	136	1	241	1,096
3515-02	TABLELAND SECONDARY SCHOOL NAPARIMA MAYARO ROAD, GEORGE VILLAGE, TABLELAND.	42	33	0	216	0	291	
3530-01	NORTH TRACE GOVERNMENT SCHOOL NORTH TRACE, NEW GRANT.	30	219	0	43	2	294	1,757
3530-02	NORTH TRACE GOVERNMENT SCHOOL NORTH TRACE, NEW GRANT.	23	199	1	52	3	278	
3530-03	NORTH TRACE GOVERNMENT SCHOOL NORTH TRACE, NEW GRANT.	41	143	0	110	1	295	
	TOTALS CARRIED FORWARD	490	1,290	7	1,503	18	3,308	6,618

ELECTIONS TO THE COUNCIL OF THE PRINCES TOWN CORPORATION, 2013 ELECTORAL DISTRICT OF HINDUSTAN/ST. MARY'S

POLLING DIVISION	POLLING STATION	V	OTES CAST FOR	R EACH CANDIDAT	ГЕ	REJECTED BALLOTS	VOTES CAST	ELECTORAL LIST
NUMBER	ADDRESS	FLAVINNEY, WILTON I.L.P.	MENDEZ, NATALIA P.N.M.	MOORE LUCES, WILMA SEERS TEAM	POORANLAL, USHA U.N.C.	NUMBER AT EACH POLLING STATION	NUMBER AT EACH POLLING STATION	NUMBER OF NAMES ON LIST BY POLLING DIVISION
*3535-01	TOTALS BROUGHT FORWARD HINDUSTAN COMMUNITY CENTRE HINDUSTAN ROAD,	490 39	1,290 244	7	1,503 47	18 2	3,308 333	6,618 1,598
3535-02	HINDUSTAN. HINDUSTAN COMMUNITY CENTRE HINDUSTAN ROAD, HINDUSTAN.	41	188	3	55	0	287	
3535-03	HINDUSTAN COMMUNITY CENTRE HINDUSTAN ROAD, HINDUSTAN.	32	170	4	74	3	283	
	TOTALS CARRIED FORWARD	602	1,892	15	1,679	23	4,211	8,216

^{* -} Polling Station where the ballots of Special Electors were intermixed (Rule 93, of the Election (Amendment) Rules, 1986).

I hereby certify that the foregoing is a Statement of the Poll showing the number of votes cast for each Candidate, and do on this 22nd day of October, 2013 declare NATALIA MENDEZ elected.

ROY AJODHA DOOKIE

Returning Officer
Electoral District of HINDUSTAN/ST. MARY'S

ELECTIONS TO THE COUNCIL OF THE PRINCES TOWN CORPORATION, 2013 ELECTORAL DISTRICT OF LENGUA/INDIAN WALK

POLLING DIVISION	POLLING STATION	vo	TES CAST FOR E	ACH CANDIDATE		REJECTED BALLOTS	VOTES CAST	ELECTORAL LIST
NUMBER	ADDRESS	COOPER-KERNAHAN, RHONDA SEERS TEAM	KHAN, SULTAN I.L.P.	MOHAMMED, SHAZRUDEEN U.N.C.	SALAMAT, HANIFF P.N.M.	NUMBER AT EACH POLLING STATION	NUMBER AT EACH POLLING STATION	NUMBER OF NAMES ON LIST BY POLLING DIVISION
3540-01	INDIAN WALK COMMUNITY CENTRE MORUGA ROAD, INDIAN WALK.	2	40	20	248	3	313	1,185
3540-02	INDIAN WALK COMMUNITY CENTRE MORUGA ROAD, INDIAN WALK.	5	34	45	211	2	297	-
3545-01	FIFTH COMPANY BAPTIST SCHOOL MORUGA ROAD, FIFTH COMPANY VILLAGE.	1	27	20	286	0	334	1,420
3545-02	FIFTH COMPANY BAPTIST SCHOOL MORUGA ROAD, FIFTH COMPANY VILLAGE.	0	30	29	239	5	303	
3580-01	ST. CROIX ROAD COMMUNITY CENTRE ST. CROIX ROAD, PRINCES TOWN.	O	41	95	34	0	170	824
3580-02	ST. CROIX ROAD COMMUNITY CENTRE ST. CROIX ROAD, PRINCES TOWN.	0	47	146	31	2	226	
	TOTALS CARRIED FORWARD	8	219	355	1,049	12	1,643	3,429

ELECTIONS TO THE COUNCIL OF THE PRINCES TOWN CORPORATION, 2013 ELECTORAL DISTRICT OF LENGUA/INDIAN WALK

POLLING DIVISION	POLLING STATION	vo	TES CAST FOR E	ACH CANDIDATE		REJECTED BALLOTS	VOTES CAST	ELECTORAL LIST
NUMBER	ADDRESS	COOPER-KERNAHAN, RHONDA SEERS TEAM	KHAN, SULTAN I.L.P.	MOHAMMED, SHAZRUDEEN U.N.C.	SALAMAT, HANIFF P.N.M.	NUMBER AT EACH POLLING STATION	NUMBER AT EACH POLLING STATION	NUMBER OF NAMES ON LIST BY POLLING DIVISION
	TOTALS BROUGHT FORWARD	8	219	355	1,049	12	1,643	3,429
*3581-01	ST. CROIX ROAD COMMUNITY CENTRE ST. CROIX ROAD, PRINCES TOWN.	2	52	120	92	0	266	765
3581-02	ST. CROIX ROAD COMMUNITY CENTRE ST. CROIX ROAD, PRINCES TOWN.	0	31	119	33	3	186	
3585	FIFTH COMPANY BAPTIST SCHOOL MORUGA ROAD, FIFTH COMPANY VILLAGE.	1	38	91	146	4	280	637
3590-01	INDIAN WALK DEATH B.F.S. HALL MORUGA ROAD, INDIAN WALK VILLAGE.	0	47	38	179	1	265	1,248
3590-02	INDIAN WALK DEATH B.F.S. HALL MORUGA ROAD, INDIAN WALK VILLAGE.	0	47	43	197	1	288	
3655-01	ST MICHAEL'S A.C. SCHOOL NAPARIMA MAYARO ROAD, CRAIGNISH VILLAGE, PRINCES TOWN.	0	64	131	60	0	255	1,631
	TOTALS CARRIED FORWARD	11	498	897	1,756	21	3,183	7,710

^{* -} Polling Station where the ballots of Special Electors were intermixed (Rule 93, of the Election (Amendment) Rules, 1986).

ELECTIONS TO THE COUNCIL OF THE PRINCES TOWN CORPORATION, 2013 ELECTORAL DISTRICT OF LENGUA/INDIAN WALK

POLLING DIVISION	POLLING STATION	vo	TES CAST FOR E		REJECTED BALLOTS	VOTES CAST	ELECTORAL LIST	
NUMBER	ADDRESS	COOPER-KERNAHAN, RHONDA SEERS TEAM	KHAN, SULTAN I.L.P.	MOHAMMED, SHAZRUDEEN U.N.C.	SALAMAT, HANIFF P.N.M.	NUMBER AT EACH POLLING STATION	NUMBER AT EACH POLLING STATION	NUMBER OF NAMES ON LIST BY POLLING DIVISION
	TOTALS BROUGHT FORWARD	11	498	897	1,756	21	3,183	7,710
3655-02	ST MICHAEL'S A.C. SCHOOL NAPARIMA MAYARO ROAD, CRAIGNISH VILLAGE, PRINCES TOWN.	1	64	156	60	0	281	
3655-03	ST MICHAEL'S A.C. SCHOOL NAPARIMA MAYARO ROAD, CRAIGNISH VILLAGE, PRINCES TOWN.	1	59	169	56	2	287	
	TOTALS CARRIED FORWARD	13	621	1,222	1,872	23	3,751	7,710

I hereby certify that the foregoing is a Statement of the Poll showing the number of votes cast for each Candidate, and do on this 22nd day of October, 2013 declare HANIFF SALAMAT elected.

AZIM BASSARATH
Returning Officer
Electoral District of LENGUA/INDIAN WALK

POLLING DIVISION	POLLING STATION	VOTES	CAST FOR EACH CAN	NDIDATE	REJECTED BALLOTS	VOTES CAST	ELECTORAL LIST
NUMBER	ADDRESS	HOSEIN, NADIR P.N.M.	MOHAMMED, ASHMEED I.L.P.	MOHAMMED, RAFI U.N.C.	NUMBER AT EACH POLLING STATION	NUMBER AT EACH POLLING STATION	NUMBER OF NAMES ON LIST BY POLLING DIVISION
3490-01	ST. MARY'S GOVERNMENT SCHOOL MORUGA ROAD, ST. MARY'S VILLAGE.	57	37	43	0	137	738
3490-02	ST. MARY'S GOVERNMENT SCHOOL MORUGA ROAD, ST. MARY'S VILLAGE.	72	52	44	1	169	
3495-01	COWEN HAMILTON SECONDARY SCHOOL MORUGA ROAD, FIFTH COMPANY VILLAGE.	91	28	60	1	180	1,017
3495-02	COWEN HAMILTON SECONDARY SCHOOL MORUGA ROAD, FIFTH COMPANY VILLAGE.	74	36	122	0	232	
3550-01	COWEN HAMILTON SECONDARY SCHOOL MORUGA ROAD, FIFTH COMPANY VILLAGE.	136	47	47	0	230	1,087
3550-02	COWEN HAMILTON SECONDARY SCHOOL MORUGA ROAD, FIFTH COMPANY VILLAGE.	183	57	37	1	278	
3555-01	CUNJAL GOVERNMENT PRIMARY SCHOOL CUNJAL ROAD, BARRACKPORE.	43	40	159	0	242	980
	TOTALS CARRIED FORWARD	656	297	512	3	1,468	3,822

ELECTIONS TO THE COUNCIL OF THE PRINCES TOWN CORPORATION, 2013 ELECTORAL DISTRICT OF FIFTH COMPANY

POLLING DIVISION	POLLING STATION	VOTES	CAST FOR EACH CAN	NDIDATE	REJECTED BALLOTS	VOTES CAST	ELECTORAL LIST
NUMBER	ADDRESS	HOSEIN, NADIR P.N.M.	MOHAMMED, ASHMEED I.L.P.	MOHAMMED, RAFI U.N.C.	NUMBER AT EACH POLLING STATION	NUMBER AT EACH POLLING STATION	NUMBER OF NAMES ON LIST BY POLLING DIVISION
	TOTALS BROUGHT FORWARD	656	297	512	3	1,468	3,822
3555-02	CUNJAL GOVERNMENT PRIMARY SCHOOL CUNJAL ROAD, BARRACKPORE.	72	32	131	0	235	
3560	ROCHARD DOUGLAS PRESBYTERIAN SCHOOL ROCHARD DOUGLAS ROAD, BARRACKPORE.	2	55	171	1	229	434
3561	ROCHARD DOUGLAS PRESBYTERIAN SCHOOL ROCHARD DOUGLAS ROAD, BARRACKPORE.	6	107	183	2	298	545
3562	ROCHARD DOUGLAS PRESBYTERIAN SCHOOL ROCHARD DOUGLAS ROAD, BARRACKPORE.	2	32	225	0	259	470
3565	BARRACKPORE ASJA GIRLS COLLEGE G.P. ROAD, BARRACKPORE.	5	74	212	0	291	511
3566	BARRACKPORE ASJA GIRLS COLLEGE G.P. ROAD, BARRACKPORE.	0	58	131	0	189	324
3567	BARRACKPORE ASJA GIRLS COLLEGE G.P. ROAD, BARRACKPORE.	2	36	138	1	177	346
	TOTALS CARRIED FORWARD	745	691	1,703	7	3,146	6,452

ELECTIONS TO THE COUNCIL OF THE PRINCES TOWN CORPORATION, 2013 ELECTORAL DISTRICT OF FIFTH COMPANY

POLLING DIVISION	POLLING STATION	VOTES	CAST FOR EACH CAN	REJECTED BALLOTS	VOTES CAST	ELECTORAL LIST	
NUMBER	ADDRESS	HOSEIN, NADIR P.N.M.	MOHAMMED, ASHMEED I.L.P.	MOHAMMED, RAFI U.N.C.	NUMBER AT EACH POLLING STATION	NUMBER AT EACH POLLING STATION	NUMBER OF NAMES ON LIST BY POLLING DIVISION
3570	TOTALS BROUGHT FORWARD BARRACKPORE (A.P.S.) VEDIC SCHOOL KANSAMMY TRACE, BARRACKPORE.	745 21	691 40	1,703 236	7 0	3,146 297	6,452 552
*3571	BARRACKPORE (A.P.S.) VEDIC SCHOOL KANSAMMY TRACE, BARRACKPORE.	24	50	176	0	250	344
3572	BARRACKPORE (A.P.S.) VEDIC SCHOOL KANSAMMY TRACE, BARRACKPORE.	11	84	95	0	190	445
	TOTALS	801	865	2,210	7	3,883	7,793

^{* -} Polling Station where the ballots of Special Electors were intermixed (Rule 93, of the Election (Amendment) Rules, 1986).

I hereby certify that the foregoing is a Statement of the Poll showing the number of votes cast for each Candidate, and do on this 22nd day of October, 2013 declare RAFI MOHAMMED elected.

AZIM BASSARATH
Returning Officer
Electoral District of FIFTH COMPANY

POLLING DIVISION	POLLING STATION	VOTES	CAST FOR EACH CAN	NDIDATE	REJECTED BALLOTS	VOTES CAST	ELECTORAL LIST
NUMBER	ADDRESS	BAPTISTE, ANTHONY I.L.P.	GONZALES, PHILLIP U.N.C.	WILLIAMS, KENWIN P.N.M.	NUMBER AT EACH POLLING STATION	NUMBER AT EACH POLLING STATION	NUMBER OF NAMES ON LIST BY POLLING DIVISION
3435	ROCK RIVER R.C. SCHOOL MORUGA ROAD, ROCK RIVER VILLAGE.	47	65	185	1	298	642
3440-01	ST. AUGUSTINE R.C. SCHOOL MORUGA ROAD, BASSETERRE.	27	46	142	0	215	846
3440-02	ST. AUGUSTINE R.C. SCHOOL MORUGA ROAD, BASSETERRE.	43	27	168	2	240	
3445	ST. AUGUSTINE R.C. SCHOOL MORUGA ROAD, BASSETERRE.	32	54	115	0	201	408
3450-01	HOLY TRINITY A.C. SCHOOL MORUGA ROAD, GRAN CHEMIN.	10	76	149	1	236	982
3450-02	HOLY TRINITY A.C. SCHOOL MORUGA ROAD, GRAN CHEMIN.	29	103	86	0	218	
	TOTALS CARRIED FORWARD	188	371	845	4	1,408	2,878

ELECTIONS TO THE COUNCIL OF THE PRINCES TOWN CORPORATION, 2013 ELECTORAL DISTRICT OF MORUGA

POLLING DIVISION	POLLING STATION	VOTES	CAST FOR EACH CAN	NDIDATE	REJECTED BALLOTS	VOTES CAST	ELECTORAL LIST
NUMBER	ADDRESS	BAPTISTE, ANTHONY I.L.P.	GONZALES, PHILLIP U.N.C.	WILLIAMS, KENWIN P.N.M.	NUMBER AT EACH POLLING STATION	NUMBER AT EACH POLLING STATION	NUMBER OF NAMES ON LIST BY POLLING DIVISION
	TOTALS BROUGHT FORWARD	188	371	845	4	1,408	2,878
3455	LA LUNE R.C. SCHOOL LA LUNE ROAD, LA LUNE VILLAGE.	10	28	246	1	285	533
3460	LA LUNE R.C. SCHOOL LA LUNE ROAD, LA LUNE VILLAGE.	26	55	276	6	363	667
3465	MORUGA SECONDARY SCHOOL TOM PIERRE TRACE, BASSETERRE.	23	46	152	1	222	426
3470	MORUGA SECONDARY SCHOOL TOM PIERRE TRACE, BASSETERRE.	39	70	192	0	301	553
3475	PENAL ROCK ROAD R.C. SCHOOL 8 MM PENAL ROCK ROAD, PENAL.	22	88	48	1	159	341
3480	BARRACKPORE A.S.J.A. GIRLS COLLEGE G.P. ROAD, BARRACKPORE.	61	290	0	0	351	637
	TOTALS CARRIED FORWARD	369	948	1,759	13	3,089	6,035

ELECTIONS TO THE COUNCIL OF THE PRINCES TOWN CORPORATION, 2013 ELECTORAL DISTRICT OF MORUGA

POLLING DIVISION	POLLING STATION	VOTES	CAST FOR EACH CAN	NDIDATE	REJECTED BALLOTS	VOTES CAST	ELECTORAL LIST
NUMBER	ADDRESS	BAPTISTE, ANTHONY I.L.P.	GONZALES, PHILLIP U.N.C.	WILLIAMS, KENWIN P.N.M.	NUMBER AT EACH POLLING STATION	NUMBER AT EACH POLLING STATION	NUMBER OF NAMES ON LIST BY POLLING DIVISION
	TOTALS BROUGHT FORWARD	369	948	1,759	13	3,089	6,035
3481	BARRACKPORE A.S.J.A. GIRLS COLLEGE G.P. ROAD, BARRACKPORE.	31	221	6	1	259	467
3482	BARRACKPORE A.S.J.A. GIRLS COLLEGE G.P. ROAD, BARRACKPORE.	20	352	9	2	383	597
*3485-01	ROCHARD DOUGLAS PRESBYTERIAN SCHOOL ROCHARD DOUGLAS ROAD, BARRACKPORE.	30	145	47	1	223	810
3485-02	ROCHARD DOUGLAS PRESBYTERIAN SCHOOL ROCHARD DOUGLAS ROAD, BARRACKPORE.	50	177	12	0	239	
	TOTALS CARRIED FORWARD	500	1,843	1,833	17	4,193	7,909

^{* -} Polling Station where the ballots of Special Electors were intermixed (Rule 93, of the Election (Amendment) Rules, 1986).

I hereby certify that the foregoing is a Statement of the Poll showing the number of votes cast for each Candidate, and do on this 22nd day of October, 2013 declare PHILLIP GONZALES elected.

AZIM BASSARATH
Returning Officer
Electoral District of MORUGA

ELECTIONS TO THE COUNCIL OF THE SIPARIA CORPORATION, 2013 ELECTORAL DISTRICT OF AVOCAT/SAN FRANCIQUE NORTH

POLLING DIVISION	POLLING STATION	VOTES	CAST FOR EACH CAN	IDIDATE	REJECTED BALLOTS	VOTES CAST	ELECTORAL LIST
NUMBER	ADDRESS	BULLOCK, RAJWANTEE U.N.C.	SOOKRAM, SEUKARAN I.L.P.	TOYKAM, TRICIA KALOUTIE P.N.M.	NUMBER AT EACH POLLING STATION	NUMBER AT EACH POLLING STATION	NUMBER OF NAMES ON LIST BY POLLING DIVISION
4200	AVOCAT (A.P.S.) VEDIC SCHOOL SIPARIA OLD ROAD, AVOCAT.	183	74	59	2	318	643
4201	AVOCAT (A.P.S.) VEDIC SCHOOL SIPARIA OLD ROAD, AVOCAT.	178	50	6	1	235	443
4205	SAN FRANCIQUE PRESBYTERIAN SCHOOL PLUCK ROAD, TIMITAL, SAN FRANCIQUE.	210	68	2	0	280	587
4210	SAN FRANCIQUE PRESBYTERIAN SCHOOL PLUCK ROAD, TIMITAL, SAN FRANCIQUE.	245	61	11	2	319	669
4211	SAN FRANCIQUE PRESBYTERIAN SCHOOL PLUCK ROAD, TIMITAL, SAN FRANCIQUE.	243	55	3	2	303	628
*4385	SIPARIA ROAD PRESBYTERIAN SCHOOL SIPARIA OLD ROAD, THICK VILLAGE.	96	33	29	1	159	289
	TOTALS CARRIED FORWARD	1,155	341	110	8	1,614	3,259

^{* -} Polling Station where the ballots of Special Electors were intermixed (Rule 93, of the Election (Amendment) Rules, 1986).

ELECTIONS TO THE COUNCIL OF THE SIPARIA CORPORATION, 2013 ELECTORAL DISTRICT OF AVOCAT/SAN FRANCIQUE NORTH

POLLING DIVISION	POLLING STATION	VOTES	CAST FOR EACH CAN	IDIDATE	REJECTED BALLOTS	VOTES CAST	ELECTORAL LIST
NUMBER	ADDRESS	BULLOCK, RAJWANTEE U.N.C.	SOOKRAM, SEUKARAN I.L.P.	TOYKAM, TRICIA KALOUTIE P.N.M.	NUMBER AT EACH POLLING STATION	NUMBER AT EACH POLLING STATION	NUMBER OF NAMES ON LIST BY POLLING DIVISION
	TOTALS BROUGHT FORWARD	1,155	341	110	8	1,614	3,259
4387	SIPARIA ROAD PRESBYTERIAN SCHOOL SIPARIA OLD ROAD, THICK VILLAGE.	103	38	54	1	196	377
4388	SIPARIA ROAD PRESBYTERIAN SCHOOL SIPARIA OLD ROAD, THICK VILLAGE.	151	75	37	0	263	514
4390	AVOCAT (A.P.S.) VEDIC SCHOOL SIPARIA OLD ROAD, AVOCAT.	174	55	1	0	230	437
4391	AVOCAT (A.P.S.) VEDIC SCHOOL SIPARIA OLD ROAD, AVOCAT.	229	35	5	1	270	438
4395-01	SOUTH OROPOUCHE R.C. SCHOOL ST. MARY'S VILLAGE, SOUTH OROPOUCHE.	110	74	128	0	312	1,373
4395-02	SOUTH OROPOUCHE R.C. SCHOOL ST. MARY'S VILLAGE, SOUTH OROPOUCHE.	139	51	94	7	291	
	TOTALS	2,061	669	429	17	3,176	6,398

ELECTIONS TO THE COUNCIL OF THE SIPARIA CORPORATION, 2013 ELECTORAL DISTRICT OF AVOCAT/SAN FRANCIQUE NORTH

POLLING DIVISION	POLLING STATION	VOTES	CAST FOR EACH CAN	REJECTED BALLOTS	VOTES CAST	ELECTORAL LIST	
NUMBER	ADDRESS	BULLOCK, RAJWANTEE U.N.C.	SOOKRAM, SEUKARAN I.L.P.	TOYKAM, TRICIA KALOUTIE P.N.M.	NUMBER AT EACH POLLING STATION	NUMBER AT EACH POLLING STATION	NUMBER OF NAMES ON LIST BY POLLING DIVISION
	TOTALS BROUGHT FORWARD	2,061	669	429	17	3,176	6,398
4400-01	SOUTH OROPOUCHE GOV'T SCHOOL ST. MARY'S VILLAGE, SOUTH OROPOUCHE.	108	55	83	2	248	1,753
4400-02	SOUTH OROPOUCHE GOV'T SCHOOL ST. MARY'S VILLAGE, SOUTH OROPOUCHE.	79	41	72	0	192	
4400-03	SOUTH OROPOUCHE GOV'T SCHOOL ST. MARY'S VILLAGE, SOUTH OROPOUCHE.	149	63	62	0	274	
	TOTALS	2,397	828	646	19	3,890	8,151

I hereby certify that the foregoing is a Statement of the Poll showing the number of votes cast for each Candidate, and do on this 22nd day of October, 2013 declare RAJWANTEE BULLOCK elected.

LAWRENCE OLIVER
Returning Officer
Electoral District of AVOCAT/SAN FRANCIQUE NORTH

ELECTIONS TO THE COUNCIL OF THE SIPARIA CORPORATION, 2013 ELECTORAL DISTRICT OF SIPARIA EAST/SAN FRANCIQUE SOUTH

POLLING DIVISION	POLLING STATION	VO	TES CAST FOR EACH CANDIDA	REJECTED BALLOTS	VOTES CAST	ELECTORAL LIST	
NUMBER	ADDRESS	DOODNATH, LEO CHRISTIANI U.N.C.	ROGERS, CHRISTINE-ANNE FLORETTA I.L.P.	WHARWOOD, UTILDA EMMA P.N.M.	NUMBER AT EACH POLLING STATION	NUMBER AT EACH POLLING STATION	NUMBER OF NAMES ON LIST BY POLLING DIVISION
4340-01	SAN FRANCIQUE HINDU SCHOOL SAN FRANCIQUE ROAD, SAN FRANCIQUE.	162	75	7	2	246	834
4340-02	SAN FRANCIQUE HINDU SCHOOL SAN FRANCIQUE ROAD, SAN FRANCIQUE.	186	43	5	1	235	
4346-01	SAN FRANCIQUE HINDU SCHOOL SAN FRANCIQUE ROAD, SAN FRANCIQUE.	191	31	6	2	230	767
4346-02	SAN FRANCIQUE HINDU SCHOOL SAN FRANCIQUE ROAD, SAN FRANCIQUE.	186	14	3	2	205	
4351	ST. CHRISTOPHER'S A.C. SCHOOL HIGH STREET, SIPARIA.	161	38	115	1	315	691
4360-01	ST. CHRISTOPHER'S A.C. SCHOOL HIGH STREET, SIPARIA.	72	30	186	1	289	1,424
	TOTALS CARRIED FORWARD	958	231	322	9	1,520	3,716

ELECTIONS TO THE COUNCIL OF THE SIPARIA CORPORATION, 2013 ELECTORAL DISTRICT OF SIPARIA EAST/SAN FRANCIQUE SOUTH

POLLING DIVISION	POLLING STATION	VO'	TES CAST FOR EACH CANDIDA	REJECTED BALLOTS	VOTES CAST	ELECTORAL LIST	
NUMBER	ADDRESS	DOODNATH, LEO CHRISTIANI U.N.C.	ROGERS, CHRISTINE-ANNE FLORETTA I.L.P.	WHARWOOD, UTILDA EMMA P.N.M.	NUMBER AT EACH POLLING STATION	NUMBER AT EACH POLLING STATION	NUMBER OF NAMES ON LIST BY POLLING DIVISION
	TOTALS BROUGHT FORWARD	958	231	322	9	1,520	3,716
4360-02	ST. CHRISTOPHER'S A.C. SCHOOL HIGH STREET, SIPARIA.	131	34	146	0	311	
*4365	ST. CHRISTOPHER'S A.C. SCHOOL HIGH STREET, SIPARIA.	194	59	179	0	432	686
4370-01	IERE HIGH SCHOOL BAYANIE TRACE, SIPARIA.	50	25	192	0	267	1,051
4370-02	IERE HIGH SCHOOL BAYANIE TRACE, SIPARIA.	78	20	148	1	247	
4375-01	SIPARIA UNION PRESBYTERIAN SCHOOL LALLA STREET, SIPARIA.	33	35	143	0	211	874
4375-02	SIPARIA UNION PRESBYTERIAN SCHOOL LALLA STREET, SIPARIA.	58	27	131	1	217	
	TOTALS CARRIED FORWARD	1,502	431	1,261	11	3,205	6,327

^{* -} Polling Station where the ballots of Special Electors were intermixed (Rule 93, of the Election (Amendment) Rules, 1986).

ELECTIONS TO THE COUNCIL OF THE SIPARIA CORPORATION, 2013 ELECTORAL DISTRICT OF SIPARIA EAST/SAN FRANCIQUE SOUTH

POLLING DIVISION	POLLING STATION	VO ⁻	TES CAST FOR EACH CANDIDA	REJECTED BALLOTS	VOTES CAST	ELECTORAL LIST	
NUMBER	ADDRESS	DOODNATH, LEO CHRISTIANI U.N.C.	ROGERS, CHRISTINE-ANNE FLORETTA I.L.P.	WHARWOOD, UTILDA EMMA P.N.M.	NUMBER AT EACH POLLING STATION	NUMBER AT EACH POLLING STATION	NUMBER OF NAMES ON LIST BY POLLING DIVISION
	TOTALS BROUGHT FORWARD	1,502	431	1,261	11	3,205	6,327
4380	SAN FRANCIQUE PRESBYTERIAN SCHOOL PLUCK ROAD, TIMITAL SAN FRANCIQUE.	216	68	25	1	310	596
4386	SIPARIA ROAD KABIR PANTH ASSOCIATION SCH. SIPARIA ROAD, THICK VILLAGE.	100	36	60	0	196	343
4445	ST. BRIGID'S GIRLS' R.C. SCHOOL LA PASTORA STREET, SIPARIA.	98	29	157	2	286	496
4446	ST. BRIGID'S GIRLS' R.C. SCHOOL LA PASTORA STREET, SIPARIA.	33	13	117	2	165	346
4460	SIPARIA BOYS' R.C. SCHOOL MARY STREET, SIPARIA.	34	15	77	0	126	277
	TOTALS	1,983	592	1,697	16	4,288	8,385

I hereby certify that the foregoing is a Statement of the Poll showing the number of votes cast for each Candidate, and do on this 22nd day of October, 2013 declare LEO CHRISTIANI DOODNATH elected.

LAWRENCE OLIVER
Returning Officer
Electoral District of SIPARIA EAST/SAN FRANCIQUE SOUTH

POLLING DIVISION	POLLING STATION	VOTES	VOTES CAST FOR EACH CANDIDATE			VOTES CAST	ELECTORAL LIST
NUMBER	ADDRESS	ALEXANDER, MAURICE P.N.M.	BROWN, ALSTON BRIAN I.L.P.	MAYRHOO, DOODNATH U.N.C.	NUMBER AT EACH POLLING STATION	NUMBER AT EACH POLLING STATION	NUMBER OF NAMES ON LIST BY POLLING DIVISION
4440-01	SIPARIA ROAD KABIR PANTH ASSOCIATION SCH. SIPARIA ROAD, THICK VILLAGE.	161	51	151	0	363	1,308
4440-02	SIPARIA ROAD KABIR PANTH ASSOCIATION SCH. SIPARIA ROAD, THICK VILLAGE.	97	72	213	0	382	
4447	SIPARIA WEST SECONDARY SCHOOL LA BREA TRACE, SIPARIA.	240	33	64	1	338	690
4475	ERIN ROAD PRESBYTERIAN SCHOOL SIPARIA ERIN ROAD, QUARRY VILLAGE.	84	37	173	1	295	597
4480	SIPARIA WEST SECONDARY SCHOOL LA BREA TRACE, SIPARIA.	62	62	174	2	300	644
4481	SIPARIA WEST SECONDARY SCHOOL LA BREA TRACE, SIPARIA.	72	36	117	0	225	543
	TOTALS CARRIED FORWARD	716	291	892	4	1,903	3,782

ELECTIONS TO THE COUNCIL OF THE SIPARIA CORPORATION, 2013 ELECTORAL DISTRICT OF SIPARIA WEST/FYZABAD

POLLING DIVISION	POLLING STATION	VOTES	CAST FOR EACH CAI	NDIDATE	REJECTED BALLOTS	VOTES CAST	ELECTORAL LIST
NUMBER	ADDRESS	ALEXANDER, MAURICE P.N.M.	BROWN, ALSTON BRIAN I.L.P.	MAYRHOO, DOODNATH U.N.C.	NUMBER AT EACH POLLING STATION	NUMBER AT EACH POLLING STATION	NUMBER OF NAMES ON LIST BY POLLING DIVISION
	TOTALS BROUGHT FORWARD	716	291	892	4	1,903	3,782
*4485	FYZABAD ANGLICAN SECONDARY SCHOOL CREST CAMP, FYZABAD.	232	60	104	3	399	614
4490	FYZABAD PRESBYTERIAN SCHOOL LUM TACK HILL, FYZABAD.	54	14	16	0	84	193
4495-01	FYZABAD PRESBYTERIAN SCHOOL LUM TACK HILL, FYZABAD.	157	27	28	0	212	798
4495-02	FYZABAD PRESBYTERIAN SCHOOL LUM TACK HILL, FYZABAD.	135	35	39	0	209	
4510-01	FYZABAD ANGLICAN SECONDARY SCHOOL CREST CAMP, FYZABAD.	126	28	84	0	238	824
4510-02	FYZABAD ANGLICAN SECONDARY SCHOOL CREST CAMP, FYZABAD.	78	32	102	0	212	
	TOTALS	1,498	487	1,265	7	3,257	6,211

^{* -} Polling Station where the ballots of Special Electors were intermixed (Rule 93, of the Election (Amendment) Rules, 1986).

ELECTIONS TO THE COUNCIL OF THE SIPARIA CORPORATION, 2013 ELECTORAL DISTRICT OF SIPARIA WEST/FYZABAD

POLLING DIVISION	POLLING STATION	VOTES	CAST FOR EACH CAI	NDIDATE	REJECTED BALLOTS	VOTES CAST	ELECTORAL LIST
NUMBER	ADDRESS	ALEXANDER, MAURICE P.N.M.	BROWN, ALSTON BRIAN I.L.P.	MAYRHOO, DOODNATH U.N.C.	NUMBER AT EACH POLLING STATION	NUMBER AT EACH POLLING STATION	NUMBER OF NAMES ON LIST BY POLLING DIVISION
	TOTALS BROUGHT FORWARD	1,498	487	1,265	7	3,257	6,211
4511	FYZABAD ANGLICAN SECONDARY SCHOOL CREST CAMP, FYZABAD.	96	36	35	0	167	401
4515	FYZABAD ANGLICAN SECONDARY SCHOOL CREST CAMP, FYZABAD.	59	29	68	0	156	315
4520	FOREST RESERVE A.C. SCHOOL MAIN ROAD, FOREST RESERVE.	24	3	4	0	31	73
4525	FOREST RESERVE A.C. SCHOOL MAIN ROAD, FOREST RESERVE.	40	36	91	0	167	286
	TOTALS	1,717	591	1,463	7	3,778	7,286

I hereby certify that the foregoing is a Statement of the Poll showing the number of votes cast for each Candidate, and do on this 22nd day of October, 2013 declare MAURICE ALEXANDER elected.

LAWRENCE OLIVER
Returning Officer
Electoral District of SIPARIA WEST/FYZABAD

ELECTIONS TO THE COUNCIL OF THE SIPARIA CORPORATION, 2013 ELECTORAL DISTRICT OF OTAHEITE/ROUSILLAC

POLLING DIVISION	POLLING STATION	VOTES	CAST FOR EACH CAN	NDIDATE	REJECTED BALLOTS	VOTES CAST	ELECTORAL LIST
NUMBER	ADDRESS	BISSOON, KRISHNANAND I.L.P.	MAHARAJ, ANAND P.N.M.	RAMADHARSINGH, CHANARDAYE U.N.C.	NUMBER AT EACH POLLING STATION	NUMBER AT EACH POLLING STATION	NUMBER OF NAMES ON LIST BY POLLING DIVISION
4405-01	SOUTH OROPOUCHE R.C. SCHOOL ST. MARY'S VILLAGE, SOUTH OROPOUCHE.	63	108	147	2	320	3,407
4405-02	SOUTH OROPOUCHE R.C. SCHOOL ST. MARY'S VILLAGE, SOUTH OROPOUCHE.	81	110	157	0	348	
4405-03	SOUTH OROPOUCHE R.C. SCHOOL ST. MARY'S VILLAGE, SOUTH OROPOUCHE.	79	100	188	2	369	
4405-04	SOUTH OROPOUCHE R.C. SCHOOL ST. MARY'S VILLAGE, SOUTH OROPOUCHE.	45	25	197	2	269	
4405-05	SOUTH OROPOUCHE R.C. SCHOOL ST. MARY'S VILLAGE, SOUTH OROPOUCHE.	53	83	124	1	261	
*4610-01	ROUSILLAC PRESBYTERIAN SCHOOL SOUTHERN MAIN ROAD, ROUSILLAC.	93	128	127	3	351	2,239
	TOTALS CARRIED FORWARD	414	554	940	10	1,918	5,646

^{* -} Polling Station where the ballots of Special Electors were intermixed (Rule 93, of the Election (Amendment) Rules, 1986).

ELECTIONS TO THE COUNCIL OF THE SIPARIA CORPORATION, 2013

POLLING DIVISION	POLLING STATION	VOTES	CAST FOR EACH CAN	NDIDATE	REJECTED BALLOTS	VOTES CAST	ELECTORAL LIST
NUMBER	ADDRESS	BISSOON, KRISHNANAND I.L.P.	MAHARAJ, ANAND P.N.M.	RAMADHARSINGH, CHANARDAYE U.N.C.	NUMBER AT EACH POLLING STATION	NUMBER AT EACH POLLING STATION	NUMBER OF NAMES ON LIST BY POLLING DIVISION
	TOTALS BROUGHT FORWARD	414	554	940	10	1,918	5,646
4610-02	ROUSILLAC PRESBYTERIAN SCHOOL SOUTHERN MAIN ROAD, ROUSILLAC.	77	102	124	0	303	
4610-03	ROUSILLAC PRESBYTERIAN SCHOOL SOUTHERN MAIN ROAD, ROUSILLAC.	85	68	237	0	390	
4610-04	ROUSILLAC PRESBYTERIAN SCHOOL SOUTHERN MAIN ROAD, ROUSILLAC.	49	54	98	0	201	
4615-01	ROUSILLAC PRESBYTERIAN SCHOOL SOUTHERN MAIN ROAD, ROUSILLAC.	80	38	167	0	285	955
4615-02	ROUSILLAC PRESBYTERIAN SCHOOL SOUTHERN MAIN ROAD, ROUSILLAC.	64	22	182	0	268	
4630	LA BREA COMMUNITY CENTRE POINT SABLE ROAD, LA BREA.	33	218	13	3	267	551
	TOTALS	802	1,056	1,761	13	3,632	7,152

ELECTIONS TO THE COUNCIL OF THE SIPARIA CORPORATION, 2013 ELECTORAL DISTRICT OF OTAHEITE/ROUSILLAC

POLLING DIVISION	POLLING STATION	VOTES	CAST FOR EACH CAN	NDIDATE	REJECTED BALLOTS	VOTES CAST	ELECTORAL LIST
NUMBER	ADDRESS	BISSOON, KRISHNANAND I.L.P.	NUMBER AT EACH POLLING STATION	NUMBER AT EACH POLLING STATION	NUMBER OF NAMES ON LIST BY POLLING DIVISION		
	TOTALS BROUGHT FORWARD	802	1,056	1,761	13	3,632	7,152
4631-01	LA BREA COMMUNITY CENTRE POINT SABLE ROAD, LA BREA.	62	206	84	2	354	1,395
4631-02	LA BREA COMMUNITY CENTRE POINT SABLE ROAD, LA BREA.	48	169	93	0	310	
4635	LA BREA COMMUNITY CENTRE POINT SABLE ROAD, LA BREA.	14	53	6		73	161
	TOTALS	926	1,484	1,944	15	4,369	8,708

I hereby certify that the foregoing is a Statement of the Poll showing the number of votes cast for each Candidate, and do on this 22nd day of October, 2013 declare CHANARDAYE RAMADHARSINGH elected.

GOWRIE GENE
Returning Officer
Electoral District of OTAHEITE/ROUSILLAC

ELECTIONS TO THE COUNCIL OF THE SIPARIA CORPORATION, 2013 ELECTORAL DISTRICT OF BRIGHTON/VESSIGNY

POLLING DIVISION	POLLING STATION		VOTES CAST FOR	EACH CANDIDATE		REJECTED BALLOTS	VOTES CAST	ELECTORAL LIST
NUMBER	ADDRESS	DEBESETTE, GERALD P.N.M.	EDMUND, SHAWN I.L.P.	EDWARDS, PATRICE TRICIA M.S.J.	FRANCIS, CHARMAINE U.N.C.	NUMBER AT EACH POLLING STATION	NUMBER AT EACH POLLING STATION	NUMBER OF NAMES ON LIST BY POLLING DIVISION
4620-01	SOBO COMMUNITY CENTRE SOBO VILLAGE, LA BREA.	87	47	2	55	1	192	873
4620-02	SOBO COMMUNITY CENTRE SOBO VILLAGE, LA BREA.	39	58	2	73	0	172	
4625-01	VESSIGNY SECONDARY SCHOOL SOUTHERN MAIN ROAD, VESSIGNY VILLAGE.	107	22	8	16	0	153	815
*4625-02	VESSIGNY SECONDARY SCHOOL SOUTHERN MAIN ROAD, VESSIGNY VILLAGE.	167	34	5	9	0	215	
4632-01	BRIGHTON A.C. SCHOOL SOUTHERN MAIN ROAD, LA BREA.	130	21	3	19	1	174	909
4632-02	BRIGHTON A.C. SCHOOL SOUTHERN MAIN ROAD, LA BREA.	125	27	4	31	1	188	
	TOTALS CARRIED FORWARD	655	209	24	203	3	1,094	2,597

^{* -} Polling Station where the ballots of Special Electors were intermixed (Rule 93, of the Election (Amendment) Rules, 1986).

ELECTIONS TO THE COUNCIL OF THE SIPARIA CORPORATION, 2013 ELECTORAL DISTRICT OF BRIGHTON/VESSIGNY

POLLING DIVISION	POLLING STATION		VOTES CAST FOR	EACH CANDIDATE		REJECTED BALLOTS	VOTES CAST	ELECTORAL LIST
NUMBER	ADDRESS	DEBESETTE, GERALD P.N.M.	EDMUND, SHAWN I.L.P.	EDWARDS, PATRICE TRICIA M.S.J.	FRANCIS, CHARMAINE U.N.C.	NUMBER AT EACH POLLING STATION	NUMBER AT EACH POLLING STATION	NUMBER OF NAMES ON LIST BY POLLING DIVISION
	TOTALS BROUGHT FORWARD	655	209	24	203	3	1,094	2,597
4640	BRIGHTON A.C. SCHOOL SOUTHERN MAIN ROAD, LA BREA.	236	28	4	14	0	282	661
4645	LA BREA R.C. SCHOOL RAILROAD AVENUE, LA BREA.	101	6	12	3	1	123	293
4650	LA BREA R.C. SCHOOL RAILROAD AVENUE, LA BREA.	54	8	3	6	1	72	156
4655	LA BREA R.C. SCHOOL RAILROAD AVENUE, LA BREA.	184	49	9	5	1	248	515
4660	LA BREA R.C. SCHOOL RAILROAD AVENUE, LA BREA.	65	17	4	6	1	93	214
4665-01	VESSIGNY SECONDARY SCHOOL SOUTHERN MAIN ROAD, VESSIGNY VILLAGE.	129	24	10	18	3	184	947
	TOTALS CARRIED FORWARD	1,424	341	66	255	10	2,096	5,383

ELECTIONS TO THE COUNCIL OF THE SIPARIA CORPORATION, 2013 ELECTORAL DISTRICT OF BRIGHTON/VESSIGNY

POLLING DIVISION	POLLING STATION		VOTES CAST FOR	EACH CANDIDATE		REJECTED BALLOTS	VOTES CAST	ELECTORAL LIST
NUMBER	ADDRESS	DEBESETTE, GERALD P.N.M.	EDMUND, SHAWN I.L.P.	EDWARDS, PATRICE TRICIA M.S.J.	FRANCIS, CHARMAINE U.N.C.	NUMBER AT EACH POLLING STATION	NUMBER AT EACH POLLING STATION	NUMBER OF NAMES ON LIST BY POLLING DIVISION
	TOTALS BROUGHT FORWARD	1,424	341	66	255	10	2,096	5,383
4665-02	VESSIGNY SECONDARY SCHOOL SOUTHERN MAIN ROAD, VESSIGNY VILLAGE.	120	20	5	51	0	196	
4670	VANCE RIVER R.C. SCHOOL KERN STREET, VANCE RIVER.	179	24	52	22	0	277	572
4675	VANCE RIVER R.C. SCHOOL KERN STREET, VANCE RIVER.	6	2	1	0	0	9	43
4677	VANCE RIVER R.C. SCHOOL KERN STREET, VANCE RIVER.	25	7	10	9	0	51	122
4680	GUAPO GOVERNMENT PRIMARY SCHOOL SOUTHERN MAIN ROAD, GUAPO.	193	52	12	6	4	267	595
4685-01	GUAPO GOVERNMENT PRIMARY SCHOOL SOUTHERN MAIN ROAD, GUAPO.	113	27	6	6	0	152	796
	TOTALS	2,060	473	152	349	14	3,048	7,511

ELECTIONS TO THE COUNCIL OF THE SIPARIA CORPORATION, 2013 ELECTORAL DISTRICT OF BRIGHTON/VESSIGNY

POLLING DIVISION	POLLING STATION		VOTES CAST FOR	EACH CANDIDATE	:	REJECTED BALLOTS	VOTES CAST	ELECTORAL LIST
NUMBER	ADDRESS	DEBESETTE, GERALD P.N.M.	EDMUND, SHAWN I.L.P.	EDWARDS, PATRICE TRICIA M.S.J.	NUMBER AT EACH POLLING STATION	NUMBER AT EACH POLLING STATION	NUMBER OF NAMES ON LIST BY POLLING DIVISION	
	TOTALS BROUGHT FORWARD	2,060	473	152	349	14	3,048	7,511
4685-02	GUAPO GOVERNMENT PRIMARY SCHOOL SOUTHERN MAIN ROAD, GUAPO.	90	45	6	10	0	151	
4690	GUAPO GOVERNMENT PRIMARY SCHOOL SOUTHERN MAIN ROAD, GUAPO.	98	21	8	3	1	131	378
	TOTALS	2,248	539	166	362	15	3,330	7,889

I hereby certify that the foregoing is a Statement of the Poll showing the number of votes cast for each Candidate, and do on this 22nd day of October, 2013 declare GERALD DEBESETTE elected.

GOWRIE GENE
Returning Officer
Electoral District of BRIGHTON/VESSIGNY

POLLING DIVISION	POLLING STATION	VOTES	CAST FOR EACH CAN	NDIDATE	REJECTED BALLOTS	VOTES CAST	ELECTORAL LIST
NUMBER	ADDRESS	ARCHIE, RANDOLPH P.N.M	BOWRIN, DERYCK COLLIN U.N.C.	SUPERSAD, ROGER I.L.P.	NUMBER AT EACH POLLING STATION	NUMBER AT EACH POLLING STATION	NUMBER OF NAMES ON LIST BY POLLING DIVISION
4410-01	SOUTH OROPOUCHE COMMUNITY CENTRE FYZABAD ROAD, AVOCAT.	103	63	27	1	194	846
4410-02	SOUTH OROPOUCHE COMMUNITY CENTRE FYZABAD ROAD, AVOCAT.	72	128	38	1	239	
4415	PEPPER VILLAGE GOVERNMENT SCHOOL PEPPER VILLAGE, FYZABAD.	82	131	43	1	257	519
4420	AVOCAT (A.P.S.) VEDIC SCHOOL SIPARIA OLD ROAD, AVOCAT.	107	132	84	1	324	613
4425-01	FYZABAD PRESBYTERIAN SCHOOL LUM TACK HILL, FYZABAD.	188	48	37	0	273	1,028
4425-02	FYZABAD PRESBYTERIAN SCHOOL LUM TACK HILL, FYZABAD.	143	73	45	3	264	
	TOTALS CARRIED FORWARD	695	575	274	7	1,551	3,006

ELECTIONS TO THE COUNCIL OF THE SIPARIA CORPORATION, 2013 ELECTORAL DISTRICT OF MON DESIR

POLLING DIVISION	POLLING STATION	VOTES	CAST FOR EACH CAN	NDIDATE	REJECTED BALLOTS	VOTES CAST	ELECTORAL LIST
NUMBER	ADDRESS	ARCHIE, RANDOLPH P.N.M	BOWRIN, DERYCK COLLIN U.N.C.	SUPERSAD, ROGER I.L.P.	NUMBER AT EACH POLLING STATION	NUMBER AT EACH POLLING STATION	NUMBER OF NAMES ON LIST BY POLLING DIVISION
	TOTALS BROUGHT FORWARD	695	575	274	7	1,551	3,006
4430	FYZABAD PRESBYTERIAN SCHOOL LUM TACK HILL, FYZABAD.	88	146	74	0	308	555
4435-01	SIPARIA ROAD KABIR PANTH ASSOCIATION SCH. SIPARIA ROAD, THICK VILLAGE.	100	79	34	0	213	867
4435-02	SIPARIA ROAD KABIR PANTH ASSOCIATION SCH. SIPARIA ROAD, THICK VILLAGE.	83	100	33	0	216	
*4500	PEPPER VILLAGE GOVERNMENT SCHOOL PEPPER VILLAGE, FYZABAD.	188	168	74	0	430	698
4505-01	PEPPER VILLAGE GOVERNMENT SCHOOL PEPPER VILLAGE, FYZABAD	59	197	46	2	304	1,155
4505-02	PEPPER VILLAGE GOVERNMENT SCHOOL PEPPER VILLAGE, FYZABAD	54	186	63	0	303	
	TOTALS	1,267	1,451	598	9	3,325	6,281

^{* -} Polling Station where the ballots of Special Electors were intermixed (Rule 93, of the Election (Amendment) Rules, 1986).

ELECTIONS TO THE COUNCIL OF THE SIPARIA CORPORATION, 2013 ELECTORAL DISTRICT OF MON DESIR

POLLING DIVISION	POLLING STATION	VOTES	CAST FOR EACH CAI	NDIDATE	REJECTED BALLOTS	VOTES CAST	ELECTORAL LIST
NUMBER	ADDRESS	ARCHIE, RANDOLPH P.N.M	BOWRIN, DERYCK COLLIN U.N.C.	NUMBER AT EACH POLLING STATION	NUMBER AT EACH POLLING STATION	NUMBER OF NAMES ON LIST BY POLLING DIVISION	
4605-01 4605-02	TOTALS BROUGHT FORWARD ROUSILLAC HINDU SCHOOL KISSOON TRACE, GRANTS ROAD, ROUSILLAC. ROUSILLAC HINDU SCHOOL, KISSOON TRACE, GRANTS ROAD, ROUSILLAC.	1,267 11 3	1,451 194 216	598 30 40	9 0 1	3,325 235 260	6,281 856
	TOTALS	1,281	1,861	668	10	3,820	7,137

I hereby certify that the foregoing is a Statement of the Poll showing the number of votes cast for each Candidate, and do on this 22nd day of October, 2013 declare DERYCK COLLIN BOWRIN elected.

GOWRIE GENE
Returning Officer
Electoral District of MON DESIR

ELECTIONS TO THE COUNCIL OF THE SIPARIA CORPORATION, 2013 ELECTORAL DISTRICT OF CEDROS

POLLING DIVISION	POLLING STATION	VOTES	CAST FOR EACH CAN	DIDATE	REJECTED BALLOTS	VOTES CAST	ELECTORAL LIST
NUMBER	ADDRESS	JOSEPH, DENISE CHERYL P.N.M.	JOSEPH, NURSE, SEWNAL, AT DENISE CHERYL LYVON RAMESH PO ST		NUMBER AT EACH POLLING STATION	NUMBER AT EACH POLLING STATION	NUMBER OF NAMES ON LIST BY POLLING DIVISION
4790-01	CAP-DE-VILLE COMMUNITY CENTRE ERIN ROAD, CAP-DE-VILLE.	101	60	29	1	191	1,645
4790-02	CAP-DE-VILLE COMMUNITY CENTRE ERIN ROAD, CAP-DE-VILLE.	95	54	67	0	216	
4790-03	CAP-DE-VILLE COMMUNITY CENTRE ERIN ROAD, CAP-DE-VILLE.	111	46	55	1	213	÷
4795	CHATHAM GOVERNMENT SCHOOL CHATHAM ROAD, CHATHAM.	50	39	88	1	178	416
4805	SOUTHERN CENTRAL A.C. SCHOOL SOUTHERN MAIN ROAD, COROMANDEL.	21	81	240	2	344	653
4810-01	GRANVILLE R.C. SCHOOL SYFOO TRACE, GRANVILLE.	9	84	217	1	311	1,059
	TOTALS CARRIED FORWARD	387	364	696	6	1,453	3,773

ELECTIONS TO THE COUNCIL OF THE SIPARIA CORPORATION, 2013 ELECTORAL DISTRICT OF CEDROS

POLLING DIVISION	POLLING STATION	VOTES	CAST FOR EACH CAN	IDIDATE	REJECTED BALLOTS	VOTES CAST	ELECTORAL LIST
NUMBER	ADDRESS	JOSEPH, DENISE CHERYL P.N.M.	NURSE, LYVON I.L.P.	SEWNAL, RAMESH U.N.C.	NUMBER AT EACH POLLING STATION	NUMBER AT EACH POLLING STATION	NUMBER OF NAMES ON LIST BY POLLING DIVISION
	TOTALS BROUGHT FORWARD	387	364	696	6	1,453	3,773
4810-02	GRANVILLE R.C. SCHOOL SYFOO TRACE, GRANVILLE.	6	66	212	0	284	
4815-01	CEDROS SECONDARY SCHOOL PERSEVERANCE ROAD, BONASSE VILLAGE.	88	28	141	1	258	838
4815-02	CEDROS SECONDARY SCHOOL PERSEVERANCE ROAD, BONASSE VILLAGE.	67	44	104	0	215	
4820	CEDROS SECONDARY SCHOOL PERSEVERANCE ROAD, BONASSE VILLAGE.	12	67	108	1	188	324
4825	CEDROS COMMUNITY CENTRE BONASSE VILLAGE, CEDROS.	75	88	173	2	338	606
*4830	LOCHMABEN R.C. SCHOOL FULLERTON ROAD, FULLERTON VILLAGE, CEDROS.	120	113	180	1	414	588
	TOTALS	755	770	1,614	11	3,150	6,129

^{* -} Polling Station where the ballots of Special Electors were intermixed (Rule 93, of the Election (Amendment) Rules, 1986).

ELECTIONS TO THE COUNCIL OF THE SIPARIA CORPORATION, 2013 ELECTORAL DISTRICT OF CEDROS

POLLING DIVISION	POLLING STATION	VOTES	CAST FOR EACH CAN	IDIDATE	REJECTED BALLOTS	VOTES CAST	ELECTORAL LIST
NUMBER	ADDRESS	JOSEPH, DENISE CHERYL P.N.M.	NURSE, LYVON I.L.P.	NUMBER AT EACH POLLING STATION	NUMBER AT EACH POLLING STATION	NUMBER OF NAMES ON LIST BY POLLING DIVISION	
	TOTALS BROUGHT FORWARD	755	770	1,614	11	3,150	6,129
4835	LOCHMABEN R.C. SCHOOL FULLERTON ROAD, FULLERTON VILLAGE, CEDROS.	17	24	83	2	126	200
4840	ICACOS GOV'T PRIMARY SCHOOL BEACH ROAD, ICACOS.	91	115	196	0	402	665
	TOTALS	863	909	1,893	13	3,678	6,994

I hereby certify that the foregoing is a Statement of the Poll showing the number of votes cast for each Candidate, and do on this 22nd day of October, 2013 declare RAMESH SEWNAL elected.

RUDOLPH SINGH Returning Officer Electoral District of CEDROS

ELECTIONS TO THE COUNCIL OF THE SIPARIA CORPORATION, 2013 ELECTORAL DISTRICT OF ERIN

POLLING DIVISION	POLLING STATION		VOTES CAST FO	DR EACH CANDIDATE		REJECTED BALLOTS	VOTES CAST	ELECTORAL LIST
NUMBER	ADDRESS	ALEXIS, GODFREY U.N.C.	FRANCOIS, JUNIOR SELWYN I.L.P.	HENRY, THEOPHILIUS PHILLIP M.S.J.	RAMDEO, ARLENE P.N.M.	NUMBER AT EACH POLLING STATION	NUMBER AT EACH POLLING STATION	NUMBER OF NAMES ON LIST BY POLLING DIVISION
4530	FOREST RESERVE A.C. SCHOOL MAIN ROAD, FOREST RESERVE.	3	4	0	9	0	16	52
4535-01	SANTA FLORA A.C. SCHOOL SIPARIA ERIN ROAD, SANTA FLORA.	21	33	15	144	0	213	1,035
4535-02	SANTA FLORA A.C. SCHOOL SIPARIA ERIN ROAD, SANTA FLORA.	37	39	16	99	0	191	
4555-01	PALO SECO SECONDARY SCHOOL SIPARIA ERIN ROAD, PALO SECO.	18	33	11	178	4	244	1,010
4555-02	PALO SECO SECONDARY SCHOOL SIPARIA ERIN ROAD, PALO SECO.	46	18	12	148	0	224	
4570-01	RANCHO QUEMADO GOV'T PRIMARY SCH. RANCHO SOUTH TRACE, RANCHO QUEMADO.	14	22	10	124	0	170	751
	TOTALS CARRIED FORWARD	139	149	64	702	4	1,058	2,848

ELECTIONS TO THE COUNCIL OF THE SIPARIA CORPORATION, 2013 ELECTORAL DISTRICT OF ERIN

POLLING DIVISION	POLLING STATION		VOTES CAST FO	DR EACH CANDIDATE		REJECTED BALLOTS	VOTES CAST	ELECTORAL LIST
NUMBER	ADDRESS	ALEXIS, GODFREY U.N.C.	FRANCOIS, JUNIOR SELWYN I.L.P.	HENRY, THEOPHILIUS PHILLIP M.S.J.	RAMDEO, ARLENE P.N.M.	NUMBER AT EACH POLLING STATION	NUMBER AT EACH POLLING STATION	NUMBER OF NAMES ON LIST BY POLLING DIVISION
	TOTALS BROUGHT FORWARD	139	149	64	702	4	1,058	2,848
4570-02	RANCHO QUEMADO GOV'T PRIMARY SCH. RANCHO SOUTH TRACE, RANCHO QUEMADO.	20	21	1	101	0	143	
4575	RANCHO QUEMADO GOV'T PRIMARY SCH. RANCHO SOUTH TRACE, RANCHO QUEMADO.	60	33	4	146	0	243	653
4580-01	ERIN R.C. SCHOOL SIPARIA ERIN ROAD, ERIN.	19	16	3	79	1	118	760
4580-02	ERIN R.C. SCHOOL SIPARIA ERIN ROAD, ERIN.	52	16	0	83	0	151	
4585	BUENOS AYRES GOVERNMENT SCHOOL ERIN ROAD, BUENOS AYRES.	35	18	1	111	0	165	464
*4590	CHATHAM YOUTH FACILITY SOUTHERN MAIN ROAD, CHATHAM.	37	31	1	71	1	141	173
	TOTALS CARRIED FORWARD	362	284	74	1,293	6	2,019	4,898

^{* -} Polling Station where the ballots of Special Electors were intermixed (Rule 93, of the Election (Amendment) Rules, 1986).

ELECTIONS TO THE COUNCIL OF THE SIPARIA CORPORATION, 2013 ELECTORAL DISTRICT OF ERIN

POLLING DIVISION	POLLING STATION		VOTES CAST FO	OR EACH CANDIDATE		REJECTED BALLOTS	VOTES CAST	ELECTORAL LIST
NUMBER	ADDRESS	ALEXIS, GODFREY U.N.C.	FRANCOIS, JUNIOR SELWYN I.L.P.	HENRY, THEOPHILIUS PHILLIP M.S.J.	RAMDEO, ARLENE P.N.M.	NUMBER AT EACH POLLING STATION	NUMBER AT EACH POLLING STATION	NUMBER OF NAMES ON LIST BY POLLING DIVISION
	TOTALS BROUGHT FORWARD	362	284	74	1,293	6	2,019	4,898
4595-01	SALAZAR TRACE GOVERNMENT SCHOOL SALAZAR TRACE, POINT FORTIN.	56	81	9	122	2	270	1,351
4595-02	SALAZAR TRACE GOVERNMENT SCHOOL SALAZAR TRACE, POINT FORTIN.	69	77	1	83	0	230	
4600	LOT 10 COMMUNITY CENTRE LOT 10 VILLAGE, GUAPO.	5	27	1	83	0	116	308
4785	CHATHAM YOUTH FACILITY SOUTHERN MAIN ROAD, CHATHAM.	59	85	9	116	0	269	591
4800	CHATHAM YOUTH FACILITY SOUTHERN MAIN ROAD, CHATHAM.	86	40	5	97	0	228	575
	TOTALS	637	594	99	1,794	8	3,132	7,723

I hereby certify that the foregoing is a Statement of the Poll showing the number of votes cast for each Candidate, and do on this 22nd day of October, 2013 declare ARLENE RAMDEO elected.

RUDOLPH SINGH Returning Officer Electoral District of ERIN

ELECTIONS TO THE COUNCIL OF THE SIPARIA CORPORATION, 2013 ELECTORAL DISTRICT OF PALO SECO

POLLING DIVISION	POLLING STATION		VOTES CAST FO	DR EACH CANDIDA	TE	REJECTED BALLOTS	VOTES CAST	ELECTORAL LIST
NUMBER	ADDRESS	MARSHALL, KNOLLY I.L.P.	MOHAMMED, FAROUK U.N.C.	NEPTUNE, CHRISTINE P.N.M.	THOMAS, PHILBERT FESTUS L. M.S.J.	NUMBER AT EACH POLLING STATION	NUMBER AT EACH POLLING STATION	NUMBER OF NAMES ON LIST BY POLLING DIVISION
4450-01	SIPARIA S.D.A. PRIMARY SCHOOL 7 STATION STREET, SIPARIA.	24	11	131	3	1	170	834
4450-02	SIPARIA S.D.A. PRIMARY SCHOOL 7 STATION STREET, SIPARIA.	29	18	113	3	4	167	
*4455	SIPARIA BOYS' R.C. SCHOOL MARY STREET, SIPARIA.	30	25	158	1	0	214	291
4465-01	SIPARIA BOYS' R.C. SCHOOL MARY STREET, SIPARIA.	35	25	216	5	0	281	1,161
4465-02	SIPARIA BOYS' R.C. SCHOOL MARY STREET, SIPARIA.	40	19	177	4	1	241	
4470-01	ERIN ROAD PRESBYTERIAN SCHOOL SIPARIA ERIN ROAD, QUARRY VILLAGE.	27	39	110	3	0	179	891
	TOTALS CARRIED FORWARD	185	137	905	19	6	1,252	3,177

^{* -} Polling Station where the ballots of Special Electors were intermixed (Rule 93, of the Election (Amendment) Rules, 1986).

POLLING DIVISION	POLLING STATION		VOTES CAST FO	DR EACH CANDIDA	TE	REJECTED BALLOTS	VOTES CAST	ELECTORAL LIST
NUMBER	ADDRESS	MARSHALL, KNOLLY I.L.P.	MOHAMMED, FAROUK U.N.C.	NEPTUNE, CHRISTINE P.N.M.	THOMAS, PHILBERT FESTUS L. M.S.J.	NUMBER AT EACH POLLING STATION	NUMBER AT EACH POLLING STATION	NUMBER OF NAMES ON LIST BY POLLING DIVISION
	TOTALS BROUGHT FORWARD	185	137	905	19	6	1,252	3,177
4470-02	ERIN ROAD PRESBYTERIAN SCHOOL SIPARIA ERIN ROAD, QUARRY VILLAGE.	32	88	66	6	0	192	
4471	ERIN ROAD PRESBYTERIAN SCHOOL SIPARIA ERIN ROAD, QUARRY VILLAGE.	52	105	82	6	0	245	516
4540	SANTA FLORA GOVERNMENT SCHOOL SCHOOL ROAD, SANTA FLORA.	38	20	143	6	0	207	420
4541-01	SANTA FLORA GOVERNMENT SCHOOL SCHOOL ROAD, SANTA FLORA.	53	48	154	12	0	267	
4541-02	SANTA FLORA GOVERNMENT SCHOOL SCHOOL ROAD, SANTA FLORA.	73	44	136	12	0	265	1,199
4550	PALO SECO SECONDARY SCHOOL SIPARIA ERIN ROAD, PALO SECO.	61	85	168	25	1	340	735
	TOTALS CARRIED FORWARD	494	527	1654	86	7	2768	6047

ELECTIONS TO THE COUNCIL OF THE SIPARIA CORPORATION, 2013 ELECTORAL DISTRICT OF PALO SECO

POLLING DIVISION	POLLING STATION		VOTES CAST FO	DR EACH CANDIDA	REJECTED BALLOTS	VOTES CAST	ELECTORAL LIST	
NUMBER	ADDRESS	MARSHALL, KNOLLY I.L.P.	MOHAMMED, FAROUK U.N.C.	NEPTUNE, CHRISTINE P.N.M.	THOMAS, PHILBERT FESTUS L. M.S.J.	NUMBER AT EACH POLLING STATION	NUMBER AT EACH POLLING STATION	NUMBER OF NAMES ON LIST BY POLLING DIVISION
	TOTALS BROUGHT FORWARD	494	527	1,654	86	7	2,768	6,047
4560	PALO SECO SECONDARY SCHOOL SIPARIA ERIN ROAD, PALO SECO.	37	41	136	16	0	230	559
4565-01	PALO SECO SECONDARY SCHOOL SIPARIA ERIN ROAD, PALO SECO.	30	15	103	7	0	155	917
4565-02	PALO SECO SECONDARY SCHOOL SIPARIA ERIN ROAD, PALO SECO.	31	27	130	6	0	194	
4576	RANCHO QUEMADO GOV'T PRIMARY SCH. RANCHO SOUTH TRACE, RANCHO QUEMADO.	31	62	129	1	0	223	599
	TOTALS	623	672	2,152	116	7	3,570	8,122

I hereby certify that the foregoing is a Statement of the Poll showing the number of votes cast for each Candidate, and do on this 22nd day of October, 2013 declare CHRISTINE NEPTUNE elected.

RUDOLPH SINGH
Returning Officer
Electoral District of PALO SECO

ELECTORAL DISTRICT	ELECTORAL LIST	VALID VOTES POLLED	REJECTED BALLOTS	TOTAL BALLOTS CAST	CANDIDATES DECLARED ELECTED AND THEIR PARTY AFFILIATION	
MUNICIPAL CORPORATION OF PORT OF SPAIN						
ST. JAMES WEST	3,390	1,136	11	1,147	WENDELL STEPHEN	P.N.M.
ST. JAMES EAST	3,069	996	14	1,010	JAMEEL BISNATH	P.N.M.
WOODBROOK	3,374	1,292	3	1,295	JUNE DONNA DURHAM	P.N.M.
NORTHERN PORT OF SPAIN	3,297	1,047	8	1,055	KERON VALENTINE	P.N.M.
BELMONT EAST	3,289	1,148	1	1,149	DARRYL RAJPAUL	P.N.M.
BELMONT NORTH AND WEST	3,324	1,136	3	1,139	FARAI HOVE MASAISAI	P.N.M.
SOUTHERN PORT OF SPAIN	3,314	1,091	3	1,094	ASWAD DADA GABRIEL	P.N.M.
EAST DRY RIVER	2,942	952	9	961	NEDRA MC CLEAN	P.N.M.
ST. ANN'S RIVER SOUTH	3,330	945	2	947	ASHTINE THOMASON	P.N.M.
ST. ANN'S RIVER CENTRAL	3,311	876	9	885	KENO QUINCY ROMEO	P.N.M.
ST. ANN'S RIVER NORTH	2,928	918	5	923	HILLAN CADENA MOREAN	P.N.M.
BELMONT SOUTH	3,064	1,011	7	1,018	JENNEL ARLENE YOUNG	P.N.M.
SUB-TOTALS	38,632	12,548	75	12,623		
MUNICIPAL CORPORATION OF SAN FERNANDO					,	
MARABELLA WEST	5,322	2,405	17	2,422	LA VERNE ALLISON SMITH	P.N.M.
MARABELLA EAST	6,077	3,023	9	3.032	ARNOLD RYAN SOOGRIM	P.N.M.
MARABELLA SOUTH/VISTABELLA	5,120	2,209	7	2,216	PHILIP STANISLAUS MONTANO	P.N.M.
PLEASANTVILLE	5,605	2,679	4	2,683	ROBERT PARRIS	P.N.M.
COCOYEA/TAROUBA	6,127	2,978	5	2,983	RONDELL ADRIAN DONAWA	P.N.M.
MON REPOS/NAVET	6,025	2,538	9	2,547	SHAKA DANIEL JOSEPH	P.N.M.
SPRINGVALE/PARADISE	5,425	2,541	11	2,552	NAIGUM DUMAS JOSEPH	P.N.M.
LES EFFORTS WEST/LA ROMAIN	5,569	2,590	6	2,596	JANKEE RAGHUNANAN	C.O.P
LES EFFORTS EAST/CIPERO	5,052	2,253	8	2,261	SHERRIE HAMIDAN LORNA ALI	P.N.M.
SUB-TOTALS	50,322	23,216	76	23,292		

408

1,474 1,733 1,618		BALLOTS CAST
1,733		
1,777 1,774 2,254 1,704	MICHAEL CASTELLANO P.N.N JULIET HILARY BERNARD P.N.N ANTHONY DAVIS P.N.N LISA ROXANNE MORRIS-JULIAN P.N.N LINETTE SHAFFIE-RAMCHARAN P.N.N ANTHONY GARCIA P.N.N LINCOLN BOBB P.N.N	7 1,481 5 1,738 3 1,621 5 1,782 6 1,780 10 2,264 4 1,708
1,232 1,162 1,340 1,298 1,126 1,139	SHERWIN ST. HILLAIRE P.N.M JANELLE ST. HILAIRE P.N.M KWESI THOMAS P.N.M PETER BHARAT P.N.M KENNEDY RICHARDS P.N.M KRISCIA SIMON P.N.M	14 1,246 8 1,170 5 1,345 3 1,301 3 1,129 9 1,148 42 7,339
4,127 4,376 3,981 3,712 4,009 3,758 4,007 3,965	DEBIDEEN MANICK U.N.C JANELLE JOE P.N.N MOMEENA HOSEIN U.N.C VANDANA MOHIT U.N.C LISA RACHAEL HOLDER P.N.N RONALD HERMAN HEERA P.N.N FAAIQ SALEEL MOHAMMED I.L.P SIMEON TIMOTHY MAHABIR I.L.P	6 4,133 6 4,382 10 3,991 5 3,717 12 4,021 10 3,768 5 4,012 7 3,972
	3,712 5 3,717 4,009 12 4,021 3,758 10 3,768 4,007 5 4,012	3,712 4,009 3,758 4,007 3,965

ELECTORAL DISTRICT	ELECTORAL LIST	VALID VOTES POLLED	REJECTED BALLOTS	TOTAL BALLOTS CAST	CANDIDATES DECLARED ELE AND THEIR PARTY AFFILIAT	
REGIONAL CORPORATION OF DIEGO MARTIN						
CHAGUARAMAS/POINT CUMANA GLENCOE/GOODWOOD/LA PUERTA COVIGNE/RICHPLAIN DIAMONDVALE BAGATELLE/BLUE BASIN ST. LUCIEN/CAMERON HILL MOKA/BOISSIERE NO. 2 MORNE COCO/ALYCE GLEN PETIT VALLEY/COCORITE BELLEVUE/BOISSIERE NO. 1	8,743 9,517 8,825 8,058 9,054 8,863 8,502 8,225 8,604 8,140	3,046 3,133 2,902 3,276 3,255 3,145 2,697 2,919 2,875 2,701	7 19 13 11 18 11 14 10 9 14	3,053 3,152 2,915 3,287 3,273 3,156 2,711 2,929 2,884 2,715	ENROY SLATER MICHAEL ALONZO KATHY ANN CHRISTOPHER GAIL DONNA LA TOUCHE JOSEPH LEWIS CATHERINE MENDEZ RICHARD MENDEZ ROBERT ERNEST BENOIT ROXANNE LONG KERN DEON SOLOMON	P.N.M.
REGIONAL CORPORATION OF SAN JUAN/LAVENTILLE						
MARACAS BAY/SANTA CRUZ/ LA FILLETTE	11,098	3,846	23	3,869	LYNDON LARA	P.N.M.
FEBEAU/BOURG MULATRESSE MORVANT CALEDONIA/UPPER MALICK ST. ANNS/CASCADE/MON REPOS WEST ST. BARBS/CHINAPOO BEETHAM/PICTON SUCCESS/TROU MACAQUE ARANGUEZ/WARNER VILLAGE BARATARIA PETIT BOURG/MOUNT LAMBERT/ CHAMPS FLEURS SAN JUAN EAST SAN JUAN WEST	9,924 9,658 9,789 10,892 10,161 10,548 9,973 11,217 10,286 10,545	3,329 3,024 3,177 3,281 2,570 2,733 2,970 5,045 4,307 4,180 4,371 3,753	15 19 12 14 13 9 7 24 7 9	3,344 3,043 3,189 3,295 2,583 2,742 2,977 5,069 4,314 4,189 4,490 3,764	ELDON COKER FRANZ LAMBKIN KWESI ANTOINE SHERWYN DEXTER JONES JASON C. ALEXANDER AKIN AUDAIN ADANNA S. GRIFFITH-GORDON SHELDON HEMRAJ JAGESSAR PERNELL TROY BRUNO BRITT CARMINO RAPHAEL ADOLPHUS JOHN JODI JOHNSON	P.N.M. P.N.M. P.N.M. P.N.M. P.N.M. P.N.M. P.N.M. P.N.M. U.N.C. P.N.M. P.N.M.
SUB-TOTALS	134,576	46,586	282	46,868		

ELECTORAL DISTRICT	ELECTORAL LIST	VALID VOTES POLLED	REJECTED BALLOTS	TOTAL BALLOTS CAST	CANDIDATES DECLARED ELE AND THEIR PARTY AFFILIAT	
REGIONAL CORPORATION OF TUNAPUNA/PIARCO						
MARACAS/SANTA MAGARITA AUZONVILLE/TUNAPUNA CUREPE/PASEA CAURA/PARADISE/TACARIGUA MACOYA/TRINCITY FIVE RIVERS/LOPINOT BON AIR/AROUCA/CANE FARM VALSAYN/ST. JOSEPH KELLY VILLAGE/WARRENVILLE ST. AUGUSTINE SOUTH/PIARCO/ST. HELENA MAUSICA/MALONEY LA FLORISSANTE/CLEAVER D'ABADIE/CARAPO BLANCHISSEUSE/SANTA ROSA WALLERFIELD/LA HORQUETTA	11,288 11,187 10,395 10,503 10,791 11,722 11,445 10,426 10,480 10,859 11,474 11,858 12,091 11,893 11,928	5,026 5,121 4,553 5,132 5,401 5,374 5,090 5,086 4,898 5,235 4,833 4,912 4,753 4,289 4,447	25 22 7 11 16 14 13 14 13 15 18 15 12 13 9	5,051 5,143 4,560 5,143 5,417 5,388 5,103 5,100 4,911 5,250 4,851 4,927 4,765 4,302 4,456	MARTIN SEAN GONZALES ESMOND IRVING FORDE ANITA SEERAM AARON THOMAS JOEL ERROL WARRICK TOVA LIN BARTHOLOMEW PAUL JASON LEACOCK MARCIA ANGELA CHAN PAK RENEERA CHAN ISHWAR MUTTOO STEVEN SAM JUDY BETTY-ANN GARNER DEREK ANTHONY LA GUERRE HYACINTH JOHNSON KWASI ROBINSON	P.N.M. P.N.M. C.O.P P.N.M. P.N.M. P.N.M. P.N.M. P.N.M. P.N.M. I.L.P C.O.P P.N.M. P.N.M. P.N.M. P.N.M. P.N.M. P.N.M.
REGIONAL CORPORATION OF SANGRE GRANDE TOCO/FISHING POND VALENCIA MANZANILLA SANGRE GRANDE SOUTH VEGA DE OROPOUCHE SANGRE GRANDE NORTHWEST SANGRE GRANDE NORTHEAST CUMUTO/TAMANA SUB-TOTALS	6,530 7,581 6,177 6,863 6,544 6,510 7,333 7,197	2,377 2,930 3,147 3,353 3,054 2,897 3,280 3,564	6 67 16 15 12 10 7 11	2,383 2,997 3,163 3,368 3,066 2,907 3,287 3,575	MARTIN RONDON SIMONE TURNYKA GILL BHARATH BARRY LOCHAN PATRICIA DEBBIE ANN HARRIS RAVI LAKHAN ALICIA THOMAS LORRAINE HEATH RAJCOOMAR BHAGALOO	P.N.M. P.N.M. P.N.M. U.N.C U.N.C P.N.M. P.N.M. U.N.C

ELECTORAL DISTRICT	ELECTORAL LIST	VALID VOTES POLLED	REJECTED BALLOTS	TOTAL BALLOTS CAST	CANDIDATES DECLARED ELECTED AND THEIR PARTY AFFILIATION	
REGIONAL CORPORATION OF MAYARO/RIO CLARO		4				
BICHE/CHARUMA RIO CLARO SOUTH/CAT'S HILL RIO CLARO NORTH COCAL/MAFEKING ECCLESVILLE MAYARO/GUAYAGUAYARE SUB-TOTALS	4,500 4,969 4,341 4,865 5,129 4,862 28,666	2,710 2,522 2,406 2,327 2,833 2,422	14 18 17 10 10 17	2,724 2,540 2,423 2,337 2,843 2,439	GLEN RAM RAMKISSOON NAGASSAR HAZARIE RAMDEEN BRINSLEY MAHARAJ SHAFFIK MOHAMMED KYRON FABIAN ONIQUE JAMES	U.N.C. U.N.C. U.N.C. P.N.M U.N.C. P.N.M
REGIONAL CORPORATION OF COUVA/TABAQUITE/TALPARO FREEPORT/CHICKLAND BALMAIN/CALCUTTA NO. 2 ST. MARY'S/CARLSEN FIELD CARLI BAY/CALCUTTA NO. 3/MC BEAN PERSEVERANCE/WATERLOO CALIFORNIA/POINT LISAS BRECHIN CASTLE/ESPERANZA CLAXTON BAY/POINTE-A-PIERRE CARATAL/TORTUGA GASPARILLO/BONNE AVENTURE LAS LOMAS/SAN RAFAEL LONGDENVILLE/TALPARO PIPARO/SAN PEDRO/TABAQUITE	9,898 11,090 9,744 11,208 9,831 10,295 10,467 10,876 9,913 9,623 9,763 10,756 9,863	5,022 5,259 4,249 5,811 4,923 5,151 5,038 5,416 4,546 4,707 4,147 4,638 4,595	17 7 17 11 12 10 20 15 13 19 10 6	5,039 5,266 4,266 5,822 4,935 5,161 5,058 5,431 4,559 4,726 4,157 4,644 4,603	ANIL BALIRAM ARELENE SOLOMON-RAMESAR SANDRA RAMSINGH-ABDOOL ALLAN SEEPERSAD DUBRAJ PERSAD ALIF RODNEY MOHAMMED GANGARAM GOPAUL SHAZEEDA N KHAN-MOHAMMED SURESH POORAN MAHARAJ SAFRAZ NAVEED ALI DHANRAJ SAROOP RYAN RAMPERSAD HENRY AWONG	U.N.C. U.N.C. U.N.C. U.N.C. P.N.M U.N.C. U.N.C. U.N.C. U.N.C. U.N.C. U.N.C
CAPARO/MAMORAL SUB-TOTALS	9,139 142,466	4,296 67,798	11 176	4,307 67,974	NEIL FRANCIS	U.N.C

ELECTORAL DISTRICT	ELECTORAL LIST	VALID VOTES POLLED	REJECTED BALLOTS	TOTAL BALLOTS CAST	CANDIDATES DECLARED ELE AND THEIR PARTY AFFILIAT	
REGIONAL CORPORATION OF PENAL/DEBE						
PALMISTE/HERMITAGE LA FORTUNE BRONTE DEBE EAST/L'ESPERANCE/UNION HALL DEBE WEST PENAL BARRACKPORE WEST ROCHARD/BARRACKPORE EAST QUINAM/MORNE DIABLO SUB-TOTALS	8,365 8,460 8,256 9,364 7,604 7,470 8,017 8,155 8,828	3,766 3,686 3,712 4,327 3,685 3,327 3,954 3,592 4,509	8 10 10 14 8 8 25 16 16	3,774 3,696 3,722 4,341 3,693 3,335 3,979 3,608 4,525	ROLAND HALL SHELDON LAL BRIAN N. JULIEN MARSHA JAIMUNGAL-JHAN VIJAY DEVANAND RAMPERSAD SHANTY BOODRAM PREMCHAND SOOKOO VISHNU RAMLAKHAN DIPTEE RAMNATH	U.N.C.
REGIONAL CORPORATION OF PRINCES TOWN						
REFORM/MANAHAMBRE BEN LOMOND/HARDBARGAIN/ WILLIAMSVILLE CORINTH/CEDAR HILL INVERNESS/PRINCES TOWN SOUTH NEW GRANT/TABLELAND HINDUSTAN/ST. MARY'S LENGUA/INDIAN WALK FIFTH COMPANY MORUGA ST. JULIEN/ PRINCES TOWN NORTH	7,902 8,611 7,991 7,686 7,993 8,216 7,710 7,793 7,909 7,224	3,431 3,644 3,438 3,266 3,466 4,188 3,728 3,876 4,176 3,184	12 8 18 7 24 23 23 7 17	3,443 3,652 3,456 3,273 3,490 4,211 3,751 3,883 4,193 3,191	RAMESH KARAPAN VASHTI SOOKHOO STEVE SHAWN PREMCHAND DERYCK DENZYL MATHURA GOWRIE NARINE ROOPNARINE NATALIA MENDEZ HANIFF SALAMAT RAFI MOHAMMED PHILLIP GONZALES LATCHMI NARINE RAMDHAN	U.N.C. U.N.C. U.N.C. U.N.C. P.N.M P.N.M U.N.C. U.N.C. U.N.C.
SUB-TOTALS	79,035	36,397	146	36,543		

ELECTORAL DISTRICT	ELECTORAL LIST	VALID VOTES POLLED	REJECTED BALLOTS	TOTAL BALLOTS CAST	CANDIDATES DECLARED ELECTED AND THEIR PARTY AFFILIATION		
REGIONAL CORPORATION OF SIPARIA							
AVOCAT/SAN FRANCIQUE NORTH SIPARIA EAST/SAN FRANCIQUE SOUTH SIPARIA WEST/FYZABAD OTAHEITE/ROUSILLAC BRIGHTON/VESSIGNY MON DESIR CEDROS ERIN PALO SECO SUB-TOTALS	8,151 8,385 7,286 8,708 7,889 7,137 6,994 7,723 8,122	3,871 4,272 3,771 4,354 3,315 3,810 3,665 3,124 3,563	19 16 7 15 15 10 13 8 7	3,890 4,288 3,778 4,369 3,330 3,820 3,678 3,132 3,570	RAJWANTEE BULLOCK LEO CHRISTIANI DOODNATH MAURICE ALEXANDER CHANARDAYE RAMADHARSINGH GERALD DEBESETTE DERYCK COLLIN BOWRIN RAMESH SEWNAL ARLENE RAMDEO CHRISTINE NEPTUNE	U.N.C. U.N.C. P.N.M. U.N.C. P.N.M. U.N.C. U.N.C. U.N.C. P.N.M. P.N.M.	
TOTALS	1,036,731	450,335	1,696	452,031			

ELECTORAL DISTRICT	NO. OF NAMES ON THE REVISED LIST OF ELECTORS	NO. OF NAMES ON THE LIST OF SPECIAL ELECTORS (Extracted from Revised List)
MUNICIPAL CORPORATION OF PORT OF SPAIN		
ST. JAMES WEST ST. JAMES EAST WOODBROOK NORTHERN PORT OF SPAIN BELMONT EAST BELMONT NORTH AND WEST SOUTHERN PORT OF SPAIN EAST DRY RIVER ST. ANNS RIVER SOUTH ST. ANNS RIVER CENTRAL ST. ANNS RIVER NORTH BELMONT SOUTH	3,390 3,069 3,374 3,297 3,289 3,324 3,314 2,942 3,330 3,311 2,928 3,064	25 8 15 40 62 31 33 31 34 48 45
SUB-TOTALS	38,632	419
MUNICIPAL CORPORATION OF SAN FERNANDO		
MARABELLA WEST MARABELLA EAST MARABELLA SOUTH/VISTABELLA PLEASANTVILLE COCOYEA/TAROUBA MON REPOS/NAVET SPRINGVALE/PARADISE LES EFFORTS WEST/LA ROMAIN LES EFFORTS EAST/CIPERO SUB-TOTALS	5,322 6,077 5,120 5,605 6,127 6,025 5,425 5,569 5,052	52 92 42 137 81 74 75 39 65
MUNICIPAL CORPORATION OF ARIMA		
CALVARY ARIMA NORTHEAST ARIMA WEST/O'MEARA ARIMA CENTRAL MALABAR NORTH MALABAR SOUTH TUMPUNA SUB-TOTALS	3,519 4,039 3,842 4,068 3,975 4,518 4,100	30 39 79 53 58 75 38

ELECTORAL DISTRICT	NO. OF NAMES ON THE REVISED LIST OF ELECTORS	NO. OF NAMES ON THE LIST OF SPECIAL ELECTORS (Extracted from Revised List)
MUNICIPAL CORPORATION OF POINT FORTIN		
TECHIER/GUAPO NEWLANDS / MAHAICA EGYPT CAP-DE-VILLE/FANNY VILLAGE HOLLYWOOD NEW VILLAGE SUB-TOTALS	2,840 2,761 3,057 2,607 2,597 2,640	52 47 64 107 46 56
MUNICIPAL CORPORATION OF CHAGUANAS		
FELICITY/ENDEAVOUR EDINBURGH/LONGDENVILLE MONTROSE CUNUPIA ENTERPRISE NORTH/ESMERALDA ENTERPRISE SOUTH CHARLIEVILLE MUNROE ROAD/CARONI SAVANNAH	7,528 9,114 7,870 7,630 8,537 7,946 7,714 7,612	73 148 38 54 84 97 99 51
REGIONAL CORPORATION OF DIEGO MARTIN		
CHAGUARAMAS/POINT CUMANA GLENCOE/GOODWOOD/LA PUERTA COVIGNE/RICHPLAIN DIAMONDVALE BAGATELLE/BLUE BASIN ST. LUCIEN/CAMERON HILL MOKA/BOISSIERE NO. 2 MORNE COCO/ALYCE GLEN PETIT VALLEY/COCORITE BELLEVUE/BOISSIERE NO. 1	8,743 9,517 8,825 8,058 9,054 8,863 8,502 8,225 8,604 8,140	109 59 90 39 101 55 59 87 65
SUB-TOTALS	86,531	727

ELECTORAL DISTRICT	NO. OF NAMES ON THE REVISED LIST OF ELECTORS	NO. OF NAMES ON THE LIST OF SPECIAL ELECTORS (Extracted from Revised List)
REGIONAL CORPORATION OF SAN JUAN/LAVENTILLE		
MARACAS BAY/SANTA CRUZ/ LA FILLETTE	11,098	100
FEBEAU/BOURG MULATRESSE	9,924	102
MORVANT	9,658	92
CALEDONIA/UPPER MALICK	9,789	78
ST. ANNS/CASCADE/MON REPOS WEST	10,892	86
ST. BARB'S/CHINAPOO	10,161	117
BEETHAM/PICTON	10,548	116
SUCCESS/TROU MACAQUE	9,973	140
ARANGUEZ/WARNER VILLAGE	11,217	73
BARATARIA	10,286	87
PETIT BOURG/MOUNT LAMBERT/	10,545	119
CHAMPS FLEURS	10.405	20
SAN JUAN EAST	10,195	99 144
SAN JUAN WEST	10,290	144
SUB-TOTALS	134,576	1,353
REGIONAL CORPORATION OF TUNAPUNA/PIARCO		
MARACAS/SANTA MAGARITA	11,288	92
AUZONVILLE/TUNAPUNA	11,187	136
CUREPE/PASEA	10,395	59
CAURA/PARADISE/TACARIGUA	10,503	78
MACOYA/TRINCITY	10,791	85
FIVE RIVERS/LOPINOT	11,722	143 179
BON AIR/AROUCA/CANE FARM	11,445 10,426	179 81
VALSAYN / ST. JOSEPH	10,480	59
KELLY VILLAGE/WARRENVILLE ST. AUGUSTINE SOUTH/PIARCO/ST. HELENA	10,450	53
MAUSICA/MALONEY	11,474	131
LA FLORISSANTE/CLEAVER	11,858	154
D'ABADIE/CARAPO	12,091	106
BLANCHISSEUSE/SANTA ROSA	11,893	120
WALLERFIELD/LA HORQUETTA	11,928	124
SUB-TOTALS	168,340	1,600

ELECTORAL DISTRICT	NO. OF NAMES ON THE REVISED LIST OF ELECTORS	NO. OF NAMES ON THE LIST OF SPECIAL ELECTORS (Extracted from Revised List)
REGIONAL CORPORATION OF SANGRE GRANDE		
TOCO/FISHING POND	6,530	107
VALENCIA	7,581	86
MANZANILLA	6,177	122
SANGRE GRANDE SOUTH	6,863	105
VEGA DE OROPOUCHE	6,544	95
SANGRE GRANDE NORTHWEST	6,510	56
SANGRE GRANDE NORTHEAST	7,333	122
CUMUTO/TAMANA	7,197	78
SUB-TOTALS	54,735	771
REGIONAL CORPORATION OF MAYARO/RIO CLARO		
BICHE/CHARUMA	4,500	61
RIO CLARO SOUTH/CAT'S HILL	4,969	79
RIO CLARO NORTH	4,341	80
COCAL/MAFEKING	4,865	97
ECCLESVILLE	5,129	75
MAYARO/GUAYAGUAYARE	4,862	78
SUB-TOTALS	28,666	470
REGIONAL CORPORATION OF COUVA/TABAQUITE/TALPARO		
FREEPORT/CHICKLAND	9,898	78
BALMAIN/CALCUTTA NO. 2	11,090	118
ST. MARY'S/CARLSEN FIELD	9,744	114
CARLI BAY/CALCUTTA NO. 3/MC BEAN	11,208	125
PERSEVERANCE/WATERLOO	9,831	89
CALIFORNIA/POINT LISAS	10,295	143
BRECHIN/ESPERANZA	10,467	98
CLAXTON BAY/POINTE-A-PIERRE	10,876	141
CARATAL/TORTUGA	9,913	100
GASPARILLO/BONNE AVENTURE	9,623	111
LAS LOMAS/SAN RAFAEL	9,763	59 07
LONGDENVILLE/TALPARO	10,756	97
PIPARO/SAN PEDRO/TABAQUITE	9,863	121 70
CAPARO/MAMORAL	9,139	-
SUB-TOTALS	142,466	1,464

REGIONAL CORPORATION OF PENAL/DEBE PALMISTE/HERMITAGE LA FORTUNE BRONTE DEBE EAST/L'ESPERANCE/UNION HALL DEBE WEST PENAL BARRACKPORE WEST ROCHARD/BARRACKPORE EAST QUINAM/MORNE DIABLO SUB-TOTALS 7 REGIONAL CORPORATION OF PRINCES TOWN REFORM/MANAHAMBRE BEN LOMOND/HARDBARGAIN/ WILLIAMSVILLE CORINTH/CEDAR HILL INVERNESS/PRINCES TOWN SOUTH NEW GRANT/TABLELAND HINDUSTAN/ST. MARY'S LENGUA/INDIAN WALK FIFTH COMPANY MORUGA ST. JULIEN/PRINCES TOWN NORTH SUB-TOTALS 7 REGIONAL CORPORATION OF SIPARIA	T OF ELECTORS LIST OF	71 71 71 98 149 118 60 107 81 101 856
PENAL/DEBE PALMISTE/HERMITAGE LA FORTUNE BRONTE DEBE EAST/L'ESPERANCE/UNION HALL DEBE WEST PENAL BARRACKPORE WEST ROCHARD/BARRACKPORE EAST QUINAM/MORNE DIABLO SUB-TOTALS 7 REGIONAL CORPORATION OF PRINCES TOWN REFORM/MANAHAMBRE BEN LOMOND/HARDBARGAIN/ WILLIAMSVILLE CORINTH/CEDAR HILL INVERNESS/PRINCES TOWN SOUTH NEW GRANT/TABLELAND HINDUSTAN/ST. MARY'S LENGUA/INDIAN WALK FIFTH COMPANY MORUGA ST. JULIEN/PRINCES TOWN NORTH SUB-TOTALS 7 REGIONAL CORPORATION OF SIPARIA	,460 ,256 ,364 ,604 ,470 ,017 ,155 ,828 ,519	71 98 149 118 60 107 81 101 856 79 112 77 108 83
LA FORTUNE BRONTE DEBE EAST/L'ESPERANCE/UNION HALL DEBE WEST PENAL BARRACKPORE WEST ROCHARD/BARRACKPORE EAST QUINAM/MORNE DIABLO SUB-TOTALS 7 REGIONAL CORPORATION OF PRINCES TOWN REFORM/MANAHAMBRE BEN LOMOND/HARDBARGAIN/ WILLIAMSVILLE CORINTH/CEDAR HILL INVERNESS/PRINCES TOWN SOUTH NEW GRANT/TABLELAND HINDUSTAN/ST. MARY'S LENGUA/INDIAN WALK FIFTH COMPANY MORUGA ST. JULIEN/PRINCES TOWN NORTH SUB-TOTALS 7 REGIONAL CORPORATION OF SIPARIA	,460 ,256 ,364 ,604 ,470 ,017 ,155 ,828 ,519	71 98 149 118 60 107 81 101 856 79 112 77 108 83
LA FORTUNE BRONTE DEBE EAST/L'ESPERANCE/UNION HALL DEBE WEST PENAL BARRACKPORE WEST ROCHARD/BARRACKPORE EAST QUINAM/MORNE DIABLO SUB-TOTALS 7 REGIONAL CORPORATION OF PRINCES TOWN REFORM/MANAHAMBRE BEN LOMOND/HARDBARGAIN/ WILLIAMSVILLE CORINTH/CEDAR HILL INVERNESS/PRINCES TOWN SOUTH NEW GRANT/TABLELAND HINDUSTAN/ST. MARY'S LENGUA/INDIAN WALK FIFTH COMPANY MORUGA ST. JULIEN/PRINCES TOWN NORTH SUB-TOTALS 7 REGIONAL CORPORATION OF SIPARIA	,460 ,256 ,364 ,604 ,470 ,017 ,155 ,828 ,519	71 98 149 118 60 107 81 101 856 79 112 77 108 83
BRONTE DEBE EAST/L'ESPERANCE/UNION HALL DEBE WEST PENAL BARRACKPORE WEST ROCHARD/BARRACKPORE EAST QUINAM/MORNE DIABLO SUB-TOTALS 7 REGIONAL CORPORATION OF PRINCES TOWN REFORM/MANAHAMBRE BEN LOMOND/HARDBARGAIN/ WILLIAMSVILLE CORINTH/CEDAR HILL INVERNESS/PRINCES TOWN SOUTH NEW GRANT/TABLELAND HINDUSTAN/ST. MARY'S LENGUA/INDIAN WALK FIFTH COMPANY MORUGA ST. JULIEN/PRINCES TOWN NORTH SUB-TOTALS 7 REGIONAL CORPORATION OF SIPARIA	,256 ,364 ,604 ,470 ,017 ,155 ,828 1,519 ,902 ,611	149 118 60 107 81 101 856 79 112 77 108 83
DEBE EAST/L'ESPERANCE/UNION HALL DEBE WEST PENAL BARRACKPORE WEST ROCHARD/BARRACKPORE EAST QUINAM/MORNE DIABLO SUB-TOTALS REGIONAL CORPORATION OF PRINCES TOWN REFORM/MANAHAMBRE BEN LOMOND/HARDBARGAIN/ WILLIAMSVILLE CORINTH/CEDAR HILL INVERNESS/PRINCES TOWN SOUTH NEW GRANT/TABLELAND HINDUSTAN/ST. MARY'S LENGUA/INDIAN WALK FIFTH COMPANY MORUGA ST. JULIEN/PRINCES TOWN NORTH SUB-TOTALS 7 REGIONAL CORPORATION OF SIPARIA	,364 ,604 ,470 ,017 ,155 ,828 4,519 ,902 ,611 ,991 ,686	118 60 107 81 101 856 79 112 77 108 83
DEBE WEST PENAL BARRACKPORE WEST ROCHARD/BARRACKPORE EAST QUINAM/MORNE DIABLO SUB-TOTALS REGIONAL CORPORATION OF PRINCES TOWN REFORM/MANAHAMBRE BEN LOMOND/HARDBARGAIN/ WILLIAMSVILLE CORINTH/CEDAR HILL INVERNESS/PRINCES TOWN SOUTH NEW GRANT/TABLELAND HINDUSTAN/ST. MARY'S LENGUA/INDIAN WALK FIFTH COMPANY MORUGA ST. JULIEN/PRINCES TOWN NORTH SUB-TOTALS 7 REGIONAL CORPORATION OF SIPARIA	,604 ,470 ,017 ,155 ,828 4,519 ,902 ,611 ,991 ,686	60 107 81 101 856 79 112 77 108 83
BARRACKPORE WEST ROCHARD/BARRACKPORE EAST QUINAM/MORNE DIABLO SUB-TOTALS 7 REGIONAL CORPORATION OF PRINCES TOWN REFORM/MANAHAMBRE BEN LOMOND/HARDBARGAIN/ WILLIAMSVILLE CORINTH/CEDAR HILL INVERNESS/PRINCES TOWN SOUTH NEW GRANT/TABLELAND HINDUSTAN/ST. MARY'S LENGUA/INDIAN WALK FIFTH COMPANY MORUGA ST. JULIEN/PRINCES TOWN NORTH SUB-TOTALS 7 REGIONAL CORPORATION OF SIPARIA	,017 ,155 ,828 ,519 ,902 ,611 ,991 ,686	107 81 101 856 79 112 77 108 83
ROCHARD/BARRACKPORE EAST QUINAM/MORNE DIABLO SUB-TOTALS 7 REGIONAL CORPORATION OF PRINCES TOWN REFORM/MANAHAMBRE BEN LOMOND/HARDBARGAIN/ WILLIAMSVILLE CORINTH/CEDAR HILL INVERNESS/PRINCES TOWN SOUTH NEW GRANT/TABLELAND HINDUSTAN/ST. MARY'S LENGUA/INDIAN WALK FIFTH COMPANY MORUGA ST. JULIEN/PRINCES TOWN NORTH SUB-TOTALS 7 REGIONAL CORPORATION OF SIPARIA	,155 ,828 ,519 ,902 ,611 ,991 ,686	81 101 856 79 112 77 108 83
QUINAM/MORNE DIABLO SUB-TOTALS REGIONAL CORPORATION OF PRINCES TOWN REFORM/MANAHAMBRE BEN LOMOND/HARDBARGAIN/ WILLIAMSVILLE CORINTH/CEDAR HILL INVERNESS/PRINCES TOWN SOUTH NEW GRANT/TABLELAND HINDUSTAN/ST. MARY'S LENGUA/INDIAN WALK FIFTH COMPANY MORUGA ST. JULIEN/PRINCES TOWN NORTH SUB-TOTALS 7 REGIONAL CORPORATION OF SIPARIA	,828 1,519 ,902 ,611 ,991 ,686	79 112 77 108 83
REGIONAL CORPORATION OF PRINCES TOWN REFORM/MANAHAMBRE BEN LOMOND/HARDBARGAIN/ WILLIAMSVILLE CORINTH/CEDAR HILL INVERNESS/PRINCES TOWN SOUTH NEW GRANT/TABLELAND HINDUSTAN/ST. MARY'S LENGUA/INDIAN WALK FIFTH COMPANY MORUGA ST. JULIEN/PRINCES TOWN NORTH SUB-TOTALS REGIONAL CORPORATION OF SIPARIA	,902 ,611 ,991 ,686	79 112 77 108 83
REGIONAL CORPORATION OF PRINCES TOWN REFORM/MANAHAMBRE BEN LOMOND/HARDBARGAIN/ WILLIAMSVILLE CORINTH/CEDAR HILL INVERNESS/PRINCES TOWN SOUTH NEW GRANT/TABLELAND HINDUSTAN/ST. MARY'S LENGUA/INDIAN WALK FIFTH COMPANY MORUGA ST. JULIEN/PRINCES TOWN NORTH SUB-TOTALS 7 REGIONAL CORPORATION OF SIPARIA	,902 ,611 ,991 ,686	79 112 77 108 83
PRINCES TOWN REFORM/MANAHAMBRE BEN LOMOND/HARDBARGAIN/ WILLIAMSVILLE CORINTH/CEDAR HILL INVERNESS/PRINCES TOWN SOUTH NEW GRANT/TABLELAND HINDUSTAN/ST. MARY'S LENGUA/INDIAN WALK FIFTH COMPANY MORUGA ST. JULIEN/PRINCES TOWN NORTH SUB-TOTALS 7 REGIONAL CORPORATION OF SIPARIA	.611 .991 .686	112 77 108 83
BEN LOMOND/HARDBARGAIN/ WILLIAMSVILLE CORINTH/CEDAR HILL INVERNESS/PRINCES TOWN SOUTH NEW GRANT/TABLELAND HINDUSTAN/ST. MARY'S LENGUA/INDIAN WALK FIFTH COMPANY MORUGA ST. JULIEN/PRINCES TOWN NORTH SUB-TOTALS 7 REGIONAL CORPORATION OF SIPARIA	.611 .991 .686	112 77 108 83
BEN LOMOND/HARDBARGAIN/ WILLIAMSVILLE CORINTH/CEDAR HILL INVERNESS/PRINCES TOWN SOUTH NEW GRANT/TABLELAND HINDUSTAN/ST. MARY'S LENGUA/INDIAN WALK FIFTH COMPANY MORUGA ST. JULIEN/PRINCES TOWN NORTH SUB-TOTALS 7 REGIONAL CORPORATION OF SIPARIA	.611 .991 .686	112 77 108 83
WILLIAMSVILLE CORINTH/CEDAR HILL INVERNESS/PRINCES TOWN SOUTH NEW GRANT/TABLELAND HINDUSTAN/ST. MARY'S LENGUA/INDIAN WALK FIFTH COMPANY MORUGA ST. JULIEN/PRINCES TOWN NORTH SUB-TOTALS 7 REGIONAL CORPORATION OF SIPARIA	.991 686	77 108 83
CORINTH/CEDAR HILL INVERNESS/PRINCES TOWN SOUTH NEW GRANT/TABLELAND HINDUSTAN/ST. MARY'S LENGUA/INDIAN WALK FIFTH COMPANY MORUGA ST. JULIEN/PRINCES TOWN NORTH SUB-TOTALS 7 REGIONAL CORPORATION OF SIPARIA	686	108 83
INVERNESS/PRINCES TOWN SOUTH NEW GRANT/TABLELAND HINDUSTAN/ST. MARY'S LENGUA/INDIAN WALK FIFTH COMPANY MORUGA ST. JULIEN/PRINCES TOWN NORTH SUB-TOTALS 7 REGIONAL CORPORATION OF SIPARIA	686	108 83
NEW GRANT/TABLELAND HINDUSTAN/ST. MARY'S LENGUA/INDIAN WALK FIFTH COMPANY MORUGA ST. JULIEN/PRINCES TOWN NORTH SUB-TOTALS REGIONAL CORPORATION OF SIPARIA		83
HINDUSTAN/ST. MARY'S LENGUA/INDIAN WALK FIFTH COMPANY MORUGA ST. JULIEN/PRINCES TOWN NORTH SUB-TOTALS REGIONAL CORPORATION OF SIPARIA		
LENGUA/INDIAN WALK FIFTH COMPANY MORUGA ST. JULIEN/PRINCES TOWN NORTH SUB-TOTALS REGIONAL CORPORATION OF SIPARIA	216	107
FIFTH COMPANY MORUGA ST. JULIEN/PRINCES TOWN NORTH SUB-TOTALS REGIONAL CORPORATION OF SIPARIA	710	134
MORUGA ST. JULIEN/PRINCES TOWN NORTH SUB-TOTALS REGIONAL CORPORATION OF SIPARIA	793	91
ST. JULIEN/PRINCES TOWN NORTH SUB-TOTALS REGIONAL CORPORATION OF SIPARIA	909	85
REGIONAL CORPORATION OF SIPARIA	224	104
SIPARIA	,035	980
AVOCAT/SAN FRANCIQUE NORTH		
I AVOCATION FRANCIQUE NORTH	151	93
	385	155
	286	120
	708	95
	889	124
	137	103
	994	107
	723	123
PALO SECO 8		121
SUB-TOTALS 7	122	
TOTALS 1,0	,395	1,041

ELECTORAL DISTRICT	ELECTORATE	TOTAL NUMBER	REJECTED BALLOTS	VALID VOTES	PERCENTAGE OF								DISTRIE	BUTION C	F VOTE	S CAST							
		OF		POLLED	VOTES CAST	P.N	.М.	U.N	.C.	C.C	.P.	I.L.	.Р.	M.S	J.	SEE	RS	N.J.	A.C.	N.N	I.V.	IN	D.
		VOTES CAST			AS AGAINST THE ELECTORATE	NO. OF VOTES	%	NO. OF VOTES	%	NO. OF VOTES	%	NO. OF VOTES	%	NO. OF VOTES	%	NO. OF VOTES	%	NO. OF VOTES	%	NO. OF VOTES	%	NO. OF VOTES	%
MUNICIPAL CORPORATION OF PORT OF SPAIN																							
ST. JAMES WEST ST. JAMES EAST WOODBROOK NORTHERN PORT OF SPAIN BELMONT EAST BELMONT NORTH AND WEST SOUTHERN PORT OF SPAIN EAST DRY RIVER ST. ANN'S RIVER SOUTH ST. ANN'S RIVER CENTRAL ST. ANN'S RIVER NORTH BELMONT SOUTH	3,390 3,069 3,374 3,297 3,289 3,324 3,314 2,942 3,330 3,311 2,928 3,064	1,147 1,010 1,295 1,055 1,149 1,139 1,094 961 947 885 923 1,018	11 14 3 8 1 3 3 9 2 9 5 7	1,136 996 1,292 1,047 1,148 1,136 1,091 952 945 876 918 1,011	33.83 32.91 38.38 32.00 34.93 34.27 33.01 32.66 28.44 26.73 31.52 33.22	819 687 708 904 973 899 731 708 651 740 807 790	72.10 68.98 54.80 86.34 84.76 79.14 67.00 74.37 68.89 84.47 87.91 78.14			317 309 408 143 34 105 174 144 81 66	27.90 31.02 31.58 13.66 2.96 9.24 15.95 15.13 8.57 7.53 10.48	176 121 132 186 213 111 115	13.62 10.54 11.62 17.05 22.54 12.09 11.37 8.40					20 100 70	1.74 10.50 7.99				
MUNICIPAL CORPORATION OF SAN FERNANDO																							
MARABELLA WEST MARABELLA EAST MARABELLA SOUTH/VISTABELLA PLEASANTVILLE COCOYEA/TAROUBA MON REPOS/NAVET SPRINGVALE/PARADISE LES EFFORTS WEST/LA ROMAIN LES EFFORTS EAST/CIPERO SUB-TOTALS	5,322 6,077 5,120 5,605 6,127 6,025 5,425 5,569 5,052	2,422 3,032 2,216 2,683 2,983 2,547 2,552 2,559 2,261	17 9 7 4 5 9 11 6 8	2,405 3,023 2,209 2,679 2,978 2,538 2,541 2,590 2,253	45.51 49.89 43.28 47.87 48.69 42.27 47.04 46.62 44.75	1,229 1,396 1,046 2,241 1,485 2,124 1,543 1,017 1,199	51.10 46.18 47.35 83.65 49.87 83.69 60.72 39.27 53.22			634 1,138 649 232 1,110 414 542 1,055 668	26.36 37.64 29.38 8.66 37.27 16.31 21.33 40.73 29.65	473 489 514 206 383 456 518 386	19.67 16.18 23.27 7.69 12.86 17.95 20.00 17.13							69 69	2.87		
MUNICIPAL CORPORATION OF	00,022	20,202		20,210	40.20	10,200	07.120			0,112	21.110	0,120	14.70							- "	0.00		
ARIMA CALVARY ARIMA NORTHEAST ARIMA WEST/O'MEARA ARIMA CENTRAL MALABAR NORTH MALABAR SOUTH TUMPUNA SUB-TOTALS	3,519 4,039 3,842 4,068 3,975 4,518 4,100	1,481 1,738 1,621 1,782 1,782 1,780 2,264 1,708	7 5 3 5 6 10 4	1,474 1,733 1,618 1,777 1,774 2,254 1,704	42.09 43.03 42.19 43.81 44.78 50.11 41.66	822 886 876 898 1034 1676 888 7,080	55.77 51.13 54.14 50.53 58.29 74.36 52.11 57.40			246 473 315 447 405 215 311 2,412	16.69 27.29 19.47 25.15 22.83 9.54 18.25	406 374 427 397 335 339 453	27.54 21.58 26.39 22.34 18.88 15.04 26.58	35 24 52 111	1.97 1.06 3.05 0.90								

ELECTORAL DISTRICT	ELECTORATE	TOTAL NUMBER	REJECTED BALLOTS	VALID VOTES	PERCENTAGE OF								DISTRIE	BUTION C	F VOTE	S CAST							
		OF	BALLOTO	POLLED	VOTES CAST	P.N	.м.	U.N	.C.	C.0).P.	I.L.	.P.	M.S	.J.	SEE	RS	N.J.	A.C.	N.N	1.V.	IN	D.
		VOTES CAST			AS AGAINST THE ELECTORATE	NO. OF VOTES	%	NO. OF VOTES	%	NO. OF VOTES	%	NO. OF VOTES	%	NO. OF VOTES	%	NO. OF VOTES	%	NO. OF VOTES	%	NO. OF VOTES	%	NO. OF VOTES	%
MUNICIPAL CORPORATION OF POINT FORTIN																							
TECHIER /GUAPO NEWLANDS/ MAHAICA EGYPT CAP-DE-VILLE/FANNY VILLAGE HOLLYWOOD NEW VILLAGE SUB-TOTALS	2,840 2,761 3,057 2,607 2,597 2,640	1,246 1,170 1,345 1,301 1,129 1,148 7,339	14 8 5 3 3 9	1,232 1,162 1,340 1,298 1,126 1,139 7,297	43.87 42.38 44.00 49.90 43.47 43.48	884 786 845 739 731 656	71.75 67.64 63.06 56.93 64.92 57.59					226 221 369 252 261 393	18.34 19.02 27.54 19.41 23.18 34.50 23.60	44 77 79 48 37	3.57 6.63 5.90 3.70 3.29			78 78 47 259 97 90	6.33 6.71 3.51 19.95 8.61 7.90				
MUNICIPAL CORPORATION OF CHAGUANAS FELICITY/ENDEAVOUR EDINBURGHI/LONGDENVILLE MONTROSE CUNUPIA ENTERPRISE NORTH/ESMERALDA ENTERPRISE SOUTH CHARLIEVILLE MUNROE ROAD/CARONI SAVANNAH SUB-TOTALS	7,528 9,114 7,870 7,630 8,537 7,946 7,714 7,612	4,133 4,382 3,991 3,717 4,021 3,768 4,012 3,972 31,996	6 6 10 5 12 10 5 7	4,127 4,376 3,981 3,712 4,009 3,758 4,084 3,965 31,935	54.90 48.08 50.71 48.72 47.10 47.42 52.01 52.18	338 2,237 1,192 825 2,004 1,953 384 70 9,003	8.19 51.12 29.94 22.23 49.99 51.97 9.40 1.77 28.19	1,906 720 1,430 1,680 990 789 1,668 1,657	46.18 16.45 35.92 45.26 24.69 21.00 40.84 41.79 33.94			1,883 1,372 1,359 1,207 1,015 1,016 1,955 2,161	45.63 31.35 34.14 32.52 25.32 27.04 47.87 54.50 37.48	47 47	1.07							77 77	1.94
REGIONAL CORPORATION OF DIEGO MARTIN CHAGUARAMAS/POINT CUMANA GLENCOE/GOODWOOD/LA PUERTA COVIGNE/RICHPLAIN DIAMONDVALE BAGATELLE/BLUE BASIN ST. LUCIEN/CAMERON HILL MOKA/BOISSIERE NO. 2 MORNE COCO/ALYCE GLEN PETIT VALLEY/COCORITE BELLEVUE/BOISSIERE NO. 1 SUB-TOTALS	8,743 9,517 8,825 8,058 9,054 8,863 8,502 8,225 8,604 8,140	3,053 3,152 2,915 3,273 3,273 3,156 2,711 2,929 2,884 2,715	7 19 13 11 18 11 14 10 9 14	3,046 3,133 2,902 3,276 3,255 3,145 2,697 2,919 2,875 2,701	34.92 33.12 33.03 40.79 36.15 35.61 31.89 35.61 33.52 33.35	2255 1842 2130 2317 2026 1990 1604 1972 1886 1952	74.03 58.79 73.40 70.73 62.24 63.28 59.47 67.56 65.60 72.27			189 733 215 398 617 399 483 447 321 327	6.20 23.40 7.41 12.15 18.96 12.69 17.91 15.31 11.17 12.11	373 558 557 561 612 756 610 500 668 422	12.25 17.81 19.19 17.12 18.80 24.04 22.62 17.13 23.23 15.62	42	1.38	15	0.49			82	2.69	90	2.95

		OF VOTES CAST	BALLOTS	VOTES POLLED	OF VOTES CAST AS AGAINST	P.N.																	
		1400 ACT 10					M.	U.N	.C.	C.C	.P.	I.L.	P.	M.S	.J.	SEE	RS	N.J.	A.C.	N.N	I.V.	IN	D.
DECIONAL CORPORATION OF					THE ELECTORATE	NO. OF VOTES	%	NO. OF VOTES	%	NO. OF VOTES	%	NO. OF VOTES	%	NO. OF VOTES	%	NO. OF VOTES	%	NO. OF VOTES	%	NO. OF VOTES	%	NO. OF VOTES	%
REGIONAL CORPORATION OF SAN JUAN/LAVENTILLE																							
MARACAS BAY/SANTA CRUZ/	11,098	3,869	23	3,846	34.86	2525	65.65	673	17.50	648	16.85												
LA FILLETTE FEBEAU/BOURG MULATRESSE	9,924	3,344	15	3,329	33.70	2134	64.10	190	5.71			1,005	30.19										1
MORVANT	9,658	3,043	19	3,024	31.51	2,352	77.78	112	3.70			560	18.52										1
CALEDONIA/UPPER MALICK	9,789	3,189	12	3,177	32.58	2,257	71.04	345	10.86			575	18.10										1
ST. ANNS/CASCADE/MON REPOS WEST	10,892	3,295	14	3,281	30.25	2,281	69.52	255	7.77			745	22.71										1
ST. BARBS/CHINAPOO	10,161	2,583	13	2,570	25.42	2,139	83.23	112	4.36			319	12.41										1
BEETHAM/PICTON	10,548	2,742	9	2,733	26.00	2,044	74.79	122	4.46			567	20.75										1
SUCCESS/TROU MACAQUE	9,973	2,977	7	2,970	29.85	2,459	82.79	80	2.69			431	14.51										1
ARANGUEZ/WARNER VILLAGE	11,217	5,069	24	5,045	45.19	808	16.02	3,048	60.42			1,189	23.57										ı
BARATARIA	10,286	4,314	7	4,307	41.94	2,130	49.45	1,406	32.64			771	17.90										ı
PETIT BOURG/MOUNT LAMBERT/	10,545	4,189	9	4,180	39.72	2,864	68.52	454	10.86			801	19.16	61	1.46								ı
CHAMPS FLEURS	40.405	4400	440	4 274	44.04	4 004	27.00	4.040	20.07			4404	25.04							1			1
SAN JUAN EAST SAN JUAN WEST	10,195 10,290	4,490 3,764	119 11	4,371 3,753	44.04 36.58	1,621 2,502	37.09 66.67	1,616 541	36.97 14.42			1,134 710	25.94 18.92										1
SAN JUAN WEST	10,290	3,764	"	3,753	36.56	2,302	00.07	341	14.42			710	10.52										i
SUB-TOTALS	134,576	46,868	282	46,586	34.83	28,116	60.35	8,954	19.22	648	1.39	8,807	18.90	61	0.13								
REGIONAL CORPORATION OF TUNAPUNA/PIARCO																			-				
MARACAS/SANTA MAGARITA	11,288	5,051	25	5,026	44.75	2,860	56.90			855	17.01	1,193	23.74	118	2.35								
AUZONVILLE / TUNAPUNA	11,187	5,143	22	5,121	45.97	3,516	68.66			743	14.51	862	16.83										
CUREPE/PASEA	10,395	4,560	7	4,553	43.87	1,236	27.15			1,832	40.24	1,485	32.62										ı
CAURA/PARADISE/TACARIGUA	10,503	5,143	11	5,132	48.97	2,278	44.39			1,731	33.73	1,071	20.87									52	1.0
MACOYA/TRINCITY	10,791	5,417	16	5,401	50.20	3,107	57.53			1,305	24.16	878	16.26	111	3.57								1
FIVE RIVERS/LOPINOT	11,722	5,388	14	5,374	45.96	2,575	47.92			1,142	21.25	1,657	30.83										1
BON AIR/AROUCA/CANE FARM	11,445	5,103	13	5,090	44.59	3,822	75.09			464	9.12	804	15.80										ı
VALSAYN /ST. JOSEPH	10,426	5,100	14	5,086	48.92	1,912	37.59			1,756	34.53	1,418	27.88										1
KELLY VILLAGE/WARRENVILLE	10,480	4,911	13	4,898	46.86	421	8.60			2,223	45.39	2,254	46.02										1
ST.AUGUSTINE SOUTH/PIARCO/ ST. HELENA	10,859	5,250	15	5,235	48.35	446	8.52			2,840	54.25	1,949	37.23										
MAUSICA/MALONEY	11,474	4,851	18	4,833	42.28	3,701	76.58			358	7.41	774	16.01							l			ı
LA FLORISSANTE/CLEAVER	11,858	4,927	15	4,912	41.55	3,161	64.35			717	14.60	1,034	21.05										1
D'ABADIE/CARAPO	12,091	4,765	12	4,753	39.41	2,831	59.56			807	16.98	1,115	23.46										1
BLANCHISSEUSE/SANTA ROSA	11,893	4,302	13	4,289	36.17	2,690	62.72			556	12.96	1,043	24.32										1
WALLERFIELD/LA HORQUETTA	11,928	4,456	9	4,447	37.36	3,232	72.68			411	9.24	804	18.08										
SUB-TOTALS	168,340	74,367	217	74,150	44.18	37,788	50.96			17,740	23.92	18,341	24.73	229	0.31							52	0.0

ELECTORAL DISTRICT	ELECTORATE	TOTAL NUMBER	REJECTED BALLOTS	VALID VOTES	PERCENTAGE OF								DISTRIE	BUTION O	F VOTE	S CAST							
		OF	BALLOTS	POLLED	VOTES CAST	P.N	.м.	U.N	.C.	C.0	.P.	I.L	.P.	M.S	J.	SEE	RS	N.J.	A.C.	N.N	I.V.	IN	D.
-		VOTES CAST			AS AGAINST THE ELECTORATE	NO. OF VOTES	%	NO. OF VOTES	%	NO. OF VOTES	%	NO. OF VOTES	%	NO. OF VOTES	%	NO. OF VOTES	%	NO. OF VOTES	%	NO. OF VOTES	%	NO. OF VOTES	%
REGIONAL CORPORATION OF SANGRE GRANDE																							
TOCO/FISHING POND VALENCIA MANZANILLA SANGRE GRANDE SOUTH VEGA DE OROPOUCHE SANGRE GRANDE NORTHWEST SANGRE GRANDE NORTHEAST CUMUTO/TAMANA SUB-TOTALS	6,530 7,581 6,177 6,863 6,544 6,510 7,333 7,197	2,383 2,997 3,163 3,368 3,066 2,907 3,287 3,575	6 67 16 15 12 10 7 11	2,377 2,930 3,147 3,353 3,054 2,897 3,280 3,564 24,602	36.49 39.53 51.21 49.07 46.85 44.65 44.82 49.67	1,421 1,399 1,179 1,003 975 1,159 1,769 1,100	59.78 47.75 37.46 29.91 31.93 40.01 53.93 30.86	539 469 1,100 1,229 1,168 925 667 1,700 7,797	22.68 16.01 34.95 36.65 38.24 31.93 20.34 47.70			417 1,062 868 1,121 911 813 844 764	77.37 36.25 27.58 33.43 29.83 28.06 25.73 21.44										
REGIONAL CORPORATION OF MAYARO/RIO CLARO BICHE/CHARUMA RIO CLARO SOUTH/CAT'S HILL RIO CLARO NORTH COCAL/MAFEKING ECCLESVILLE MAYARO/GUAYAGUAYARE SUB-TOTALS	4,500 4,969 4,341 4,865 5,129 4,862 28,666	2,724 2,540 2,423 2,337 2,843 2,439	14 18 17 10 10 17	2,710 2,522 2,406 2,327 2,833 2,422	60.53 51.12 55.82 48.04 55.43 50.16	435 1,003 671 1,029 923 1,334 5,395	16.05 39.77 27.89 44.22 32.58 55.08	1,754 1,089 1,418 864 1,505 763	64.72 43.18 58.94 37.13 53.12 31.50 48.57			521 430 317 434 405 325	19.23 17.05 13.18 18.65 14.30 13.42										
REGIONAL CORPORATION OF COUVA/TABAQUITE/TALPARO FREEPORT/CHICKLAND BALMAIN/CALCUTTA NO. 2 ST. MARY'S/CARLSEN FIELD CARLI BAY/CALCUTTA NO. 3/MC BEAN PERSEVERANCE/ WATERLOO CALIFORNIA/POINT LISAS BRECHIN CASTLE/ESPERANZA CLAXTON BAY/POINTE-A-PIERRE CARATAL/TORTUGA GASPARILLO/BONNE AVENTURE LAS LOMAS/SAN RAFAEL LONGDENVILLE/TALPARO PIPARO/SAN PEDRO/TABAQUITE CAPARO/MAMORAL SUB-TOTALS	9,898 11,090 9,744 11,208 9,831 10,295 10,467 10,876 9,913 9,623 9,763 10,756 9,863 9,139	5,039 5,266 4,266 5,822 4,935 5,161 5,058 5,431 4,559 4,729 4,157 4,644 4,603 4,307	17 7 17 11 12 10 20 15 13 19 10 6 8 11	5,022 5,259 4,249 5,811 4,923 5,151 5,038 5,416 4,507 4,147 4,638 4,595 4,296	50.91 47.48 43.78 51.95 50.20 50.13 48.32 49.94 45.99 49.11 42.58 43.18 46.67 47.13	307 1,136 919 1,366 797 2,159 1,149 1,804 1,115 1,462 588 1,254 803 671	6.11 21.60 21.63 23.51 16.19 41.91 22.81 33.31 24.53 31.06 14.18 27.04 17.48 15.62	2,725 2,527 1,862 2,715 2,559 1,991 2,629 2,476 2,431 2,353 1,979 2,028 2,317 2,010	54.26 48.05 43.82 46.72 51.98 38.65 52.18 45.72 53.48 49.99 47.72 43.73 50.42 46.79			1,990 1,596 1,468 1,730 1,567 1,001 1,260 1,136 1,000 892 1,580 1,356 1,475 1,615	73.03 30.35 34.55 29.77 31.83 19.43 25.01 20.97 72.00 18.95 38.10 29.24 32.10 37.59										

ELECTORAL DISTRICT	ELECTORATE	TOTAL NUMBER	REJECTED BALLOTS	VALID VOTES	PERCENTAGE OF								DISTRIE	BUTION O	F VOTE	S CAST							
		OF		POLLED	VOTES CAST	P.N	.М.	U.N	.C.	C.C).P.	I.L.	.P.	M.S	.J.	SEE	RS	N.J.	A.C.	N.N	I.V.	IN	D.
		VOTES CAST			AS AGAINST THE ELECTORATE	NO. OF VOTES	%	NO. OF VOTES	%	NO. OF VOTES	%	NO. OF VOTES	%	NO. OF VOTES	%	NO. OF VOTES	%	NO. OF VOTES	%	NO. OF VOTES	%	NO. OF VOTES	%
REGIONAL CORPORATION OF PENAL/DEBE																							
PALMISTE/HERMITAGE LA FORTUNE BRONTE DEBE EAST/L'ESPERANCE/UNION HALL DEBE WEST PENAL BARRACKPORE WEST ROCHARD/BARRACKPORE EAST QUINAM/MORNE DIABLO SUB-TOTALS	8,365 8,460 8,256 9,364 7,604 7,470 8,017 8,155 8,828	3,774 3,696 3,722 4,341 3,693 3,335 3,979 3,608 4,525	8 10 10 14 8 8 25 16 16	3,766 3,686 3,712 4,327 3,685 3,327 3,954 3,592 4,509	45.12 43.69 45.08 46.36 48.57 44.65 49.63 44.24 51.26	1,177 1,123 439 1,050 91 633 96 577	31.25 30.47 11.83 24.27 2.47 19.03 2.67 12.80	1,869 1,888 2,414 2,342 2,940 2,145 3,287 2,961 3,363	49.63 51.22 65.03 54.13 79.78 64.47 83.13 82.43 74.58 67.16			720 675 859 935 654 549 667 535 569	19.12 18.31 23.14 21.61 17.75 16.50 16.87 14.89 12.62										
REGIONAL CORORATION OF PRINCES TOWN REFORM/MANAHAMBRE BEN LOMOND/HARDBARGAIN/ WILLIAMSVILLE CORINTH/CEDAR HILL INVERNESS/PRINCES TOWN SOUTH NEW GRANTITABLELAND HINDUSTAN/ST. MARY'S LENGUA/INDIAN WALK FIFTH COMPANY MORUGA ST. JULIEN/PRINCES TOWN NORTH	7,902 8,611 7,991 7,686 7,993 8,216 7,710 7,793 7,909 7,224	3,443 3,652 3,456 3,273 3,490 4,211 3,751 3,883 4,193 3,191	12 8 18 7 24 23 7 17 7	3,431 3,644 3,438 3,266 3,466 4,188 3,728 3,876 4,176 3,184	43.57 42.41 43.25 42.58 43.66 51.25 48.65 49.83 53.02 44.17	1,002 408 746 998 826 1,892 1,872 801 1,833 746	29.20 11.20 21.70 30.56 23.83 45.18 50.21 20.67 43.89 23.43	1,746 2,262 1,961 1,523 1,864 1,679 1,222 2,210 1,843 1,627	50.89 62.07 57.04 46.63 53.78 40.09 32.78 57.02 44.13 51.10			683 974 731 745 776 602 621 865 500 811	19.91 26.73 21.26 22.81 22.39 14.37 16.66 22.32 11.97 25.47			15 13	0.36 0.35						

ELECTORAL DISTRICT	ELECTORATE	TOTAL NUMBER	REJECTED BALLOTS	VALID VOTES	PERCENTAGE OF								DISTRIE	BUTION O	F VOTE	S CAST							
		OF VOTES CAST		POLLED	VOTES CAST AS AGAINST THE ELECTORATE	NO. OF VOTES	.M. %	NO. OF VOTES	.C. %	NO. OF VOTES	.P. %	NO. OF VOTES	P. %	M.S NO. OF VOTES	%.J.	NO. OF VOTES		N.J. NO. OF VOTES		NO. OF VOTES	%	NO. OF VOTES	D. %
REGIONAL CORPORATION OF SIPARIA AVOCAT/SAN FRANCIQUE NORTH SIPARIA EAST/SAN FRANCIQUE SOUTH SIPARIA WEST/FYZABAD OTAHEITE/ROUSILLAC BRIGHTON/VESSIGNY MON DESIR CEDROS ERIN PALO SECO	8,151 8,385 7,286 8,708 7,889 7,137 6,994 7,723 8,122	3,890 4,288 3,778 4,369 3,330 3,620 3,678 3,132 3,570	19 16 7 15 10 13 8 7	3,871 4,272 3,771 4,354 3,315 3,810 3,665 3,124 3,563	47.72 51.14 51.85 50.17 42.21 53.52 52.59 40.55 43.95	646 1,697 1,717 1,484 2,248 1,281 863 1,794 2,152	16.69 39.72 45.53 34.08 67.81 33.62 23.55 57.43 60.40	2,397 1,983 1,463 1,944 362 1,861 1,893 637 672	61.92 46.42 38.80 44.65 10.92 48.85 51.65 20.39 18.86 39.15			828 592 591 926 539 668 909 594 623	21.39 13.86 15.67 21.27 16.26 17.53 24.80 19.01 17.49	166 99 116 381	5.01 3.17 3.26 1.13							,	
TOTALS	1,036,731	452,031	1,696	450,335	43.60	190,421	42.28	121,944	27.08	33,258	7.39	102,304	22.72	1,156	0.26	43	0.01	839	0.19	151	0.03	219	0.05

LOCAL GOVERNMENT ELECTIONS, 2013 APPENDIX IV

COMPOSITION OF THE SUPPLEMENTAL LIST OF ELECTORS AND ITS DISTRIBUTION ACCORDING TO ELECTORAL AREAS

ELECTORAL AREA	REVISED LIST OF ELECTORS		TAL LIST OF AT 2013.10.11	TOTAL ELECTORATE
	AS AT 2013.10. 07	ADDITIONS	DELETIONS	
PORT OF SPAIN	38,623	10	1	38,632
SAN FERNANDO	50,322	0	0	50,322
ARIMA	28,060	1	0	28,061
POINT FORTIN	16,502	0	0	16,502
CHAGUANAS	63,951	1	1	63,951
DIEGO MARTIN	86,529	8	6	86,531
SAN JUAN/LAVENTILLE	134,579	2	5	134,576
TUNAPUNA/PIARCO	168,339	7	6	168,340
SANGRE GRANDE	54,735	0	0	54,735
MAYARO/RIO CLARO	28,666	0	0	28,666
COUVA/TABAQUITE/TALPARO	142,467	7	8	142,466
PENAL/DEBE	74,518	1	0	74,519
PRINCES TOWN	79,035	0	0	79,035
SIPARIA	70,395	0	0	70,395
TOTALS	1,036,721	37	27	1,036,731

ELECTORAL DISTRICT	NO. OF POLLING STATIONS	NO. OF ELECTORS	AVERAGE PER POLLING STATION	NO. OF VOTERS	AVERAGE PER POLLING STATION
MUNICIPAL CORPORATION OF PORT OF SPAIN					
ST. JAMES WEST ST. JAMES EAST WOODBROOK NORTHERN PORT OF SPAIN BELMONT EAST BELMONT NORTH AND WEST SOUTHERN PORT OF SPAIN EAST DRY RIVER ST. ANNS RIVER SOUTH ST. ANNS RIVER CENTRAL ST. ANNS RIVER NORTH BELMONT SOUTH SUB-TOTALS	9 9 12 11 7 12 11 11 7 11 7	3,390 3,069 3,374 3,297 3,289 3,324 3,314 2,942 3,330 3,311 2,928 3,064	377 341 281 300 470 277 301 267 476 301 418 279	1,147 1,010 1,295 1,055 1,149 1,139 1,094 961 947 885 923 1,018	127 112 108 96 164 95 99 87 135 80 132 93
MUNICIPAL CORPORATION OF SAN FERNANDO			<u> </u>	12,020	
MARABELLA WEST MARABELLA EAST MARABELLA SOUTH/VISTABELLA PLEASANTVILLE COCOYEA/TAROUBA MON REPOS/NAVET SPRINGVALE/PARADISE LES EFFORTS WEST/LA ROMAIN LES EFFORTS EAST/CIPERO SUB-TOTALS	10 12 11 12 12 14 14 13 16	5,322 6,077 5,120 5,605 6,127 6,025 5,425 5,569 5,052 50,322	532 506 465 467 511 430 388 428 316	2,422 3,032 2,216 2,683 2,983 2,547 2,552 2,596 2,261	242 253 201 224 249 182 182 200 141
MUNICIPAL CORPORATION OF ARIMA	g	3 510	440	1,481	185
CALVARY ARIMA NORTHEAST ARIMA WEST/O'MEARA ARIMA CENTRAL MALABAR NORTH MALABAR SOUTH TUMPUNA	8 10 8 8 8 8	3,519 4,039 3,842 4,068 3,975 4,518 4,100	440 404 480 509 497 565 513	1,481 1,738 1,621 1,782 1,780 2,264 1,708	185 174 203 223 223 283 214
SUB-TOTALS	58	28,061	484	12,374	213

ELECTORAL DISTRICT	NO. OF POLLING STATIONS	NO. OF ELECTORS	AVERAGE PER POLLING STATION	NO. OF VOTERS	AVERAGE PER POLLING STATION
MUNICIPAL CORPORATION OF POINT FORTIN					
TECHIER/GUAPO NEWLANDS/MAHAICA EGYPT CAP-DE-VILLE/FANNY VILLAGE HOLLYWOOD NEW VILLAGE SUB-TOTALS	7 8 7 6 6 5	2,840 2,761 3,057 2,607 2,597 2,640	406 345 437 435 433 528	1,246 1,170 1,345 1,301 1,129 1,148	178 146 192 217 188 230
MUNICIPAL CORPORATION OF CHAGUANAS					
FELICITY/ENDEAVOUR EDINBURGH/LONGDENVILLE MONTROSE CUNUPIA ENTERPRISE NORTH/ESMERALDA ENTERPRISE SOUTH CHARLIEVILLE MUNROE ROAD/CARONI SAVANNAH SUB-TOTALS	17 16 15 15 17 14 14 14	7,528 9,114 7,870 7,630 8,537 7,946 7,714 7,612	443 570 525 509 502 568 551 544	4,133 4,382 3,991 3,717 4,021 3,768 4,012 3,972	243 274 266 248 237 269 287 284
REGIONAL CORPORATION OF DIEGO MARTIN					
CHAGUARAMAS/POINT CUMANA GLENCOE/GOODWOOD/LA PUERTA COVIGNE/RICHPLAIN DIAMONDVALE BAGATELLE/BLUE BASIN MORNE COCO/ALYCE GLEN PETIT VALLEY/COCORITE BELLEVUE/BOISSIERE NO. 1 ST. LUCIEN/CAMERON HILL MOKA/BOISSIERE NO. 2	19 19 19 16 17 15 18 18 17	8,743 9,517 8,825 8,058 9,054 8,225 8,604 8,140 8,863 8,502	460 501 464 504 533 548 478 452 521	3,053 3,152 2,915 3,287 3,273 2,929 2,884 2,715 3,156 2,711	161 166 153 205 193 195 160 151 186
SUB-TOTALS	175	86,531	494	30,075	172

ELECTORAL DISTRICT	NO. OF POLLING STATIONS	NO. OF ELECTORS	AVERAGE PER POLLING STATION	NO. OF VOTERS	AVERAGE PER POLLING STATION
REGIONAL CORPORATION OF SAN JUAN/LAVENTILLE			,		
MARACAS BAY/SANTA CRUZ/ LA FILLETTE	21	11,098	528	3,869	184
FEBEAU/BOURG MULATRESSE	17	9,924	584	3,344	197
MORVANT	19	9,658	508	3,043	160
CALEDONIA/UPPER MALICK	18	9,789	544	3,189	177
ST. ANNS/CASCADE/MON REPOS WEST	23	10,892	474	3,295	143
ST. BARB'S/CHINAPOO	19	10,161	535	2,583	136
BEETHAM/PICTON	19	10,548	555	2,742	144
SUCCESS/TROU MACAQUE	21	9,973	475	2,977	142
ARANGUEZ/WARNER VILLAGE BARATARIA	21 20	11,217	534 514	5,069	241 216
PETIT BOURG/MOUNT LAMBERT/	20	10,286 10,545	502	4,314 4,189	199
CHAMPS FLEURS	- '	10,545	302	4, 103	133
SAN JUAN EAST	21	10,195	485	4,490	214
SAN JUAN WEST	20	10,290	515	3,764	188
SUB-TOTALS	260	134,576	518	46,868	180
REGIONAL CORPORATION OF TUNAPUNA/PIARCO					
MARACAS/SANTA MAGARITA	20	11,288	564	5,051	253
AUZONVILLE/TUNAPUNA	23	11,187	486	5,143	224
CUREPE/PASEA	22	10,395	473	4,560	207
CAURA/PARADISE/TACARIGUA	21	10,503	500	5,143	245
MACOYA/TRINCITY	19	10,791	568	5,417	285
FIVE RIVERS/LOPINOT	21	11,722	558	5,388	257
BON AIR/AROUCA/CANE FARM	22	11,445	520	5,103	232 243
VALSAYN/ST.JOSEPH KELLY VILLAGE/WARRENVILLE	21 19	10,426 10,480	496 552	5,100 4,911	243 258
ST. AUGUSTINE SOUTH/PIARCO/ST. HELENA	20	10,480	543	5,250	263
MAUSICA/MALONEY	19	11,474	604	4,851	255
LA FLORISSANTE/CLEAVER	20	11,858	593	4,927	246
D'ABADIE/CARAPO	23	12,091	526	4,765	207
BLANCHISSEUSE/SANTA ROSA	23	11,893	517	4,302	187
WALLERFIELD/LA HORQUETTA	23	11,928	519	4,456	194
SUB-TOTALS	316	168,340	533	74,367	235

ELECTORAL DISTRICT	NO. OF POLLING STATIONS	NO. OF ELECTORS	AVERAGE PER POLLING	NO. OF VOTERS	AVERAGE PER
			STATION		POLLING STATION
REGIONAL CORPORATION OF SANGRE GRANDE					
TOCO/FISHING POND	15	6,530	435	2,383	159
SANGRE GRANDE NORTHEAST	14	7,333	524	3,287	235
VALENCIA	13	7,581	583	2,997	231
SANGRE GRANDE NORTHWEST	13	6,510	501	2,907	224
CUMUTO/TAMANA	17	7,197	423	3,575	210
MANZANILLA	14	6,177	441	3,163	226
SANGRE GRANDE SOUTH	14	6,863	490	3,368	241
VEGA DE OROPOUCHE	14	6,544	467	3,066	219
SUB-TOTALS	114	54,735	480	24,746	217
REGIONAL CORPORATION OF MAYARO/RIO CLARO					
BICHE/CHARUMA	11	4,500	409	2,724	248
RIO CLARO SOUTH/CAT'S HILL	11	4,969	452	2,540	231
RIO CLARO NORTH	9	4,341	482	2,423	269
COCAL/MAFEKING	11	4,865	442	2,337	212
ECCLESVILLE	12	5,129	427	2,843	237
MAYARO/GUAYAGUAYARE	11	4,862	442	2,439	222
SUB-TOTALS	65	28,666	441	15,306	235
REGIONAL CORPORATION OF COUVA/TABAQUITE/TALPARO					
FREEPORT/CHICKLAND	18	9,898	550	5,039	280
BALMAIN/CALCUTTA NO. 2	19	11,090		5,266	
ST. MARY'S/CARLSEN FIELD	17	9,744	573	4,266	251
CARLI BAY/CACUTTA NO. 3/MC BEAN	20 20	11,208	560 492	5,822	291 247
PERSEVERANCE/WATERLOO CALIFORNIA/POINT LISAS	20 23	9,831 10,295	492 448	4,935 5,161	247
BRECHIN CASTLE/ESPERANZA	20	10,295	523	5,058	253
CLAXTON BAY/POINTE-A-PIERRE	23	10,876	473	5,431	236
CARATAL/TORTUGA	22	9,913	451	4,559	207
GASPARILLO/BONNE AVENTURE	19	9,623	506	4,726	249
LAS LOMAS/SAN RAFAEL	17	9,763	574	4,157	245
LONGDENVILLE/TALPARO	20	10,756	538	4,644	232
PIPARO/SAN PEDRO/TABAQUITE	20	9,863	493	4,603	230
CAPARO/MAMORAL	19	9,139	481	4,307	227
SUB-TOTALS	277	142,466	514	67,974	245

ELECTORAL DISTRICT	NO. OF POLLING STATIONS	NO. OF ELECTORS	AVERAGE PER POLLING STATION	NO. OF VOTERS	AVERAGE PER POLLING STATION
REGIONAL CORPORATION OF PENAL/DEBE					
PALMISTE/HERMITAGE	15	8,365	558	3,774	252
LA FORTUNE	15	8,460	564	3,696	246
BRONTE	16	8,256	516	3,722	233
DEBE EAST/L'ESPERANCE/UNION HALL	17	9,364	551	4,341	255
DEBE WEST PENAL	14 15	7,604 7,470	543 498	3,693 3,335	264 222
BARRACKPORE WEST	14	8,017	573	3,979	284
ROCHARD/BARRACKPORE EAST	14	8,155	583	3,608	258
QUINAM/MORNE DIABLO	16	8,828	552	4,525	283
SUB-TOTALS	136	74,519	548	34,673	255
REGIONAL CORPORATION OF PRINCES TOWN					
REFORM/MANAHAMBRE	17	7,902	465	3,443	203
BEN LOMOND/HARDBARGAIN/	16	8,611	538	3,652	228
WILLIAMSVILLE	-	-,		Company Commence	\$2-(4/k) 21/Cm
CORINTH/CEDAR HILL	15	7,991	533	3,456	230
INVERNESS/PRINCES TOWN SOUTH	16	7,686	480	3,273	205
NEW GRANT/TABLELAND HINDUSTAN/ST. MARY'S	15 15	7,993 8,216	533 548	3,490 4,211	233 281
LENGUA/INDIAN WALK	13	7,710	551	3,751	268
FIFTH COMPANY	17	7,793	458	3,883	228
MORUGA	16	7,909	494	4,193	262
ST. JULIEN/PRINCES TOWN NORTH	14	7,224	516	3,191	228
SUB-TOTALS	155	79,035	510	36,543	236
REGIONAL CORPORATION OF SIPARIA					
AVOCAT/SAN FRANCIQUE NORTH	15	8,151	543	3,890	259
SIPARIA EAST/SAN FRANCIQUE SOUTH	17	8,385	493	4,288	252
SIPARIA WEST/FYZABAD	16	7,286	455	3,778	236
OTAHEITE/ROUSILLAC	15	8,708	581	4,369	291
BRIGHTON/VESSIGNY	19	7,889	415 510	3,330 3,820	175 273
MON DESIR CEDROS	14 14	7,137 6,994	510 500	3,820 3,678	263
ERIN	17	7,723	454	3,132	184
PALO SECO	16	8,122	508	3,570	223
SUB-TOTALS	143	70,395	492	33,855	237
TOTALS	2,092	1,036,731	496	452,031	216

				r
ELECTORAL DISTRICT	PARTY AFFILIATION	VOTES CAST FOR CANDIDATES	PERCENTAGE OF VOTES CAST FOR CANDIDATES	MAJORITY OF FIRST OVER SECOND
MUNICIPAL CORPORATION OF PORT OF SPAIN				
ST. JAMES WEST				
STEPHEN, WENDELL DELPECHE, KALEISHA REJECTED BALLOTS	P.N.M C.O.P	819 317 11	71.40 27.64 0.96	502
TOTAL VOTES CAST		1,147	100.00	
ST. JAMES EAST				
BISNATH, JAMEEL RAMSUCHIT, BALLIRAM REJECTED BALLOTS	P.N.M C.O.P	687 309 14	68.02 30.59 1.39	378
TOTAL VOTES CAST		1,010	100.00	
WOODBROOK				
DURHAM, JUNE DONNA GARCIA, CLEVELAND PHILLIP WILSON-HOGAN, ELIZABETH REJECTED BALLOTS	P.N.M C.O.P I.L.P	708 408 176 3	54.67 31.51 13.59 0.23	300
TOTAL VOTES CAST		1,295	100.00	
NORTHERN PORT OF SPAIN				
VALENTINE, KERON ALLEN, RHONDEL REJECTED BALLOTS	P.N.M. C.O.P	904 143 8	85.69 13.55 0.76	761
TOTAL VOTES CAST		1,055	100.00	
BELMONT EAST				
RAJPAUL, DARRYL RENWICK, RUDY ANTHONY RAJCOOMAR, VENUDE ALI, ERROL REJECTED BALLOTS	P.N.M. I.L.P C.O.P NJAC	973 121 34 20 1	84.68 10.53 2.96 1.74 0.09	852
TOTAL VOTES CAST		1,149	100.00	

ELECTORAL DISTRICT	PARTY AFFILIATION	VOTES CAST FOR CANDIDATES	PERCENTAGE OF VOTES CAST FOR CANDIDATES	MAJORITY OF FIRST OVER SECOND
MUNICIPAL CORPORATION OF PORT OF SPAIN CONT'D BELMONT NORTH AND WEST HOVE MASAISAI, FARAI EDWARDS, RUTHVEN MAXIMIN, RALPH REJECTED BALLOTS	P.N.M. I.L.P C.O.P	899 132 105 3	78.93 11.59 9.22 0.26	767
TOTAL VOTES CAST		1,139	100.00	
SOUTHERN PORT OF SPAIN GABRIEL, ASWAD DADA GUERRA, HAZEL ARMSTRONG, KEISHA REJECTED BALLOTS	P.N.M I.L.P C.O.P	731 186 174 3	66.82 17.00 15.90 0.27	545
TOTAL VOTES CAST		1,094	99.99	
EAST DRY RIVER MC CLEAN, NEDRA ANDREWS, ANDERSON CORDNER, KESTON REJECTED BALLOTS	P.N.M. C.O.P NJAC	708 144 100 9	73.67 14.98 10.41 0.94	564
TOTAL VOTES CAST		961	100.00	
ST. ANN'S RIVER SOUTH THOMASON,ASHTINE SAMUEL, ALLAN GODWIN WHITE, KINSHA REJECTED BALLOTS	P.N.M. I.L.P C.O.P	651 213 81 2	68.74 22.49 8.55 0.21	438
TOTAL VOTES CAST		947	100.00	
ST. ANN'S RIVER CENTRAL ROMEO, KENO QUINCY ALFONSO, TREVOR PRINCE, KESTON REJECTED BALLOTS	P.N.M. NJAC C.O.P	740 70 66 9	83.62 7.91 7.46 1.02	670
TOTAL VOTES CAST		885	100.01	

ELECTORAL DISTRICT	PARTY AFFILIATION	VOTES CAST FOR CANDIDATES	PERCENTAGE OF VOTES CAST FOR CANDIDATES	MAJORITY OF FIRST OVER SECOND
MUNICIPAL CORPORATION OF PORT OF SPAIN CONT'D				
ST. ANN'S RIVER NORTH				
MOREAN, HILLAN CADENA COOPER, BRIAN REJECTED BALLOTS	P.N.M. I.L.P	807 111 5	87.43 12.03 0.54	696
TOTAL VOTES CAST		923	100.00	
BELMONT SOUTH				
YOUNG, JENNEL ARLENE JOSEPH, KWAME CAMEJO, CRYSTAL REJECTED BALLOTS	P.N.M. I.L.P C.O.P	790 115 106 7	77.60 11.30 10.41 0.69	675
TOTAL VOTES CAST		1,018	100.00	
MUNICIPAL CORPORATION OF SAN FERNANDO				
MARABELLA WEST				
SMITH, LA VERNE ALLISON CALLISTE, GLORIA MOHAMMED, NATALIE MARRYSHOW, JENNIFER REJECTED BALLOTS	P.N.M. C.O.P I.L.P N.N.V	1,229 634 473 69 17	50.74 26.18 19.53 2.85 0.70	595
TOTAL VOTES CAST		2,422	100.00	
MARABELLA EAST				
SOOGRIM, ARNOLD RYAN RAMDIN, KERN PHILLIP H. JAGROOPSINGH, JEREMY REJECTED BALLOTS	P.N.M C.O.P I.L.P	1,396 1,138 489 9	46.04 37.53 16.13 0.30	258
TOTAL VOTES CAST		3,032	100.00	
MARABELLA SOUTH/VISTABELLA				
MONTANO, PHILIP STANISLAUS RAMKHELAWAN, ERICKSON LEE SING, RICARDO REJECTED BALLOTS	P.N.M C.O.P I.L.P	1,046 649 514 7	47.20 29.29 23.19 0.32	397
TOTAL VOTES CAST		2,216	100.00	

ELECTORAL DISTRICT	PARTY AFFILIATION	VOTES CAST FOR CANDIDATES	PERCENTAGE OF VOTES CAST FOR CANDIDATES	MAJORITY OF FIRST OVER SECOND
MUNICIPAL CORPORATION OF SAN FERNANDO CONT'D PLEASANTVILLE				
PARRIS, ROBERT WEEKES, COLIN THOMAS, CARL JUNIOR REJECTED BALLOTS	P.N.M. C.O.P I.L.P	2,241 232 206 4	83.53 8.65 7.68 0.15	2009
TOTAL VOTES CAST		2,683	100.01	
COCOYEA/TAROUBA DONAWA, RONDELL ADRIAN HEERALAL, TERRENCE DOUGLAS, LEIBA REJECTED BALLOTS	P.N.M C.O.P I.L.P	1,485 1,110 383 5	49.78 37.21 12.84 0.17	375
TOTAL VOTES CAST		2,983	100.00	
MON REPOS/NAVET JOSEPH, SHAKA DANIEL JAGESSAR, BENISON JARED REJECTED BALLOTS	P.N.M. C.O.P	2,124 414 9	83.39 16.25 0.35	1710
TOTAL VOTES CAST		2,547	99.99	
SPRINGVALE/PARADISE JOSEPH, NAIGUM DUMAS LANS-ZUCHER, PATRICIA N.M. DES VIGNES, NATALIE REJECTED BALLOTS	P.N.M C.O.P I.L.P	1,543 542 456 11	60.46 21.24 17.87 0.43	1001
TOTAL VOTES CAST		2,552	100.00	
LES EFFORTS WEST/LA ROMAIN RAGHUNANAN, JANKEE WILLIAMS, ANDERSON ANDELL A. JR. SITAHAL, ANDRE REJECTED BALLOTS	C.O.P P.N.M. I.L.P	1,055 1,017 518 6	40.64 39.18 19.95 0.23	38
TOTAL VOTES CAST		2,596	100.00	

ELECTORAL DISTRICT	PARTY AFFILIATION	VOTES CAST FOR CANDIDATES	PERCENTAGE OF VOTES CAST FOR CANDIDATES	MAJORITY OF FIRST OVER SECOND
MUNICIPAL CORPORATION OF SAN FERNANDO CONT'D				
LES EFFORTS EAST/CIPERO				
ALI, SHERRIE HAMIDAN LORNA BISNATH, JUNIOR DOPSON, MARLON SEAN HILARY REJECTED BALLOTS	P.N.M C.O.P I.L.P	1,199 668 386 8	53.03 29.54 17.07 0.35	531
TOTAL VOTES CAST		2,261	99.99	
MUNICIPAL CORPORATION OF ARIMA				
CALVARY				
CASTELLANO, MICHAEL JENNINGS, DONNA HOLLINGSWORTH, MARTIN REJECTED BALLOTS	P.N.M I.L.P C.O.P	822 406 246 7	55.50 27.41 16.61 0.47	416
TOTAL VOTES CAST		1,481	99.99	
ARIMA NORTHEAST				
BERNARD, JULIET HILARY CEDENO-METIVIER, PATRICIA T. ALLEYNE, ALLISON CHRISTINA REJECTED BALLOTS	P.N.M C.O.P I.L.P	886 473 374 5	50.98 27.22 21.52 0.29	413
TOTAL VOTES CAST		1,738	100.00	
ARIMA WEST/O'MEARA				
DAVIS, ANTHONY RICHARDSON-SPENCER, JOANN R. CUPID, WAYNE ANTON REJECTED BALLOTS	P.N.M I.L.P C.O.P	876 427 315 3	54.04 26.34 19.43 0.19	449
TOTAL VOTES CAST		1,621	100.00	
ARIMA CENTRAL				
MORRIS-JULIAN, LISA ROXANNE MAHABIR, VEDYA JENNINGS, CLINTON VIDALE, AKINS REJECTED BALLOTS	P.N.M C.O.P I.L.P M.S.J	898 447 397 35 5	50.39 25.08 22.28 1.96 0.28	451
TOTAL VOTES CAST		1,782	99.99	

ELECTORAL DISTRICT	PARTY AFFILIATION	VOTES CAST FOR CANDIDATES	PERCENTAGE OF VOTES CAST FOR CANDIDATES	MAJORITY OF FIRST OVER SECOND
MUNICIPAL CORPORATION OF ARIMA CONT'D				
MALABAR NORTH SHAFFIE-RAMCHARAN, LINETTE EDWARDS, KIERON MARCELLE, ANGELO MARVIN REJECTED BALLOTS	P.N.M C.O.P I.L.P	1,034 405 335 6	58.09 22.75 18.82 0.34	629
TOTAL VOTES CAST		1,780	100.00	
MALABAR SOUTH GARCIA, ANTHONY LEWIS, GISSELE EDWARDS, KIZZY ANN CALEB, JULIA REJECTED BALLOTS	P.N.M. I.L.P C.O.P M.S.J	1,676 339 215 24 10	74.03 14.97 9.50 1.06 0.44	1337
TOTAL VOTES CAST		2,264	100.00	
TUMPUNA BOBB, LINCOLN RUIZ, JEAN BAILEY, PATRICIA MC CARTHY, CARLENE REJECTED BALLOTS	P.N.M I.L.P C.O.P M.S.J	888 453 311 52 4	51.99 26.52 18.21 3.04 0.23	435
TOTAL VOTES CAST		1,708	99.99	
MUNICIPAL CORPORATION OF POINT FORTIN TECHIER/GUAPO ST. HILLAIRE, SHERWIN ARNASALAM, ANDREA MARCELLE, RUDY SCANTERBURY-RICHARDS, MELINA REJECTED BALLOTS TOTAL VOTES CAST	P.N.M. I.L.P NJAC M.S.J	884 226 78 44 14	70.95 18.14 6.26 3.53 1.12	658
NEWLANDS/MAHAICA ST. HILAIRE, JANELLE FREDERICK, NEVILLE BOWEN JOSEPH, KAYPRESS VALENTINE, STUART REJECTED BALLOTS TOTAL VOTES CAST	P.N.M. I.L.P NJAC MSJ	786 221 78 77 8	67.18 18.89 6.67 6.58 0.68	565

ELECTORAL DISTRICT	PARTY AFFILIATION	VOTES CAST FOR CANDIDATES	PERCENTAGE OF VOTES CAST FOR CANDIDATES	MAJORITY OF FIRST OVER SECOND
MUNICIPAL CORPORATION OF POINT FORTIN CONT'D				
EGYPT				
THOMAS, KWESI CORNWALL, SHELDON K. ADAMS, RONNY S.B. WEARS, VANDALY NURITA REJECTED BALLOTS	P.N.M. I.L.P M.S.J NJAC	845 369 79 47 5	62.83 27.43 5.87 3.49 0.37	476
TOTAL VOTES CAST		1,345	100.00	
CAP-DE-VILLE/FANNY VILLAGE				
BHARAT, PETER RAMNARINESINGH, MARILYN GOOLCHARAN, CHARLES GEORGE, DANIEL ELISHA REJECTED BALLOTS	P.N.M. NJAC I.L.P M.S.J.	739 259 252 48 3	56.80 19.91 19.37 3.69 0.23	480
TOTAL VOTES CAST		1,301	100.00	
HOLLYWOOD RICHARDS, KENNEDY QUASHIE, ELIZABETH MERLYN BAILEY, STACEY-ANN THOMPSON-COOPER, MAVIS REJECTED BALLOTS	P.N.M. I.L.P NJAC M.S.J	731 261 97 37 3	64.75 23.12 8.59 3.28 0.27	470
TOTAL VOTES CAST		1,129	100.01	
NEW VILLAGE				
SIMON, KRISCIA LEWIS, KASHEA PERREIRA, GERRARD REJECTED BALLOTS	P.N.M. I.L.P NJAC	656 393 90 9	57.14 34.23 7.84 0.78	263
TOTAL VOTES CAST		1,148	99.99	
MUNICIPAL CORPORATION OF CHAGUANAS				
FELICITY/ENDEAVOUR				
MANICK, DEBIDEEN LONDON, SHERRY MESERETH BHOLANSINGH, BHIMSINGH REJECTED BALLOTS	U.N.C. P.N.M. I.L.P	1,906 338 1,883 6	46.12 8.18 45.56 0.15	1568
TOTAL VOTES CAST		4,133	100.01	

ELECTORAL DISTRICT	PARTY AFFILIATION	VOTES CAST FOR CANDIDATES	PERCENTAGE OF VOTES CAST FOR CANDIDATES	MAJORITY OF FIRST OVER SECOND
MUNICIPAL CORPORATION OF CHAGUANAS CONT'D				
EDINBURGH/LONGDENVILLE				
JOE, JANELLE SINGH, DWARKA JOHN, JOSEPH BILLY BAPTISTE, REZA ELICIA REJECTED BALLOTS	P.N.M. I.L.P U.N.C MSJ	2,237 1,372 720 47 6	51.05 31.31 16.43 1.07 0.14	865
TOTAL VOTES CAST		4,382	100.00	
MONTROSE				
HOSEIN, MOMEENA RAMDHAN, RAMESH KOWLESSAR, KELLMAN REJECTED BALLOTS	U.N.C. I.L.P P.N.M	1,430 1,359 1,192 10	35.83 34.05 29.87 0.25	71
TOTAL VOTES CAST		3,991	100.00	
CUNUPIA				
MOHIT, VANDANA LOCHAN, ANGELEA MICHELLE SMITH, ANDY REJECTED BALLOTS	U.N.C. I.L.P P.N.M	1,680 1,207 825 5	45.20 32.47 22.20 0.13	473
TOTAL VOTES CAST		3,717	100.00	
ENTERPRISE NORTH/ESMERALDA				
HOLDER,LISA RACHAEL CASSIRAM, PRADEEP ALI, RASHEED REJECTED BALLOTS	P.N.M. I.L.P U.N.C	2,004 1,015 990 12	49.84 25.24 24.62 0.30	989
TOTAL VOTES CAST		4,021	100.00	
ENTERPRISE SOUTH		,		
HEERA, RONALD HERMAN HARRY, ERICA MARGARET TEWARI, MALINDA MERVINA REJECTED BALLOTS	P.N.M. I.L.P U.N.C	1,953 1,016 789 10	51.83 26.96 0.27	937
TOTAL VOTES CAST		3,768	100.00	

ELECTORAL DISTRICT	PARTY AFFILIATION	VOTES CAST FOR CANDIDATES	PERCENTAGE OF VOTES CAST FOR CANDIDATES	MAJORITY OF FIRST OVER SECOND
MUNICIPAL CORPORATION OF CHAGUANAS CONT'D CHARLIEVILLE MOHAMMED, FAAIQ SALEEL	I.L.P	1,955	48.73	
MAHABIR, SATYANAND BOODHRAM, TELIAH REJECTED BALLOTS	U.N.C P.N.M.	1,668 384 5	41.58 9.57 0.12	287
TOTAL VOTES CAST		4,012	100.00	
MUNROE ROAD/CARONI SAVANNAH				
MAHABIR, SIMEON TIMOTHY DASS, ANTHONY L. RAMKISSOON, KRISHNA HASRANAH, LYNCIA REJECTED BALLOTS	I.L.P U.N.C IND. P.N.M	2,161 1,657 77 70 7	54.41 41.72 1.94 1.76 0.18	504
TOTAL VOTES CAST		3,972	100.00	
REGIONAL CORPORATION OF DIEGO MARTIN				
CHAGUARAMAS/POINT CUMANA				
SLATER, ENROY DAVID, ZAYD JOSEPH, VANESSA BRADLEY, MARLON ANTHONY FRANCIS, ROGER MONSEGUE, KIZZY AYESHA JOSEPH, CHERRYL JOB, JONATHAN KEVIN REJECTED BALLOTS	P.N.M. I.L.P C.O.P NNV IND. MSJ SEERS IND.	2,255 373 189 82 77 42 15 13	73.86 12.22 6.19 2.69 2.52 1.38 0.49 0.43	1882
TOTAL VOTES CAST		3,053	100.01	
GLENCOE/GOODWOOD/LA PUERTA				
ALONZO, MICHAEL ALI, ANGELO GOODRIDGE, PENELOPE NATALIE REJECTED BALLOTS	P.N.M. C.O.P I.L.P	1,842 733 558 19	58.44 23.26 0.60	1109
TOTAL VOTES CAST		3,152	82.30	

				l
ELECTORAL DISTRICT	PARTY AFFILIATION	VOTES CAST FOR CANDIDATES	PERCENTAGE OF VOTES CAST FOR CANDIDATES	MAJORITY OF FIRST OVER SECOND
REGIONAL CORPORATION OF DIEGO MARTIN CONT'D				
COVIGNE/RICHPLAIN				
CHRISTOPHER, KATTY-ANN LAWRENCE, ANGELA HILTON, HENRY REJECTED BALLOTS	P.N.M. I.L.P C.O.P	2,130 557 215 13	73.07 19.11 7.38 0.45	1573
TOTAL VOTES CAST		2,915	100.01	
DIAMONDVALE				
LA TOUCHE, GAIL DONNA BEARD, KIRK G. MARS, ROCKEY REJECTED BALLOTS	P.N.M. I.L.P C.O.P	2,317 561 398 11	70.49 17.07 12.11 0.33	1756
TOTAL VOTES CAST		3,287	100.00	
BAGATELLE/BLUE BASIN				
LEWIS, JOSEPH MARAJ, LISA STEWART, WILLIAM MICHAEL REJECTED BALLOTS	P.N.M C.O.P I.L.P	2,026 617 612 18	61.90 18.85 18.70 0.55	1409
TOTAL VOTES CAST		3,273	100.00	
ST. LUCIEN/CAMERON HILL				
MENDEZ, CATHERINE LETREN, ANNE EVANGELIST-HUGGINS, MARGARET REJECTED BALLOTS	P.N.M I.L.P C.O.P	1,990 756 399 11	63.05 23.95 12.64 0.35	1234
TOTAL VOTES CAST		3,156	99.99	
MOKA/BOISSIERE NO. 2				
MENDEZ, RICHARD LETREN, BERNADETTE PAULA CUNNINGHAM-MARSHALL, JOANNE REJECTED BALLOTS	P.N.M I.L.P C.O.P	1,604 610 483 14	59.17 22.50 0.52	994
TOTAL VOTES CAST		2,711	100.00	

ELECTORAL DISTRICT	PARTY AFFILIATION	VOTES CAST FOR CANDIDATES	PERCENTAGE OF VOTES CAST FOR CANDIDATES	MAJORITY OF FIRST OVER SECOND
REGIONAL CORPORATION OF DIEGO MARTIN CONT'D				
MORNE COCO/ALYCE GLEN				
BENOIT, ROBERT ERNEST MURRAY, PHILLIP BATTOO, EDWARD WILLIAM REJECTED BALLOTS	P.N.M I.L.P C.O.P	1,972 500 447 10	67.33 17.07 15.26 0.34	1472
TOTAL VOTES CAST		2,929	100.00	
PETIT VALLEY/COCORITE				
LONG, ROXANNE REID, RICHARD JONES, KATHY ANN REJECTED BALLOTS	P.N.M I.L.P C.O.P	1,886 668 321 9	65.40 23.16 11.13 0.31	1218
TOTAL VOTES CAST		2,884	100.00	
BELLEVUE/BOISSIERE NO. 1				
SOLOMON, KERN DEON RODRIGUEZ, SUSAN ELENIA SIMMONS, HILLERY REJECTED BALLOTS	P.N.M. I.L.P C.O.P	1,952 422 327 14	71.90 15.54 12.04 0.52	1530
TOTAL VOTES CAST		2,715	100.00	
REGIONAL CORPORATION OF SAN JUAN/LAVENTILLE MARACAS BAY/SANTA CRUZ/ LA FILLETTE				
LARA, LYNDON DIAZ, RICHARDSON RAMDEEN, GEEWAN REJECTED BALLOTS	P.N.M. U.N.C I.L.P	2,525 673 648 23	65.26 17.39 16.75 0.59	1852
TOTAL VOTES CAST		3,869	99.99	
FEBEAU/BOURG MULATRESSE			-	
COKER, ELDON CELESTINE, ROGER CHARLES WORRELL, GAIL REJECTED BALLOTS	P.N.M I.L.P U.N.C	2,134 1,005 190 15	63.82 30.05 0.45	1129
TOTAL VOTES CAST		3,344	100.00	

ELECTORAL DISTRICT	PARTY AFFILIATION	VOTES CAST FOR CANDIDATES	PERCENTAGE OF VOTES CAST FOR CANDIDATES	MAJORITY OF FIRST OVER SECOND
REGIONAL CORPORATION OF SAN JUAN/LAVENTILLE CONT'D				
MORVANT				
LAMBKIN, FRANZ BUCCHAN, KERWIN FRANCIS, KATHY ANN REJECTED BALLOTS	P.N.M. I.LP U.N.C	2,352 560 112 19	77.29 18.40 3.68 0.62	1792
TOTAL VOTES CAST		3,043	99.99	
CALEDONIA/UPPER MALICK				
ANTOINE, KWESI JONES, CHRISTA QUASHIE, NIGEL REJECTED BALLOTS	P.N.M. I.L.P U.N.C	2,257 575 345 12	70.77 18.03 10.82 0.38	1682
TOTAL VOTES CAST		3,189	100.00	
ST. ANNS/CASCADE/ MON REPOS WEST				
JONES, SHERWYN DEXTER PREUDHOMME, KENRICK ROBINSON, DENISE ANN REJECTED BALLOTS	P.N.M I.L.P U.N.C	2,281 745 255 14	69.23 22.61 7.74 0.42	1536
TOTAL VOTES CAST		3,295	100.00	
ST. BARB'S/CHINAPOO		-		
ALEXANDER, JASON C. RODRIGUEZ, HUGH MAPP, RUSENA REJECTED BALLOTS	P.N.M. I.L.P U.N.C	2,139 319 112 13	82.81 12.35 4.34 0.50	1820
TOTAL VOTES CAST		2,583	100.00	
BEETHAM/PICTON				
AUDAIN, AKIL FRANCIS, ANDERSON WILFRED JONES, ELVON REJECTED BALLOTS	P.N.M. I.L.P U.N.C	2,044 567 122 9	74.54 20.68 4.45 0.33	1477
TOTAL VOTES CAST		2,742	100.00	

		T		
ELECTORAL DISTRICT	PARTY AFFILIATION	VOTES CAST FOR CANDIDATES	PERCENTAGE OF VOTES CAST FOR CANDIDATES	MAJORITY OF FIRST OVER SECOND
REGIONAL CORPORATION OF SAN JUAN/LAVENTILLE CONT'D				
SUCCESS/TROU MACAQUE				
GRIFFITH-GORDON, ADANNA S.	P.N.M.	2,459	82.60	
HOLDIP, TRENT SCOTT, GEORGIA	I.L.P U.N.C	431 80	14.48 2.69	2028
REJECTED BALLOTS		7	0.24	
TOTAL VOTES CAST		2,977	100.01	
ARANGUEZ/WARNER VILLAGE				
JAGESSAR, SHELDON HEMRAJ	U.N.C.	3,048	60.13	
HARRYPERSAD, RAVI	I.L.P	1,189	23.46	1859
DIAL, GOBIN REJECTED BALLOTS	P.N.M	808 24	15.94 0.47	
		- N	500.50	
TOTAL VOTES CAST		5,069	100.00	
BARATARIA				
BRUNO, PERNELL TROY	P.N.M	2,130	49.37	
MAHABIR, VIJAY ANTHONY	U.N.C	1,406	32.59	724
MARK, LAWRENCE REJECTED BALLOTS	I.L.P	771 7	17.87 0.16	
TOTAL VOTES CAST		4,314	99.99	
PETIT BOURG/MOUNT LAMBERT/ CHAMPS FLEURS				,
CARMINO, BRITT	P.N.M.	2,864	68.37	
PEREZ, BRENT	I.L.P	801	19.12	2063
AHING, JAMILA TOMMY-DABREO, CASSANDRA	U.N.C MSJ	454 61	10.84 1.46	
REJECTED BALLOTS		9	0.21	
TOTAL VOTES CAST		4,189	100.00	
SAN JUAN EAST				
JOHN, RAPHAEL ADOLPHUS	P.N.M.	1,621	36.10	
SAMAROO-DOOKHAN, PREMABHAKTI	U.N.C	1,616	35.99	5
RAMSUNDAR, MERVIN RAVI REJECTED BALLOTS	I.L.P	1,134 119	25.26 2.65	
TOTAL VOTES CAST		4,490	100.00	

ELECTORAL DISTRICT	PARTY AFFILIATION	VOTES CAST FOR CANDIDATES	PERCENTAGE OF VOTES CAST FOR CANDIDATES	MAJORITY OF FIRST OVER SECOND
REGIONAL CORPORATION OF SAN JUAN/LAVENTILLE CONT'D				
SAN JUAN WEST				
JOHNSON., JODI THOMAS, LINSING GIBBS, DEBRA REJECTED BALLOTS	P.N.M I.L.P U.N.C	2,502 710 541 11	66.47 18.86 14.37 0.29	1792
TOTAL VOTES CAST		3,764	99.99	
REGIONAL CORPORATION OF TUNAPUNA/PIARCO				
MARACAS/SANTA MAGARITA				
GONZALES, MARTIN SEAN MATAMORO, MARIA	P.N.M I.L.P	2,860 1,193	56.62 23.62	1667
POLLARD, NILE CUMBERBATCH, SHARON	C.O.P MSJ	855 118	16.93 2.34	
REJECTED BALLOTS		25	0.49	
TOTAL VOTES CAST		5,051	100.00	
AUZONVILLE/TUNAPUNA				
FORDE, ESMOND IRVING EDWARDS, CHARLENE	P.N.M. I.L.P	3,516 862	68.36 16.76	2654
SHARPE, ALICIA REJECTED BALLOTS	C.O.P	743 22	14.45 0.43	
TOTAL VOTES CAST		5,143	100.00	
CUREPE/PASEA				
SEERAM, ANITA	C.O.P I.L.P	1,832 1,485	40.18 32.57	347
SOOKDEO, ROSANNA PETERS, NATALIE REJECTED BALLOTS	P.N.M	1,465 1,236 7	27.11 0.15	U-11
NEULO ILD DALLO IO			0.10	
TOTAL VOTES CAST		4,560	100.01	
CAURA/PARADISE/TACARIGUA				
THOMAS, AARON	P.N.M. C.O.P	2,278 1,731	44.29 33.66	547
BARATH, SOOKDEO PRAKASH DHORAY, SUZY ROHINI	I.L.P IND.	1,731 1,071 52	20.82 1.01	V 11
RAMPERSAD, LOUL REJECTED BALLOTS	IND.	11	0.21	
TOTAL VOTES CAST		5,143	99.99	

	1			
ELECTORAL DISTRICT	PARTY AFFILIATION	VOTES CAST FOR CANDIDATES	PERCENTAGE OF VOTES CAST FOR CANDIDATES	MAJORITY OF FIRST OVER SECOND
REGIONAL CORPORATION OF TUNAPUNA/PIARCO CONT'D				
MACOYA/TRINCITY				
WARRICK, JOEL ERROL BOODOO, RIA CHOON, ANEELA BINDA ANDREWS, EARL REJECTED BALLOTS	P.N.M. C.O.P I.L.P MSJ	3,107 1,305 878 111 16	57.36 24.09 16.21 2.05 0.30	1802
REJECTED BALLOTS		10	0.30	
TOTAL VOTES CAST	0	5,417	100.01	
FIVE RIVERS/LOPINOT				
BARTHOLOMEW, TOVA LIN SEBASTIEN, JANELLE PETRA WENDY BISHOP, DIANNE REJECTED BALLOTS	P.N.M I.L.P C.O.P	2,575 1,657 1,142 14	47.79 30.75 21.20 0.26	918
TOTAL VOTES CAST		5,388	100.00	
BON AIR/AROUCA/CANE FARM				
LEACOCK, PAUL JASON MAHARAJ, CHRISHAN HARDING, RALPH REJECTED BALLOTS	P.N.M I.L.P C.O.P	3,822 804 464 13	74.90 15.76 0.25	3018
TOTAL VOTES CAST		5,103	90.91	
VALSAYN /ST. JOSEPH				
CHAN PAK, MARCIA ANGELA RAMSARAN-AUGUSTINE, SEEMA SINGH, SHALISHA REJECTED BALLOTS	P.N.M C.O.P I.L.P	1,912 1,756 1,418 14	37.49 34.43 27.80 0.27	156
TOTAL VOTES CAST		5,100	100.00	
KELLY VILLAGE/WARRENVILLE				
CHAN, RENEERA SITRAM, GAYANAND LALL, DANIEL REJECTED BALLOTS	I.L.P C.O.P P.N.M	2,254 2,223 421 13	45.90 45.27 8.57 0.26	31
TOTAL VOTES CAST		4,911	100.00	

ELECTORAL DISTRICT	PARTY AFFILIATION	VOTES CAST FOR CANDIDATES	PERCENTAGE OF VOTES CAST FOR CANDIDATES	MAJORITY OF FIRST OVER SECOND
REGIONAL CORPORATION OF TUNAPUNA/PIARCO CONT'D ST. AUGUSTINE SOUTH/PIARCO/ST. HELENA				
MUTTOO, ISHWAR SEERAM, RON FERDINAND, ANGELO LEONARDO REJECTED BALLOTS	C.O.P I.L.P P.N.M	2,840 1,949 446 15	54.10 37.12 8.50 0.29	891
TOTAL VOTES CAST		5,250	100.01	
MAUSICA/MALONEY				
SAM, STEVEN CHARLES, CHRISTOPHER JACKSON JOHN, JOSIMAR REJECTED BALLOTS	P.N.M. I.L.P C.O.P	3,701 774 358 18	76.29 15.96 7.38 0.37	2927
TOTAL VOTES CAST		4,851	100.00	
LA FLORISSANTE/CLEAVER				
GARNER, JUDY BETTY-ANN PIERRE-FRANCIS, LAUREN DURITY, KIZZYANN REJECTED BALLOTS	P.N.M I.L.P C.O.P	3,161 1,034 717 15	64.16 20.99 14.55 0.30	2127
TOTAL VOTES CAST		4,927	100.00	
D'ABADIE/CARAPO				
LA GUERRE, DEREK A. ROMAIN, DOMINIC KEVON NICHOLAS ROOPNARINE, J-LYNN REJECTED BALLOTS	P.N.M I.L.P C.O.P	2,831 1,115 807 12	59.41 23.40 16.94 0.25	1716
TOTAL VOTES CAST	-	4,765	100.00	
BLANCHISSEUSE/SANTA ROSA				
JOHNSON, HYACINTH MARTIN, SHAWN PHILMORE MOOTERAM, ANDREW REJECTED BALLOTS	P.N.M I.L.P C.O.P	2,690 1,043 556 13	62.53 24.24 12.92 0.30	1647
TOTAL VOTES CAST		4,302	99.99	

		1		
ELECTORAL DISTRICT	PARTY AFFILIATION	VOTES CAST FOR CANDIDATES	PERCENTAGE OF VOTES CAST FOR CANDIDATES	MAJORITY OF FIRST OVER SECOND
REGIONAL CORPORATION OF TUNAPUNA/PIARCO CONT'D				
WALLERFIELD/LA HORQUETTA				
ROBINSON, KWASI FARRIER-ANDREWS, MARCIA SUZANNE HOLDER DE SILVA, BERTIE ADRIAN REJECTED BALLOTS	P.N.M. I.L.P C.O.P	3,232 804 411 9	72.53 18.04 9.22 0.20	2428
TOTAL VOTES CAST		4,456	99.99	
REGIONAL CORPORATION OF SANGRE GRANDE				
TOCO/FISHING POND				
RONDON, MARTIN GLAUD, AVIN LINCOLN, GLENROY LEARIE REJECTED BALLOTS	P.N.M. U.N.C I.L.P	1,421 539 417 6	59.63 22.62 17.50 0.25	882
TOTAL VOTES CAST		2,383	100.00	
SANGRE GRANDE NORTHEAST				
HEATH, LORRAINE CHARLES, CRYSTAL ADAELE DAVID, AFTAN REJECTED BALLOTS	P.N.M I.L.P U.N.C	1,769 844 667 7	53.82 25.68 20.29 0.21	925
TOTAL VOTES CAST		3,287	100.00	
VALENCIA				
GILL, SIMONE TURNYKA DE SILVA, SHANE FRANCOIS, ANDREW MARK REJECTED BALLOTS	P.N.M I.L.P U.N.C	1,399 1,062 469 67	46.68 35.44 15.65 2.24	337
TOTAL VOTES CAST		2,997	100.01	
VEGA DE OROPOUCHE				
LAKHAN, RAVI RAMPERSAD, DARYL DIAZ-THOMAS, MICHELLE REJECTED BALLOTS	U.N.C. P.N.M I.L.P	1,168 975 911 12	38.10 31.80 29.71 0.39	193
TOTAL VOTES CAST		3,066	100.00	

ELECTORAL DISTRICT	PARTY AFFILIATION	VOTES CAST FOR CANDIDATES	PERCENTAGE OF VOTES CAST FOR CANDIDATES	MAJORITY OF FIRST OVER SECOND
REGIONAL CORPORATION OF SANGRE GRANDE CONT'D				
CUMUTO/TAMANA BHAGALOO, RAJCOOMAR ALI, HAZRAT BESAI, ZALINA REJECTED BALLOTS	U,N,C P.N.M I.L.P	1,700 1,100 764 11	47.55 30.77 21.37 0.31	600
TOTAL VOTES CAST		3,575	100.00	
MANZANILLA LOCHAN, BHARATH BARRY SOODEEN, ANNAND PHILLIP, KENWYN CLYDE REJECTED BALLOTS	P.N.M U.N.C I.L.P	1,179 1,100 868 16	37.27 34.78 27.44 0.51	79
TOTAL VOTES CAST		3,163	100.00	
SANGRE GRANDE SOUTH HARRIS, PATRICIA DEBBIE-ANN SUEPAUL, KENNICK A. ALI, AZIM REJECTED BALLOTS	U.N.C. I.L.P P.N.M	1,229 1,121 1,003 15	36.49 33.28 29.78 0.45	226
TOTAL VOTES CAST		3,368	100.00	
SANGRE GRANDE NORTHWEST THOMAS, ALICIA MARAJ, DYANAN LUCESS, QUINCY DAMIAN REJECTED BALLOTS	P.N.M U.N.C I.L.P	1,159 925 813 10	39.87 31.82 27.97 0.34	234
TOTAL VOTES CAST		2,907	100.00	
REGIONAL CORPORATION OF MAYARO/RIO CLARO BICHE/CHARUMA RAM, GLEN GABRIEL, ALEXANDER ALI, MONALEIZA J. REJECTED BALLOTS	U.N.C. I.L.P P.N.M.	1,754 521 435 14	64.39 19.13 15.97 0.51	1,233
TOTAL VOTES CAST		2,724	100.00	

ELECTORAL DISTRICT	PARTY AFFILIATION	VOTES CAST FOR CANDIDATES	PERCENTAGE OF VOTES CAST FOR CANDIDATES	MAJORITY OF FIRST OVER SECOND
				OVER GEOORD
REGIONAL CORPORATION OF MAYARO/RIO CLARO CONT'D				
RIO CLARO SOUTH/CAT'S HILL				
NAGASSAR, RAMKISSOON BAHADOOR, ANIL MOHAMMED, SHAHDEED REJECTED BALLOTS	U.N.C. P.N.M. I.L.P	1,089 1,003 430 18	42.87 39.49 16.93 0.71	86
TOTAL VOTES CAST		2,540	100.00	
RIO CLARO NORTH		_		
RAMDEEN, HAZARIE YATHALI, RAHAMUT WILLIAMS, JOSEPH REJECTED BALLOTS	U.N.C. P.N.M. I.L.P	1,418 671 317 17	58.52 27.69 13.08 0.70	747
TOTAL VOTES CAST		2,423	99.99	
COCAL/MAFEKING				
MAHARAJ, BRINSLEY PANCHOO, CARMEN LYNCH, BARTHOLOMEW REJECTED BALLOTS	P.N.M U.N.C I.L.P	1,029 864 434 10	44.03 36.97 18.57 0.43	165
TOTAL VOTES CAST		2,337	100.00	
ECCLESVILLE				
MOHAMMED, SHAFFIK MAHABIRSINGH, SANKAR SIEUNARINE, KUMAR REJECTED BALLOTS	U.N.C. P.N.M I.L.P	1,505 923 405 10	52.94 32.47 14.25 0.35	582
TOTAL VOTES CAST		2,843	100.01	
MAYARO/GUAYAGUAYARE		_	_	
JAMES, KYRON FABIAN ONIQUE COZIER, RAYMOND OMALO, ROXANNE REJECTED BALLOTS	P.N.M U.N.C. I.L.P	1,334 763 325 17	54.69 31.28 13.33 0.70	571
TOTAL VOTES CAST		2,439	100.00	

		-		
ELECTORAL DISTRICT	PARTY AFFILIATION	VOTES CAST FOR CANDIDATES	PERCENTAGE OF VOTES CAST FOR CANDIDATES	MAJORITY OF FIRST OVER SECOND
REGIONAL CORPORATION OF COUVA/TABAQUITE/TALPARO				
FREEPORT/CHICKLAND				
BALIRAM, ANIL SEUNARINE, IAN CHARLES-JULIEN, FUNISA J. REJECTED BALLOTS	U.N.C. I.L.P P.N.M	2,725 1,990 307 17	54.08 39.49 6.09 0.34	735
TOTAL VOTES CAST		5,039	100.00	
ST. MARY'S/CARLSEN FIELD				
RAMSINGH-ABDOOL, SANDRA PARAGSINGH, ADESH CHRISTOPHER, PATRINA M.R. REJECTED BALLOTS	U.N.C. I.L.P P.N.M	1,862 1,468 919 17	43.65 34.41 21.54 0.40	394
TOTAL VOTES CAST		4,266	100.00	
BALMAIN/CALCUTTA NO.2				
SOLOMON-RAMESAR, ARELENE S. SEEPERSAD, INDARJIT RAGOONANAN, NEIL REJECTED BALLOTS	U.N.C. I.L.P P.N.M	2,527 1,596 1,136 7	47.99 30.31 21.57 0.13	931
TOTAL VOTES CAST		5,266	100.00	
CARLI BAY/CALCUTTA NO.3/MC BEAN				
SEEPERSAD, ALLAN PHILLIP, CINTRA BOWLAH, NANDA REJECTED BALLOTS	U.N.C. I.L.P P.N.M	2,715 1,730 1,366 11	46.63 29.71 23.46 0.19	985
TOTAL VOTES CAST		5,822	99.99	
PERSEVERANCE/WATERLOO				
PERSAD, DUBRAJ MOHAMMED, EVEROLD DEYAL, DEONARINE REJECTED BALLOTS	U.N.C. I.L.P P.N.M	2,559 1,567 797 12	51.85 31.75 16.15 0.24	992
TOTAL VOTES CAST		4,935	99.99	

ELECTORAL DISTRICT	PARTY AFFILIATION	VOTES CAST FOR CANDIDATES	PERCENTAGE OF VOTES CAST FOR CANDIDATES	MAJORITY OF FIRST OVER SECOND
REGIONAL CORPORATION OF COUVA/TABAQUITE/TALPARO CONT'D				
CALIFORNIA/POINT LISAS				
MOHAMMED, ALIF RODNEY ALI, IMSHAN RAMKISSOON, STEPHEN REJECTED BALLOTS	P.N.M U.N.C I.L.P	2,159 1,991 1,001 10	41.83 38.58 19.40 0.19	168
TOTAL VOTES CAST		5,161	100.00	
BRECHIN CASTLE/ESPERANZA				
GOPAUL, GANGARAM MAHARAJ, HARRYNATH ALI, HADEED REJECTED BALLOTS	U.N.C. P.N.M. I.L.P	2,629 1,149 1,260 20	51.98 22.72 24.91 0.40	1480
TOTAL VOTES CAST		5,058	100.01	
CLAXTON BAY/POINTE-A-PIERRE				
KHAN-MOHAMMED, SHAZEEDA NADIA LEWIS, ENOCH MARK-BASCOMBE, PATRINA REJECTED BALLOTS	U.N.C. P.N.M. I.L.P	2,476 1,804 1,136 15	45.59 33.22 20.92 0.28	672
TOTAL VOTES CAST		5,431	100.01	
CARATAL/TORTUGA				
POORAN MAHARAJ, SURESH WATSON, SETHJEARD KOWLESSAR, RISHI REJECTED BALLOTS	U.N.C. P.N.M. I.L.P	2,431 1,115 1,000 13	53.32 24.46 21.93 0.29	1316
TOTAL VOTES CAST		4,559	100.00	
LAS LOMAS/SAN RAFAEL				
SAROOP, DHANRAJ MOHAMMED, ANGIE PATHRON, CANDIDA CAMELLIA REJECTED BALLOTS	U.N.C. I.L.P P.N.M.	1,979 1,580 588 10	47.61 38.01 0.24	399
TOTAL VOTES CAST		4,157	85.86	

		·		
ELECTORAL DISTRICT	PARTY AFFILIATION	VOTES CAST FOR CANDIDATES	PERCENTAGE OF VOTES CAST FOR CANDIDATES	MAJORITY OF FIRST OVER SECOND
REGIONAL CORPORATION OF COUVA/TABAQUITE/TALPARO CONT'D				
LONGDENVILLE/TALPARO				
RAMPERSAD, RYAN MOHAMMED, CHARMON JEANELLE GOODING, RENIE REJECTED BALLOTS	U.N.C. I.L.P P.N.M	2,028 1,356 1,254 6	43.67 29.20 27.00 0.13	672
TOTAL VOTES CAST		4,644	100.00	
GASPARILLO/BONNE AVENTURE				
ALI, SAFRAZ NAVEED SEEGOBIN, DEORAJ GRANT, WENDELL REJECTED BALLOTS	U.N.C. P.N.M. I.L.P	2,353 1,462 892 19	49.79 30.94 18.87 0.40	891
TOTAL VOTES CAST		4,726	100.00	
PIPARO/SAN PEDRO/TABAQUITE		3.0 MACA		
AWONG, HENRY PERSAD-MOHAMMED, FARALEE FOGARO, VINDRA REJECTED BALLOTS	U.N.C. I.L.P P.N.M	2,317 1,475 803 8	50.34 32.04 17.45 0.17	842
TOTAL VOTES CAST		4,603	100.00	
CAPARO/MAMORAL				
FRANCIS, NEIL MIGUEL, ANGUS MANSANO, RICARDDO REJECTED BALLOTS	U.N.C. I.L.P P.N.M	2,010 1,615 671 11	46.67 37.50 15.58 0.26	395
TOTAL VOTES CAST		4,307	100.00	
REGIONAL CORPORATION OF PENAL/DEBE				
PALMISTE/HERMITAGE				
HALL, ROLAND BIPTAR, HARRY SOOKOO, CHARRAN KRISHNA REJECTED BALLOTS	U.N.C. P.N.M. I.L.P	1,869 1,177 720 8	49.52 31.19 19.08 0.21	692
TOTAL VOTES CAST		3,774	100.00	

ELECTORAL DISTRICT	PARTY AFFILIATION	VOTES CAST FOR CANDIDATES	PERCENTAGE OF VOTES CAST FOR CANDIDATES	MAJORITY OF FIRST OVER SECOND
REGIONAL CORPORATION OF PENAL/DEBE CONT'D				
LA FORTUNE				
LAL, SHELDON RAMBHAROSE, CLIFFORD BYNOE, ANSELM REJECTED BALLOTS	U.N.C. P.N.M. I.L.P	1,888 1,123 675 10	51.08 30.38 18.26 0.27	765
TOTAL VOTES CAST		3,696	100.00	
BRONTE				
JULIEN, BRIAN N. BROWNE-ALLAH, ADRINA KERIN QUAMMIE, GERARD ADRIAN DAVE REJECTED BALLOTS	U.N.C. I.L.P P.N.M.	2,414 859 439 10	64.86 23.08 11.79 0.27	1975
TOTAL VOTES CAST		3,722	100.00	
DEBE EAST/ L'ESPERANCE/UNION HALL				
JAIMUNGAL-KHAN, MARSHA BRATHWAITE, STEPHEN MENDOZA, CLARANCE GARFIELD R. REJECTED BALLOTS	U.N.C. P.N.M. I.L.P	2,342 1,050 935 14	53.95 24.19 0.32	1292
TOTAL VOTES CAST		4,341	78.46	
DEBE WEST				
RAMPERSAD, VIJAY DEVANAND MOONAN, THAKOOR RAMNATH, RAJESH REJECTED BALLOTS	U.N.C. I.L.P P.N.M.	2,940 654 91 8	79.61 17.71 2.46 0.22	2849
TOTAL VOTES CAST		3,693	100.00	
PENAL				
BOODRAM, SHANTY KOYLASS, CECIL BRIDGELAL, DEODATH REJECTED BALLOTS	U.N.C. P.N.M. I.L.P	2,145 633 549 8	64.32 18.98 16.46 0.24	1512
TOTAL VOTES CAST		3,335	100.00	

	I	I		
ELECTORAL DISTRICT	PARTY AFFILIATION	VOTES CAST FOR CANDIDATES	PERCENTAGE OF VOTES CAST FOR CANDIDATES	MAJORITY OF FIRST OVER SECOND
REGIONAL CORPORATION OF PENAL/DEBE CONT'D				
BARRACKPORE WEST				
SOOKOO, PREMCHAND	U.N.C.	3,287	82.61	****
COLLIN, KARISSA REJECTED BALLOTS	I.L.P	667 25	16.76 0.63	2620
TOTAL VOTES CAST		3,979	100.00	
ROCHARD/BARRACKPORE EAST				
RAMLAKHAN, VISHNU	U.N.C.	2,961	82.07	
MITCHELL-KHAN, PATRICIA LYSTRA	I.L.P	535	14.83	2426
ALLADIN, VEENA REJECTED BALLOTS	P.N.M	96 16	2.66 0.44	
TOTAL VOTES CAST		3,608	100.00	
QUINAM/MORNE DIABLO				
RAMNATH, DIPTEE	U.N.C.	3,363	74.32	
PERSADIE, MARIO LINCOLN	P.N.M	577	12.75	2786
BABOOLAL, RENATA REJECTED BALLOTS	I.L.P	569 16	12.57 0.35	
			W (2009)	
TOTAL VOTES CAST		4,525	100.00	
REGIONAL CORPORATION OF PRINCES TOWN				
REFORM/MANAHAMBRE				
KARAPAN, RAMESH	U.N.C.	1,746	50.71	
GARIB, TERRY	P.N.M.	1,002	29.10	744
HART, JUDY BARBARA REJECTED BALLOTS	I.L.P	683 12	19.84 0.35	
REJECTED BALLOTS		12	0.33	
TOTAL VOTES CAST		3,443	100.00	
BEN LOMOND/HARDBARGAIN/ WILLIAMSVILLE				
SOOKHOO, VASHTI	U.N.C.	2,262	61.94	4 600
SINGH, KRISHNA NORTON, MILLICENT	I.L.P P.N.M.	974 408	26.67 11.17	1,288
REJECTED BALLOTS	,	8	0.22	
TOTAL VOTES CAST		3,652	100.00	

ELECTORAL DISTRICT	PARTY AFFILIATION	VOTES CAST FOR CANDIDATES	PERCENTAGE OF VOTES CAST FOR CANDIDATES	MAJORITY OF FIRST OVER SECOND
REGIONAL CORPORATION OF PRINCES TOWN CONT'D ST. JULIEN/PRINCES TOWN NORTH				
LATCHMI NARINE, RAMDHAN LUTCHMAN, ALVIN MOORE, PATRICK REJECTED BALLOTS	U.N.C. I.L.P P.N.M	1,627 811 746 7	50.99 25.42 23.38 0.22	816
TOTAL VOTES CAST		3,191	100.00	
CORINTH/CEDAR HILL				
PREMCHAND, STEVE SHAWN THOMPSON, RICHARD RAMADHAR, BASDAYE REJECTED BALLOTS	U.N.C. P.N.M. I.L.P	1,961 746 731 18	56.74 21.59 21.15 0.52	
TOTAL VOTES CAST		3,456	100.00	
INVERNESS/PRINCES TOWN SOUTH MATHURA, DERYCK DENZYL CRAWFORD, JOY JOHN, TRICIA ANNE RACHEL REJECTED BALLOTS	U.N.C. P.N.M. I.L.P	1,523 998 745 7	46.53 30.49 22.76 0.21	525
TOTAL VOTES CAST		3,273	100.00	
NEW GRANT/TABLELAND ROOPNARINE, GOWRIE NARINE ADOLPHUS, DAVID BAJNATHSINGH, AVANISH REJECTED BALLOTS	U.N.C. P.N.M. I.L.P	1,864 826 776 24	53.41 23.67 22.23 0.69	1038
TOTAL VOTES CAST		3,490	100.00	
HINDUSTAN/ST. MARY'S				
MENDEZ, NATALIA POORANLAL, USHA FLAVINNEY, WILTON MOORE LUCES, WILMA REJECTED BALLOTS	P.N.M U.N.C I.L.P SEERS	1,892 1,679 602 15 23	44.93 39.87 14.30 0.36 0.55	213
TOTAL VOTES CAST		4,211	100.01	

		Γ		
ELECTORAL DISTRICT	PARTY AFFILIATION	VOTES CAST FOR CANDIDATES	PERCENTAGE OF VOTES CAST FOR CANDIDATES	MAJORITY OF FIRST OVER SECOND
REGIONAL CORPORATION OF PRINCES TOWN CONT'D				
LENGUA/INDIAN WALK SALAMAT, HANIFF MOHAMMED, SHAZRUDEEN KHAN, SULTAN COOPER-KERNAHAN, RHONDA REJECTED BALLOTS	P.N.M. U.N.C I.L.P SEERS	1,872 1,222 621 13 23	49.91 32.58 16.56 0.35 0.61	650
TOTAL VOTES CAST		3,751	100.01	
FIFTH COMPANY				
MOHAMMED, RAFI MOHAMMED, ASHMEED HOSEIN, NADIR REJECTED BALLOTS	U.N.C. I.L.P P.N.M.	2,210 865 801 7	56.91 22.28 20.63 0.18	1,345
TOTAL VOTES CAST		3,883	100.00	
MORUGA GONZALES, PHILLIP WILLIAMS, KENWIN BAPTISTE, ANTHONY REJECTED BALLOTS	U.N.C. P.N.M I.L.P	1,843 1,833 500 17	43.95 43.72 11.92 0.41	10
TOTAL VOTES CAST		4,193	100.00	
REGIONAL CORPORATION OF SIPARIA AVOCAT/SAN FRANCIQUE NORTH BULLOCK, RAJWANTEE SOOKRAM, SEUKARAN TOYKAM, TRICIA KALOUTIE	U.N.C. I.L.P P.N.M.	2,397 828 646	61.62 21.29 16.61	1,569
REJECTED BALLOTS		19	0.49	.,,
TOTAL VOTES CAST		3,890	100.01	
SIPARIA EAST/SAN FRANCIQUE SOUTH				
DOODNATH, LEO CHRISTIANI WHARWOOD, UTILDA EMMA ROGERS, CHRISTINE-ANNE FLORETTA REJECTED BALLOTS	U.N.C. P.N.M I.L.P	1,983 1,697 592 16	46.25 39.58 13.81 0.37	286
TOTAL VOTES CAST		4,288	100.01	

		ı		
ELECTORAL DISTRICT	PARTY AFFILIATION	VOTES CAST FOR CANDIDATES	PERCENTAGE OF VOTES CAST FOR CANDIDATES	MAJORITY OF FIRST OVER SECOND
REGIONAL CORPORATION OF SIPARIA CONT'D				
SIPARIA WEST/FYZABAD				
ALEXANDER, MAURICE MAYRHOO, DOODNATH BROWN, ALSTON BRIAN REJECTED BALLOTS	P.N.M U.N.C I.L.P	1,717 1,463 591 7	45.45 38.72 15.64 0.19	254
TOTAL VOTES CAST		3,778	100.00	
MON DESIR				
BOWRIN, DERYCK COLLIN ARCHIE, RANDOLPH SUPERSAD, ROGER REJECTED BALLOTS	U.N.C. P.N.M I.L.P	1,861 1,281 668 10	48.72 33.53 17.49 0.26	580
TOTAL VOTES CAST		3,820	100.00	
OTAHEITE/ROUSILLAC				
RAMADHARSINGH, CHANARDAYE MAHARAJ, ANAND BISSOON, KRISHANAND REJECTED BALLOTS	U.N.C. P.N.M. I.L.P	1,944 1,484 926 15	44.50 33.97 0.34	460
TOTAL VOTES CAST		4,369	78.81	
BRIGHTON/VESSIGNY				
DEBESETTE, GERALD EDMUND, SHAWN FRANCIS, CHARMAINE EDWARDS, PATRICE TRICIA REJECTED BALLOTS	P.N.M. I.L.P U.N.C. MSJ	2,248 539 362 166 15	67.51 16.19 10.87 4.98 0.45	1,709
TOTAL VOTES CAST		3,330	100.00	
CEDROS				
SEWNAL, RAMESH NURSE, LYVON JOSEPH, DENISE CHERYL REJECTED BALLOTS	U.N.C. I.L.P P.N.M	1,893 909 863 13	51.47 24.71 23.46 0.35	984
TOTAL VOTES CAST		3,678	100.00	

ELECTORAL DISTRICT	PARTY AFFILIATION	VOTES CAST FOR CANDIDATES	PERCENTAGE OF VOTES CAST FOR CANDIDATES	MAJORITY OF FIRST OVER SECOND
REGIONAL CORPORATION OF SIPARIA CONT'D				
ERIN RAMDEO, ARLENE ALEXIS, GODFREY FRANCOIS, JUNIOR SELWYN HENRY, THEOPHILIUS PHILLIP REJECTED BALLOTS	P.N.M. U.N.C. I.L.P MSJ	1,794 637 594 99 8	57.28 20.34 18.97 3.16 0.26	1157
TOTAL VOTES CAST		3,132	100.00	
PALO SECO NEPTUNE, CHRISTINE MOHAMMED, FAROUK MARSHALL, KNOLLY THOMAS, PHILBERT FESTUS L. REJECTED BALLOTS	P.N.M. U.N.C. I.L.P MSJ	2,152 672 623 116 7	60.28 18.82 17.45 3.25 0.20	1480
TOTAL VOTES CAST		3,570	100.00	

LOCAL GOVERNMENT ELECTIONS 2013 APPENDIX VII COMPARISON OF RESULTS OF ELECTIONS FROM 1968 - 2013

Year			County Coun	cils		Municipal Councils			Total Number of	Number of Districts	Total Number of	Number of Votes Cast	Percentage Votes Cast	Number of Votes	Percentage Rejected			
	Contested	Electorate (County Council)	Uncontested	Electorate (County Council)	Total Electorate (County Council)	Contested	Electorate (Municipal)	Uncontested	Electorate (Municipal)	Total Electorate (Municipal)	Districts County Council & Municipal	icts Contested Council County Council	Districts Contested County Council & Municipal & Municipal	Names on List of Electors County Council & Municipal	(Municipal)	Against Municipal Electorate	Rejected	Votes Against Votes Cast (Municipal)
1968	70	332,009	3	25,362	357,371	16	33,594	11	46,314	79,908	100	86	437,279	8,790	26.17%	4	0.05%	
1971	23	107,111	50	268,592	375,703	3	4,881	24	57,714	62,595	100	26	438,298	1,152	23.60%	1	0.09%	
1977	65	409,557	8	99,593	509,150	10	22,987	17	55,266	78,253	100	75	587,403	6,126	26.65%	15	0.24%	
1980	62	384,207	17	162,195	546,402	20	54,386	14	53,218	107,604	113	82	654,006	16,018	29.45%	139	0.87%	
1983	86	626,481			626,481	34	115,919			115,919	120	120	742,400	35,795	30.88%	365	1.02%	
1987	91	737,590			737,590	34	118,888		-	118,888	125	125	856,478	47,438	39.90%	220	0.46%	
1992						139	774,233			774,233	139	139	774,233	307,945	39.77%	3,072	1.00%	
1996						124	816,809			816,809	124	124	816,809	359,020	43.95%	2,761	0.77%	
1999		-		-		124	882,699			882,699	124	124	882,699	341,794	38.72%	3,305	0.97%	
2003						126	855,919		-	855,919	126	126	855,919	324,760	37.94%	1,251	0.39%	
2010		-		-	-	134	998,809			998,809	134	132	998,809	390,369	39.08%	1,334	0.34%	
2013				-	-	136	1,036,731			1,036,731	136	136	1,036,731	452,031	43.60%	1,696	0.38%	

LOCAL GOVERNMENT ELECTIONS, 2013

NAMES, ADDRESSES, OCCUPATIONS AND PARTY AFFILIATIONS OF CANDIDATES NOMINATED FOR EACH ELECTORAL DISTRICT IN COLUMN HEADED "PARTY AFFILIATION." THE ABBREVIATIONS HAVE THE FOLLOWING MEANINGS:-

P.N.M. - PEOPLE'S NATIONAL MOVEMENT

C.O.P. - CONGRESS OF THE PEOPLE

M.S.J. - MOVEMENT FOR SOCIAL JUSTICE

SEERS - SEERS TEAM
U.N.C. - UNITED NATIONAL CONGRESS
I.L.P. - INDEPENDENT LIBERAL PARTY

ELECTORAL DISTRICT	CANDIDATE'S NAME	ADDRESS	OCCUPATION	PARTY AFFILIATION	SYMBOL
MUNICIPAL CORPORATION OF PORT OF SPAIN					
ST. JAMES WEST	KALEISHA DELPECHE WENDELL STEPHEN	14 HARDING PLACE, SIMMONS LANDS, COCORITE 40 QUAMINA STREET, ST. JAMES	ATHLETIC TRAINER BUSINESSMAN	C.O.P. P.N.M.	CIRCLE OF CIRCLES BALISIER FLOWER
ST. JAMES EAST	BALLIRAM RAMSUCHIT JAMEEL BISNATH	26 CHURCH STREET, ST. JAMES 23 JERRY STRETT, ST. JAMES	BUSINESSMAN VECTOR CONTROL OFFICER	C.O.P. P.N.M.	CIRCLE OF CIRCLES BALISIER FLOWER
WOODBROOK	JUNE DONNA DURHAM CLEVELAND PHILLIP GARCIA ELIZABETH WILSON-HOGAN	38, ANA STREET, WOODBROOK NO. 1E WRIGHTSON ROAD, PORT OF SPAIN PORT OF SPAIN	MASSAGE THERAPIST DIRECTOR BUSINESSWOMAN	P.N.M. C.O.P. I.L.P.	BALISIER FLOWER CIRCLE OF CIRCLES A SINGLE SUGAR CANE STALK AT THE LEFT OF A PUMPING JACK ABOVE THE LETTERS ILP ENCLOSED BY TWO CIRCLES
NORTHERN PORT OF SPAIN	RHONDEL ALLEN KERON VALENTINE	APT. 302 D CHARFOED COURTS 26, PICTON STREET	DECK-HAND BUSINESSMAN	C.O.P. P.N.M.	CIRCLE OF CIRCLES BALISIER FLOWER
BELMONT EAST	DARRYL RAJPAUL RUDY ANTHONY RENWICK	37 ST. BARBS ROAD, BELMONT 32 BELMONT VALLEY ROAD, BELMONT	EXECUTIVE DRIVER RETIRED TEACHER	P.N.M. I.L.P.	BALISIER FLOWER A SINGLE SUGAR CANE STALK AT THE LEFT OF A PUMPING JACK ABOVE THE LETTERS ILP ENCLOSED BY TWO CIRCLES
	VENUDE RAJCOOMAR ERROL ALI	BOISSIERE LANE, BELMONT 58, CASCADE ROAD, CASCADE	CHEF BUSINESSMAN	C.O.P. N.J.A.C.	CIRCLE OF CIRCLES CLENCHED FIST WITH SUN IN THE BACKGROUND
BELMONT NORTH AND WEST	FARAI HOVE MASAISAI RALPH MAXIMIN RUTHVEN EDWARDS	38, JERNINGHAM AVENUE, BELMONT 18 BELMONT VALLEY ROAD, BELMONT 58, BELMONT CIRCULAR ROAD	ATTORNEY-AT-LAW ELECTRICIAN OFFICE ASSISTANT	P.N.M. C.O.P. I.L.P.	BALISIER FLOWER CIRCLE OF CIRCLES A SINGLE SUGAR CANE STALK AT THE LEFT OF A PUMPING JACK ABOVE THE LETTERS ILP ENCLOSED BY TWO CIRCLES
SOUTHERN PORT OF SPAIN	KEISHA ARMSTRONG ASWAD DADA GABRIEL HAZEL GUERRA	54-56 GEORGE STREET, PORT OF SPAIN. 34-42 APT. K GEORGE STREET 55 GEORGE STREET PORT OF SPAIN	ADMINISTRATOR SELF EMPLOYED BUSINESSWOMAN	C.O.P. P.N.M. I.L.P.	CIRCLE OF CIRCLES BALISIER FLOWER A SINGLE SUGAR CANE STALK AT THE LEFT OF A PUMPING JACK ABOVE THE LETTERS ILP ENCLOSED BY TWO CIRCLES

LOCAL GOVERNMENT ELECTIONS, 2013

NAMES, ADDRESSES, OCCUPATIONS AND PARTY AFFILIATIONS OF CANDIDATES NOMINATED FOR EACH ELECTORAL DISTRICT IN COLUMN HEADED "PARTY AFFILIATION." THE ABBREVIATIONS HAVE THE FOLLOWING MEANINGS:-

P.N.M. - PEOPLE'S NATIONAL MOVEMENT

C.O.P. - CONGRESS OF THE PEOPLE

M.S.J. - MOVEMENT FOR SOCIAL JUSTICE

SEERS - SEERS TEAM
U.N.C. - UNITED NATIONAL CONGRESS
I.L.P. - INDEPENDENT LIBERAL PARTY

ELECTORAL DISTRICT	CANDIDATE'S NAME	ADDRESS	OCCUPATION	PARTY AFFILIATION	SYMBOL
MUNICIPAL CORPORATION OF PORT OF SPAIN CONTINUED					
EAST DRY RIVER	ANDERSON ANDREWS NEDRA MC CLEAN KESTON CORDNER	4 RILEY TERRACE, EAST DRY RIVER 42 LAVENTILLE ROAD, PORT OF SPAIN BLD. 3 APT. 3-3 HARPE PLACE, EAST DRY RIVER	CONTRACTOR ENTREPRENEUR TECHNICIAN	C.O.P. P.N.M. N.J.A.C.	CIRCLE OF CIRCLES BALISIER FLOWER CLENCHED FIST WITH SUN IN THE BACKGROUND
ST. ANN'S RIVER SOUTH	ALLAN GODWIN SAMUEL	45 CONCESSION ROAD, SEA LOTS	OFFICE ASST.	I.L.P.	A SINGLE SUGAR CANE STALK AT THE LEFT OF A PUMPING JACK ABOVE THE LETTERS ILP ENCLOSED BY TWO CIRCLES
	ASHTINE THOMASON	BLDG. 6 APT 1-3 ST. JOSEPH ROAD, EAST DRY RIVER, PORT OF SPAIN	PROPRIETRESS	P.N.M.	BALISIER FLOWER
	KINSHA WHITE	27, DUNCAN STREET	BUSINESSWOMAN	C.O.P.	CIRCLE OF CIRCLES
ST. ANN'S RIVER CENTRAL	KESTON PRINCE KENO QUINCY ROMEO TREVOR ALFONSO	19 ROSE HILL, EAST DRY RIVER 10, SCHULLER STREET, EAST DRY RIVER APT.1-1 IRVING LANE, EAST DRY RIVER	SELF EMPLOYED UNDERGROUND SWEEPER DIRECTOR	C.O.P. P.N.M. N.J.A.C.	CIRCLE OF CIRCLES BALISIER FLOWER CLENCHED FIST WITH SUN IN THE BACKGROUND
ST. ANN'S RIVER NORTH	HILLAN CADENA MOREAN BRIAN COOPER	7, OXFORD STREET, PORT OF SPAIN 66, GLOSTER LODGE ROAD, GONZALES	SELF EMPLOYED BUSINESSMAN	P.N.M. I.L.P.	BALISIER FLOWER A SINGLE SUGAR CANE STALK AT THE LEFT OF A PUMPING JACK ABOVE THE LETTERS ILP ENCLOSED BY TWO CIRCLES
BELMONT SOUTH	CRYSTAL CAMEJO JENNEL ARLENE YOUNG KWAME JOSEPH	95, GLOSTER LODGE ROAD, GONZALES BLDG. 4 APT. 2-2 BELMONT TERRACE, BELMONT 5, JUBILEE CRESCENT, GONZALES	HUMAN RESOURCE MANAGER OFFICE MANAGER SELF EMPLOYED	C.O.P. P.N.M. I.L.P.	CIRCLE OF CIRCLES BALISIER FLOWER A SINGLE SUGAR CANE STALK AT THE LEFT OF A PUMPING JACK ABOVE THE LETTERS ILP ENCLOSED BY TWO CIRCLES

LOCAL GOVERNMENT ELECTIONS, 2013

NAMES, ADDRESSES, OCCUPATIONS AND PARTY AFFILIATIONS OF CANDIDATES NOMINATED FOR EACH ELECTORAL DISTRICT IN COLUMN HEADED "PARTY AFFILIATION." THE ABBREVIATIONS HAVE THE FOLLOWING MEANINGS:-

P.N.M. - PEOPLE'S NATIONAL MOVEMENT C.O.P. - CONGRESS OF THE PEOPLE M.S.J. - MOVEMENT FOR SOCIAL JUSTICE SEERS - SEERS TEAM U.N.C. - UNITED NATIONAL CONGRESS I.L.P. - INDEPENDENT LIBERAL PARTY

ELECTORAL DISTRICT	CANDIDATE'S NAME	ADDRESS	OCCUPATION	PARTY AFFILIATION	SYMBOL
MUNICIPAL CORPORATION OF SAN FERNANDO					
MARABELLA WEST	GLORIA CALLISTE LA VERNE ALLISON SMITH JENNIFER MARRYSHOW NATALIE MOHAMMED	75 EAST BAYSHORE, MARABELLA 2, RIVERSIDE ROAD 3 THERESA STREET, MARABELLA 87 WEST BAYSHORE, MARABELLA	ENTREPRENEUR WARDSMAID BUSINESSWOMAN STORES CLERK	C.O.P. P.N.M. N.N.V. I.L.P.	CIRCLE OF CIRCLES BALISIER FLOWER A CROWN A SINGLE SUGAR CANE STALK AT THE LEFT OF A PUMPING JACK ABOVE THE LETTERS ILP ENCLOSED BY TWO CIRCLES
MARABELLA EAST	KERN PHILLIP RAMDIN JEREMY JAGROOPSINGH ARNOLD RYAN SOOGRIM	44 UNION PARK ROAD, MARABELLA 105 UNION ROAD, MARABELLA 257 BOODOOSINGH DRIVE, BATTOO AVE., MARABELLA	BUSINESSMAN SENIOR SUPERVISOR TEACHER	C.O.P. I.L.P. P.N.M.	CIRCLE OF CIRCLES A SINGLE SUGAR CANE STALK AT THE LEFT OF A PUMPING JACK ABOVE THE LETTERS ILP ENCLOSED BY TWO CIRCLES BALISIER FLOWER
MARABELLA SOUTH / VISTABELLA	PHILIP STANISLAUS MONTANO ERICKSON RAMKHELAWAN RICARDO LEE SING	32 HUBERT RANCE STREET, VISTABELLA 1 WESTWOOD STREET, SAN FERNANDO 90 HUBERT RANCE STREET, VISTABELLA	GRAPHIC ARTIST INSURANCE BROKER BUSINESSMAN	P.N.M. C.O.P. I.L.P.	BALISIER FLOWER CIRCLE OF CIRCLES A SINGLE SUGAR CANE STALK AT THE LEFT OF A PUMPING JACK ABOVE THE LETTERS ILP ENCLOSED BY TWO CIRCLES
PLEASANTVILLE	COLIN WEEKES ROBERT PARRIS CARL JUNIOR THOMAS	3 COCONUT BOULEVARD 74 IBIS DRIVE, PLEASANTVILLE 169 ORCHID GARDENS, ARETHUSA DRIVE, PLEASANTVILLE	MASON CREATIVE DIRECTOR DRIVING INSTRUCTOR	C.O.P. P.N.M. I.L.P.	CIRCLE OF CIRCLES BALISIER FLOWER A SINGLE SUGAR CANE STALK AT THE LEFT OF A PUMPING JACK ABOVE THE LETTERS ILP ENCLOSED BY TWO CIRCLES
COCOYEA / TAROUBA	RONDELL ADRIAN DONAWA TERRENCE HEERALAL LEIBA DOUGLAS	28 NEWBOLD STREET, MON REPOS, SAN FERNANDO 146 TAROUBA ROAD, MARABELLA 8 PERTH AVENUE, COCOYEA	ATTORNEY-AT-LAW THERAPIST TT POST DELIVERY OFFICER	P.N.M. C.O.P. I.L.P.	BALISIER FLOWER CIRCLE OF CIRCLES A SINGLE SUGAR CANE STALK AT THE LEFT OF A PUMPING JACK ABOVE THE LETTERS ILP ENCLOSED BY TWO CIRCLES

LOCAL GOVERNMENT ELECTIONS, 2013

NAMES, ADDRESSES, OCCUPATIONS AND PARTY AFFILIATIONS OF CANDIDATES NOMINATED FOR EACH ELECTORAL DISTRICT IN COLUMN HEADED "PARTY AFFILIATION." THE ABBREVIATIONS HAVE THE FOLLOWING MEANINGS:-

P.N.M. - PEOPLE'S NATIONAL MOVEMENT

C.O.P. - CONGRESS OF THE PEOPLE M.S.J. - MOVEMENT FOR SOCIAL JUSTICE

SEERS - SEERS TEAM U.N.C. - UNITED NATIONAL CONGRESS I.L.P. - INDEPENDENT LIBERAL PARTY

ELECTORAL DISTRICT	CANDIDATE'S NAME	ADDRESS	OCCUPATION	PARTY AFFILIATION	SYMBOL
MUNICIPAL CORPORATION OF SAN FERNANDO CONTINUED					
MON REPOS / NAVET	SHAKA JOSEPH BENISON JARED JAGESSAR	11C NAPARIMA MAYARO ROAD, MON REPOS 15 CHRISTIAN STREET	AIR-CONDITION TECHNICIAN PROJECT MANAGER	P.N.M. C.O.P.	BALISIER FLOWER CIRCLE OF CIRCLES
SPRINGVALE / PARADISE	NATALIE DES VIGNES	23A RAMSARAN STREET, SAN FERNANDO	ASST. CO-ORDINATOR URP	I.L.P.	A SINGLE SUGAR CANE STALK AT THE LEFT OF A PUMPING JACK ABOVE THE LETTERS ILP ENCLOSED BY TWO CIRCLES
	NAIGUM DUMAS JOSEPH PATRICIA N.M LANS-ZURCHER	60 IRVING STREET, SAN FERNANDO 125-127 RIVERSIDE DRIVE, SAN FERNANDO	SENIOR CLERK RETIRED	P.N.M. C.O.P.	BALISIER FLOWER CIRCLE OF CIRCLES
LES EFFORTS WEST / LA ROMAIN LES EFFORTS EAST / CIPERO	JANKEE RAGHUNANAN ANDERSON ANDELL A. JR WILLIAMS ANDRE SITAHAL SHERRIE HAMIDAN LORNA ALI JUNIOR BISNATH MARLON SEAN HILARY DOPSON	8 OCEAN VIEW DRIVE, SUNSET COVE, LA ROMAIN 128 CORAL DRIVE, GULF VIEW 31 JARVIS STREET, VISTABELLA 14 CHRISTIAN STREET 9 HENRY STREET, SAN FERNANDO 3 POUI LANE, CROSS CROSSING	MINISTER OF RELIGION/ MARRIAGE OFFICER BUSINESSMAN BUSINESS OWNER PHARMACEUTICAL REP. CABINET MAKER BUSINESSMAN	C.O.P. P.N.M. I.L.P. P.N.M. C.O.P. I.L.P.	CIRCLE OF CIRCLES BALISIER FLOWER A SINGLE SUGAR CANE STALK AT THE LEFT OF A PUMPING JACK ABOVE THE LETTERS ILP ENCLOSED BY TWO CIRCLES BALISIER FLOWER CIRCLE OF CIRCLES A SINGLE SUGAR CANE STALK AT THE LEFT OF A PUMPING JACK ABOVE THE LETTERS ILP ENCLOSED BY TWO CIRCLES
MUNICIPAL CORPORATION OF ARIMA CALVARY	MICHAEL CASTELLANO MARTIN HOLLINGSWORTH DONNA JENNINGS	33, MT. PLEASANT ROAD, ARIMA CALVARY HILL, ARIMA 31 GREEN STREET, ARIMA	BUSINESSMAN TAXI DRIVER SELF-EMPLOYED	P.N.M. C.O.P. I.L.P.	BALISIER FLOWER CIRCLE OF CIRCLES A SINGLE SUGAR CANE STALK AT THE LEFT OF A PUMPING JACK ABOVE THE LETTERS ILP ENCLOSED BY TWO CIRCLES

LOCAL GOVERNMENT ELECTIONS, 2013

NAMES, ADDRESSES, OCCUPATIONS AND PARTY AFFILIATIONS OF CANDIDATES NOMINATED FOR EACH ELECTORAL DISTRICT IN COLUMN HEADED "PARTY AFFILIATION." THE ABBREVIATIONS HAVE THE FOLLOWING MEANINGS:-

P.N.M. - PEOPLE'S NATIONAL MOVEMENT C.O.P. - CONGRESS OF THE PEOPLE M.S.J. - MOVEMENT FOR SOCIAL JUSTICE SEERS - SEERS TEAM U.N.C. - UNITED NATIONAL CONGRESS I.L.P. - INDEPENDENT LIBERAL PARTY

ELECTORAL DISTRICT	CANDIDATE'S NAME	ADDRESS	OCCUPATION	PARTY AFFILIATION	SYMBOL
MUNICIPAL CORPORATION OF ARIMA CONTINUED ARIMA NORTH EAST	JULIET HILARY BERNARD PATRICIA T. CEDENO-METIVIER ALLISON CHRISTINA ALLEYNE	9, KING STREET, ARIMA COR. BROADWAY AND QUEEN ST. ARIMA LA CHANCE TRACE NO. 2, O' MEARA ROAD, ARIMA	DENTIST PROPRIETRESS OPERATIONS MANAGER	P.N.M. C.O.P. I.L.P.	BALISIER FLOWER CIRCLE OF CIRCLES A SINGLE SUGAR CANE STALK AT THE LEFT OF A PUMPING JACK ABOVE THE LETTERS ILP ENCLOSED BY TWO CIRCLES
ARIMA WEST / O'MEARA	ANTHONY DAVIS WAYNE ANTON CUPID JOANN ROSALINE RICHARDSON-SPENCER	DALLAWAY TRACE, O'MEARA ROAD, ARIMA 20 DAVIS COURT, COCORITE RD., ARIMA 2ND STREET, PRINTERY VILLE, O'MEARA RD., ARIMA	REGISTERED NURSE FACILITIES MANAGER RADIO ANNOUNCER	P.N.M. C.O.P. I.L.P.	BALISIER FLOWER CIRCLE OF CIRCLES A SINGLE SUGAR CANE STALK AT THE LEFT OF A PUMPING JACK ABOVE THE LETTERS ILP ENCLOSED BY TWO CIRCLES
ARIMA CENTRAL	VEDYA MAHABIR LISA ROXANNE MORRIS-JULIAN AKINS VIDALE CLINTON JENNINGS	4, MAHABIRVILLE, OFF SUBERO ST. ARIMA 5, JEAN STREET, ARIMA 31 SAINTS GARDEN, MALABAR 31 GREEN STREET, ARIMA	HOUSEWIFE TEACHER LECTURER SELF-EMPLOYED	C.O.P. P.N.M. M.S.J. I.L.P.	CIRCLE OF CIRCLES BALISIER FLOWER SCALES OF EQUITY A SINGLE SUGAR CANE STALK AT THE LEFT OF A PUMPING JACK ABOVE THE LETTERS ILP ENCLOSED BY TWO CIRCLES
MALABAR NORTH	KIERON EDWARDS LINETTE SHAFFIE-RAMCHARAN ANGELO MARVIN MARCELLE	68 MALABAR ROAD, ARIMA 222, NORTH STARS AVENUE, PHASE 2, MALABAR, ARIMA 18, NOREIGA STREET, MALABAR, ARIMA	LIFE SPORT COMMITTEE MEMBER TEACHER 1 PHOTOJOURNALIST	C.O.P. P.N.M. I.L.P.	CIRCLE OF CIRCLES BALISIER FLOWER A SINGLE SUGAR CANE STALK AT THE LEFT OF A PUMPING JACK ABOVE THE LETTERS ILP ENCLOSED BY TWO CIRCLES
MALABAR SOUTH	KIZZY ANN EDWARDS ANTHONY GARCIA JULIA CALEB GISSELE LEWIS	BLDG. 13 APT.3 BELLBIRD AVENUE, PHASE 3, MALABAR 18 ACKBARALI STREET WEST, MALABAR, ARIMA 10, RICHARD TRACE, TUMPUNA ROAD, ARIMA 20, MAHOGANY DRIVE, MALABAR, ARIMA	REGIONAL SUPERVISOR EDUCATION CONSULTANT PATIENT CARE ASSISTANT CSR/DATA ENTRY CLERK	C.O.P. P.N.M. M.S.J. I.L.P.	CIRCLE OF CIRCLES BALISIER FLOWER SCALES OF EQUITY A SINGLE SUGAR CANE STALK AT THE LEFT OF A PUMPING JACK ABOVE THE LETTERS ILP ENCLOSED BY TWO CIRCLES

LOCAL GOVERNMENT ELECTIONS, 2013

NAMES, ADDRESSES, OCCUPATIONS AND PARTY AFFILIATIONS OF CANDIDATES NOMINATED FOR EACH ELECTORAL DISTRICT IN COLUMN HEADED "PARTY AFFILIATION." THE ABBREVIATIONS HAVE THE FOLLOWING MEANINGS:-

P.N.M. - PEOPLE'S NATIONAL MOVEMENT C.O.P. - CONGRESS OF THE PEOPLE M.S.J. - MOVEMENT FOR SOCIAL JUSTICE SEERS - SEERS TEAM
U.N.C. - UNITED NATIONAL CONGRESS
I.L.P. - INDEPENDENT LIBERAL PARTY

ELECTORAL DISTRICT	CANDIDATE'S NAME	ADDRESS	OCCUPATION	PARTY AFFILIATION	SYMBOL
MUNICIPAL CORPORATION OF ARIMA CONTINUED TUMPUNA	LINCOLN BOBB PATRICIA BAILEY CARLENE MC CARTHY JEAN RUIZ	34, TUMPUNA COURT, ARIMA 5, MORENO STREET, ARIMA 80, TUMPUNA ROAD, ARIMA 36, COLUMBUS STREET, ARIMA	CONSULTANT HOUSEWIFE MONEY LENDER RETIREE	P.N.M. C.O.P. M.S.J. I.L.P.	BALISIER FLOWER CIRCLES SCALES OF EQUITY A SINGLE SUGAR CANE STALK AT THE LEFT OF A PUMPING JACK ABOVE THE LETTERS ILP ENCLOSED BY TWO CIRCLES
MUNICIPAL CORPORATION OF POINT FORTIN					
TECHIER / GUAPO	SHERWIN ST. HILLAIRE MELINA SCANTERBURY-RICHARDS RUDY MARCELLE ANDREA ARNASALAM	64, 2ND STREET, TECHIER VILLAGE, POINT FORTIN GONZALES VILLAGE, GUAPO GONZALES VILLAGE, GUAPO 476, 2ND STREET, TECHIER VILLAGE	CONSULTANT SUPERVISOR LINESMAN (TTEC) ENTERTAINER	P.N.M. M.S.J. N.J.A.C. I.L.P.	BALISIER FLOWER SCALES OF EQUITY CLENCHED FIST WITH SUN IN THE BACKGROUND A SINGLE SUGAR CANE STALK AT THE LEFT OF A PUMPING JACK ABOVE THE LETTERS ILP ENCLOSED BY TWO CIRCLES
NEWLANDS / MAHAICA	JANELLE ST. HILAIRE STUART VALENTINE KAYPRESS BOWEN JOSEPH NEVILLE FREDERICK	36 ADVENTURE ROAD, POINT FORTIN 433 6TH STREET, TECHIER VILLAGE, POINT FORTIN LIMEFIELD ROAD, COCHRANE, GUAPO 6, AUSTIN ROAD, MAHAICA	BUSINESSWOMAN RIGGER CLERK 1 SANITATION WORKER	P.N.M. M.S.J. N.J.A.C. I.L.P.	BALISIER FLOWER SCALES OF EQUITY CLENCHED FIST WITH SUN IN THE BACKGROUND A SINGLE SUGAR CANE STALK AT THE LEFT OF A PUMPING JACK ABOVE THE LETTERS ILP ENCLOSED BY
EGYPT	KWESI THOMAS RONNY ADAMS VANDALLY NURITA WEARS SHELDON K. CORNWALL	MERVYN CATON DRIVE 10, AGARD ROAD, POINT FORTIN JOHNSON STREET, POINT FORTIN 30, HERCULES AVENUE. EGYPT VILLAGE, POINT FORTIN	CABLE MAINTENANCE TECHNICIAN WIRELINE OPERATOR CULTURAL ACTIVIST BARBER	P.N.M. M.S.J. N.J.A.C. I.L.P.	TWO CIRCLES BALISIER FLOWER SCALES OF EQUITY CLENCHED FIST WITH SUN IN THE BACKGROUND A SINGLE SUGAR CANE STALK AT THE LEFT OF A PUMPING JACK ABOVE THE LETTERS ILP ENCLOSED BY TWO CIRCLES

LOCAL GOVERNMENT ELECTIONS, 2013

NAMES, ADDRESSES, OCCUPATIONS AND PARTY AFFILIATIONS OF CANDIDATES NOMINATED FOR EACH ELECTORAL DISTRICT IN COLUMN HEADED "PARTY AFFILIATION." THE ABBREVIATIONS HAVE THE FOLLOWING MEANINGS:-

P.N.M. - PEOPLE'S NATIONAL MOVEMENT C.O.P. - CONGRESS OF THE PEOPLE M.S.J. - MOVEMENT FOR SOCIAL JUSTICE SEERS - SEERS TEAM
U.N.C. - UNITED NATIONAL CONGRESS
I.L.P. - INDEPENDENT LIBERAL PARTY

ELECTORAL DISTRICT	CANDIDATE'S NAME	ADDRESS	OCCUPATION	PARTY AFFILIATION	SYMBOL
MUNICIPAL CORPORATION OF POINT FORTIN CONTINUED CAP-DE-VILLE / FANNY VILLAGE	PETER BHARAT DANIEL ELISHA GEORGE MARILYN RAMNARINESINGH CHARLES GOOLCHARAN	15, CHUNILAL STREET, CAP-DE-VILLE 54 COCONUT TRACE, FANNY VILLAGE 16 STOKES AVENUE, HARRIMAN PARK, POINT FORTIN 8 ROAD RESERVE, CAP-DE-VILLE POINT FORTIN	PRODUCTION OPERATOR SECURITY OFFICER UNEMPLOYED MARINE SHIFT SERVICES SUPERVISOR	P.N.M. M.S.J. N.J.A.C. I.L.P.	BALISIER FLOWER SCALES OF EQUITY CLENCHED FIST WITH SUN IN THE BACKGROUND A SINGLE SUGAR CANE STALK AT THE LEFT OF A PUMPING JACK ABOVE THE LETTERS ILP ENCLOSED BY TWO CIRCLES
HOLLYWOOD	KENNEDY RICHARDS STACEY-ANN BAILEY MAVIS THOMPSON-COOPER ELIZABETH MERLYN QUASHIE	59 RICHARDS AVENUE, WARDEN ROAD, POINT FORTIN 1 TNA ROAD, POINT LIGOURE POINT FORTIN 16B KISKEDEE STREET, FANNY VILLAGE, POINT FORTIN 29 GUAPO-CAP-DE-VILLE ROAD, POINT LIGOURE, PT. FORTIN	PILOT UMEMPLOYED SKILLS TUTOR LAW CLERK	P.N.M. N.J.A.C. M.S.J. I.L.P.	BALISIER FLOWER CLENCHED FIST WITH SUN IN THE BACKGROUND SCALES OF EQUITY A SINGLE SUGAR CANE STALK AT THE LEFT OF A PUMPING JACK ABOVE THE LETTERS ILP ENCLOSED BY TWO CIRCLES
NEW VILLAGE	KRISCIA SIMON GERARD PERREIRA KASHEA LEWIS	19 ST. CLAIR STREET, NEW VILLAGE, POINT FORTIN 15H STREET, FANNY VILLAGE, POINT FORTIN 64 HOLLYWOOD ROAD, FANNY VILLAGE, PT. FORTIN	UNEMPLOYED CO-ORDINATOR COUNSELLOR	P.N.M. N.J.A.C. I.L.P.	BALISIER FLOWER CLENCHED FIST WITH SUN IN THE BACKGROUND A SINGLE SUGAR CANE STALK AT THE LEFT OF A PUMPING JACK ABOVE THE LETTERS ILP ENCLOSED BY TWO CIRCLES
MUNICIPAL CORPORATION OF CHAGUANAS FELICITY / ENDEAVOUR	SHERRY MESERETH LONDON DEBIDEEN MANICK BHIMSINGH BHOLANSINGH	LP. NO. 51-52 ST. HILL STREET, ST. THOMAS VILLAGE 103B CACANDEE ROAD, FELICITY, CHAGUANAS 172 CACANDEE ROAD, FELICITY	NURSE TEACHER 3 RETIREE	P.N.M. U.N.C. I.L.P.	BALISIER FLOWER THE RISING SUN OVER THE TRINITY HILLS ABOVE THE LETTERS U.N.C. A SINGLE SUGAR CANE STALK AT THE LEFT OF A PUMPING JACK ABOVE THE LETTERS ILP ENCLOSED BY TWO CIRCLES

LOCAL GOVERNMENT ELECTIONS, 2013

NAMES, ADDRESSES, OCCUPATIONS AND PARTY AFFILIATIONS OF CANDIDATES NOMINATED FOR EACH ELECTORAL DISTRICT IN COLUMN HEADED "PARTY AFFILIATION." THE ABBREVIATIONS HAVE THE FOLLOWING MEANINGS:

P.N.M. - PEOPLE'S NATIONAL MOVEMENT C.O.P. - CONGRESS OF THE PEOPLE M.S.J. - MOVEMENT FOR SOCIAL JUSTICE SEERS - SEERS TEAM U.N.C. - UNITED NATIONAL CONGRESS I.L.P. - INDEPENDENT LIBERAL PARTY

ELECTORAL DISTRICT	CANDIDATE'S NAME	ADDRESS	OCCUPATION	PARTY AFFILIATION	SYMBOL
MUNICIPAL CORPORATION OF CHAGUANAS CONTINUED					
EDINBURGH / LONGDENVILLE	JANELLE JOE JOSEPH BILLY JOHN	100A-TH ALLAMANDA STREET, EDINBURGH SOUTH DEV'T 52, NEILSON STREET, LONGDENVILLE	PURCHASING OFFICER FARMER	P.N.M. U.N.C.	BALISIER FLOWER THE RISING SUN OVER THE TRINITY HILLS ABOVE THE LETTERS U.N.C.
	REZA ELICIA BAPTISTE	4, BALMORAL PARK, CHAGUANAS	QUALITY HEALTH AND SAFETY TECHNICIAN	M.S.J.	SCALES OF EQUITY
	DWARKA SINGH	250 MAIN ROAD, LONGDENVILLE	TECHNICIAN	I.L.P.	A SINGLE SUGAR CANE STALK AT THE LEFT OF A PUMPING JACK ABOVE THE LETTERS ILP ENCLOSED BY TWO CIRCLES
MONTROSE	MOMEENA HOSEIN	328 FIR TREE CRESCENT LANGE PARK	RETIRED TEACHER	U.N.C.	THE RISING SUN OVER THE TRINITY HILLS ABOVE THE LETTERS U.N.C.
	KELLMAN KOWLESSAR RAMESH RAMDHAN	410 SOUTHERN MAIN ROAD, LENDORE VILLAGE 75 HELEN STREET, LANGE PARK, CHAGUANAS	BUSINESSMAN BUSINESSMAN	P.N.M. I.L.P.	BALISIER FLOWER A SINGLE SUGAR CANE STALK AT THE LEFT OF A PUMPING JACK ABOVE THE LETTERS ILP ENCLOSED BY TWO CIRCLES
CUNUPIA	ANDY SMITH VANDANA MOHIT	BOODRAM TRACE, JERNINGHAM JUNCTION ROAD, CUNUPIA 6, GIBSON TRACE NORTH EXT. JERNINGHAM JUNCTION RD. CUNUPIA	SOCIAL WORKER LIAISON OFFICER	P.N.M. U.N.C.	BALISIER FLOWER THE RISING SUN OVER THE TRINITY HILLS ABOVE THE
	ANGELEA MICHELLE LOCHAN	38, ESMERALDA GARDENS, HASSARATH ROAD, CUNUPIA	ACCOUNTS CLERK	I.L.P.	LETTERS U.N.C. A SINGLE SUGAR CANE STALK AT THE LEFT OF A PUMPING JACK ABOVE THE LETTERS ILP ENCLOSED BY TWO CIRCLES
ENTERPRISE NORTH/ESMERALDA	LISA RACHAEL HOLDER RASHEED ALI	20 GOODWILL ROAD, SAVANNAH DRIVE, CHAGUANAS 315 SOUTHERN MAIN ROAD, CUNUPIA	INTERNAL AUDITOR BUSINESSMAN	P.N.M. U.N.C.	BALISIER FLOWER THE RISING SUN OVER THE TRINITY HILLS ABOVE THE
	PRADEEP CASSIRAM	71 CASSIE DR. ENDEAVOUR ROAD, CUNUPIA	SELF-EMPLOYED	I.L.P.	LETTERS U.N.C. A SINGLE SUGAR CANE STALK AT THE LEFT OF A PUMPING JACK ABOVE THE LETTERS ILP ENCLOSED BY TWO CIRCLES

LOCAL GOVERNMENT ELECTIONS, 2013

NAMES, ADDRESSES, OCCUPATIONS AND PARTY AFFILIATIONS OF CANDIDATES NOMINATED FOR EACH ELECTORAL DISTRICT IN COLUMN HEADED "PARTY AFFILIATION." THE ABBREVIATIONS HAVE THE FOLLOWING MEANINGS:-

P.N.M. - PEOPLE'S NATIONAL MOVEMENT

C.O.P. - CONGRESS OF THE PEOPLE
M.S.J. - MOVEMENT FOR SOCIAL JUSTICE

SEERS - SEERS TEAM
U.N.C. - UNITED NATIONAL CONGRESS
I.L.P. - INDEPENDENT LIBERAL PARTY

ELECTORAL DISTRICT	CANDIDATE'S NAME	ADDRESS	OCCUPATION	PARTY AFFILIATION	SYMBOL
MUNICIPAL CORPORATION OF CHAGUANAS CONTINUED			-		
ENTERPRISE SOUTH	RONALD HEERA MALINDA MERVINA TEWARI	#18 AMAROOSINGH STREET, LONGDENVILLE, 232 MAIN ROAD, LONGDENVILLE, CHAGUANAS	BUSINESSMAN EVANGELIST	P.N.M. U.N.C.	BALISIER FLOWER THE RISING SUN OVER THE TRINITY HILLS ABOVE THE
	ERICA MARGARET HARRY	44 PHYLLIS LANE, ENTERPRISE STREET, CHAGUANAS	NURSING ASSISTANT	I.L.P.	LETTERS U.N.C. A SINGLE SUGAR CANE STALK AT THE LEFT OF A PUMPING JACK ABOVE THE LETTERS ILP ENCLOSED BY TWO CIRCLES
CHARLIEVILLE	TELIAH BOODRAM SATYANAND MAHABIR	74 ABIDH ROAD, FELICITY 6 CARONI SAVANNAH ROAD, ST. CHARLES CHAGUANAS	BUSINESSWOMAN PUNDIT	P.N.M. U.N.C.	BALISIER FLOWER THE RISING SUN OVER THE TRINITY HILLS ABOVE THE LETTERS U.N.C.
	FAAIQ SALEEL MOHAMMED	56 CARONI SAVANNAH ROAD, CHARLIEVILLE, CHAGUANAS	SELF EMPLOYED	I.L.P.	A SINGLE SUGAR CANE STALK AT THE LEFT OF A PUMPING JACK ABOVE THE LETTERS ILP ENCLOSED BY TWO CIRCLES
MUNROE ROAD / CARONI SAVANNAH	LYNCIA HASRANAH ANTHONY DASS	SUMARIA TRACE CHARLIEVILLE 55, AJIM ALI STREET, MUNROE ROAD, CUNUPIA	BUSINESSWOMAN PRIVATE BAILIFF	P.N.M. U.N.C.	BALISIER FLOWER THE RISING SUN OVER THE TRINITY HILLS ABOVE THE
	SIMEON TOMOTHY MAHABIR	58 JERNINGHAM JUNCTION ROAD, CHARLIEVILLE CHAGUANAS	BUSINESSMAN	I.L.P.	LETTERS U.N.C. A SINGLE SUGAR CANE STALK AT THE LEFT OF A PUMPING JACK ABOVE THE LETTERS ILP ENCLOSED BY
	KRISHNA RAMKISSOON	#8, SUMARIA BRANCH TRACE, CHARLIEVILLE	JUSTICE OF THE PEACE	IND.	TWO CIRCLES HEART
MUNICIPAL CORPORATION OF COUVA / TABAQUITE / TALPARO					
FREEPORT/CHICKLAND	FUNISA CHARLES-JULIEN ANIL BALIRAM	6 ROBERT STREET, BANK VILLAGE, CARAPICHAIMA 76 TAITT MADOO ROAD, FREEPORT	PACKAGING CLERK LABOURER	P.N.M. U.N.C.	BALISIER FLOWER THE RISING SUN OVER THE TRINITY HILLS ABOVE THE
	IAN SEUNARINE	424 FREEPORT MISSION ROAD, UPPER CARAPICHAIMA	SELF EMPLOYED	I.L.P.	LETTERS U.N.C. A SINGLE SUGAR CANE STALK AT THE LEFT OF A PUMPING JACK ABOVE THE LETTERS ILP ENCLOSED BY TWO CIRCLES

LOCAL GOVERNMENT ELECTIONS, 2013

NAMES, ADDRESSES, OCCUPATIONS AND PARTY AFFILIATIONS OF CANDIDATES NOMINATED FOR EACH ELECTORAL DISTRICT IN COLUMN HEADED "PARTY AFFILIATION." THE ABBREVIATIONS HAVE THE FOLLOWING MEANINGS:-

P.N.M. - PEOPLE'S NATIONAL MOVEMENT

C.O.P. - CONGRESS OF THE PEOPLE
M.S.J. - MOVEMENT FOR SOCIAL JUSTICE

SEERS - SEERS TEAM U.N.C. - UNITED NATIONAL CONGRESS I.L.P. - INDEPENDENT LIBERAL PARTY

ELECTORAL DISTRICT	CANDIDATE'S NAME	ADDRESS	OCCUPATION	PARTY AFFILIATION	SYMBOL
MUNICIPAL CORPORATION OF COUVA / TABAQUITE / TALPARO CONTINUED					
BALMAIN/CALCUTTA NO.2	NEIL RAGOONANAN ARELENE SOLOMON-RAMESAR	CALCUTTA NO.2 44 GANESSINGH STREET EXTENSION, BALMAIN VILLAGE COUVA	BUSINESSMAN FIELD OFFICER	P.N.M. U.N.C.	BALISIER FLOWER THE RISING SUN OVER THE TRINITY HILLS ABOVE THE
	INDARJIT SEEPERSAD	15 ROWANS STREET, BALMAIN VILLAGE, COUVA	PACKAGING SUPERVISOR	I.L.P.	LETTERS U.N.C. A SINGLE SUGAR CANE STALK AT THE LEFT OF A PUMPING JACK ABOVE THE LETTERS ILP ENCLOSED BY TWO CIRCLES
ST. MARY'S / CARLSEN FIELD	PATRINA M.R. CHRISTOPHER SANDRA RAMSINGH-ABDOOL	24, VOLMON ROAD, ST. MARY'S CARAPICHAIMA 576, ABDOOL LANE, SOUTHERN MAIN ROAD, CHASE VILLAGE, CARAPICHAIMA	ADMINISTRATIVE ASST. BRAND SUPERVISOR	P.N.M. U.N.C.	BALISIER FLOWER THE RISING SUN OVER THE TRINITY HILLS ABOVE THE LETTERS U.N.C.
	ADESH PARAGSINGH	67 UQUIRE ROAD, FREEPORT	MEDICAL REP.	I.L.P.	A SINGLE SUGAR CANE STALK AT THE LEFT OF A PUMPING JACK ABOVE THE LETTERS ILP ENCLOSED BY TWO CIRCLES
CARLI BAY / CALCUTTA NO. 3 / MC BEAN	NANDA BOWLAH ALLAN SEEPERSAD	25, OSPREY AVENUE, COUVA NORTH, PH.2 COUVA CARLI BAY ROAD, ST. ANDREWS VILLAGE, COUVA	OFFICE ASSISTANT HEALTH OFFICER	P.N.M. U.N.C.	BALISIER FLOWER THE RISING SUN OVER THE TRINITY HILLS ABOVE THE
	CINTRA PHILLIP	MC BEAN MAIN ROAD, COUVA	ATTORNEY	I.L.P.	LETTERS U.N.C. A SINGLE SUGAR CANE STALK AT THE LEFT OF A PUMPING JACK ABOVE THE LETTERS ILP ENCLOSED BY TWO CIRCLES
PERSEVERANCE / WATERLOO	DEONARINE DEYAL DUBRAJ PERSAD	33 APPOO AVENUE, ORANGE FIELD ROAD, CARAPICHAIMA 59, LIMEHEAD ROAD, CHASE VILLAGE, CARAPICHAIMA	BUSINESSMAN ENGINEERING ASST.	P.N.M. U.N.C.	BALISIER FLOWER THE RISING SUN OVER THE TRINITY HILLS ABOVE THE
	EVEROLD MOHAMMED	7 BOOTAN STREET, BANK VILLAGE	CSR	I.L.P.	LETTERS U.N.C. A SINGLE SUGAR CANE STALK AT THE LEFT OF A PUMPING JACK ABOVE THE LETTERS ILP ENCLOSED BY TWO CIRCLES

LOCAL GOVERNMENT ELECTIONS, 2013

NAMES, ADDRESSES, OCCUPATIONS AND PARTY AFFILIATIONS OF CANDIDATES NOMINATED FOR EACH ELECTORAL DISTRICT IN COLUMN HEADED "PARTY AFFILIATION." THE ABBREVIATIONS HAVE THE FOLLOWING MEANINGS:-

P.N.M. - PEOPLE'S NATIONAL MOVEMENT

C.O.P. - CONGRESS OF THE PEOPLE
M.S.J. - MOVEMENT FOR SOCIAL JUSTICE

SEERS - SEERS TEAM U.N.C. - UNITED NATIONAL CONGRESS I.L.P. - INDEPENDENT LIBERAL PARTY

ELECTORAL DISTRICT	CANDIDATE'S NAME	ADDRESS	OCCUPATION	PARTY AFFILIATION	SYMBOL
MUNICIPAL CORPORATION OF COUVA / TABAQUITE / TALPARO CONTINUED					
CALIFORNIA / POINT LISAS	ALIF RODNEY MOHAMMED IMSHAN ALI	234 MILTON VILLAGE COUVA 12 RAILWAY ROAD, DOW VILLAGE, CALIFORNIA	BARBER LABOURER	P.N.M. U.N.C.	BALISIER FLOWER THE RISING SUN OVER THE TRINITY HILLS ABOVE THE
	STEPHEN RAMKISSOON	149 WATERLOO ROAD, CARAPICHAIMA	INSURANCE AGENT	I.L.P.	LETTERS U.N.C. A SINGLE SUGAR CANE STALK AT THE LEFT OF A PUMPING JACK ABOVE THE LETTERS ILP ENCLOSED BY TWO CIRCLES
BALMAIN CASTLE / ESPERANZA	GANGARAM GOPAUL	#4 SAMLAL DRIVE, BASTA HALL VILLAGE, COUVA	UNEMPLOYED	U.N.C.	THE RISING SUN OVER THE TRINITY HILLS ABOVE THE LETTERS U.N.C.
	HARRYNATH MAHARAJ HADEED ALI	#19 DE MONT BRUIN STREET, BALMAIN V'GE, COUVA 38 ESPERANZA VILLAGE ROAD	SELF-EMPLOYED BUSINESSMAN	P.N.M. I.L.P.	BALISIER FLOWER A SINGLE SUGAR CANE STALK AT THE LEFT OF A PUMPING JACK ABOVE THE LETTERS ILP ENCLOSED BY TWO CIRCLES
CLAXTON BAY / POINTE-A-PIERRE	ENOCH LEWIS SHAZEEDA NADIA KHAN-MOHAMMED	258 SUM SUM HILL CLAXTON BAY 30, SOLEDAD ROAD WEST, CLAXTON BAY	SAFETY OFFICER BUSINESS OPERATIONS ASST.	P.N.M. U.N.C.	BALISIER FLOWER THE RISING SUN OVER THE TRINITY HILLS ABOVE THE LETTERS U.N.C.
	PATRINA MARK-BASCOMBE	54 YALLERY ST. WEST, CALIFORNIA	FIELD OFFICER	I.L.P.	A SINGLE SUGAR CANE STALK AT THE LEFT OF A PUMPING JACK ABOVE THE LETTERS ILP ENCLOSED BY TWO CIRCLES
CARATAL / TORTUGA	SURESH POORAN MAHARAJ	#254 HAPPY HILL, GASPARILLO	TAXI DRIVER	U.N.C.	THE RISING SUN OVER THE TRINITY HILLS ABOVE THE LETTERS U.N.C.
	SETHJEARD WATSON RISHI KOWLESSAR	11 SURJBALLY TRACE, GASPARILLO 6 KOWLESSAR STREET, DALLOO ROAD, GASPARILLO	D.J. / TAXI DRIVER LITTER PREVENTION WARDEN	P.N.M. I.L.P.	BALISIER FLOWER A SINGLE SUGAR CANE STALK AT THE LEFT OF A PUMPING JACK ABOVE THE LETTERS ILP ENCLOSED BY TWO CIRCLES

LOCAL GOVERNMENT ELECTIONS, 2013

NAMES, ADDRESSES, OCCUPATIONS AND PARTY AFFILIATIONS OF CANDIDATES NOMINATED FOR EACH ELECTORAL DISTRICT IN COLUMN HEADED "PARTY AFFILIATION." THE ABBREVIATIONS HAVE THE FOLLOWING MEANINGS:-

P.N.M. - PEOPLE'S NATIONAL MOVEMENT C.O.P. - CONGRESS OF THE PEOPLE M.S.J. - MOVEMENT FOR SOCIAL JUSTICE SEERS - SEERS TEAM
U.N.C. - UNITED NATIONAL CONGRESS
I.L.P. - INDEPENDENT LIBERAL PARTY

ELECTORAL DISTRICT	CANDIDATE'S NAME	ADDRESS	OCCUPATION	PARTY AFFILIATION	SYMBOL
MUNICIPAL CORPORATION OF COUVA / TABAQUITE / TALPARO CONTINUED					
GASPARILLO / BONNE AVENTURE	DEORAJ SEEGOBIN SAFRAZ NAVEED ALI	33 LUMSDEN ST. GASPARILLO 2 RAZACK ST. GASPARILLO	RETIRED SOLDIER CHECKER	P.N.M. U.N.C.	BALISIER FLOWER THE RISING SUN OVER THE TRINITY HILLS ABOVE THE LETTERS U.N.C.
	WENDELL GRANT	7E PHEKOO AVENUE, GASPARILLO	SAFETY CONSULTANT	I.L.P.	A SINGLE SUGAR CANE STALK AT THE LEFT OF A PUMPING JACK ABOVE THE LETTERS ILP ENCLOSED BY TWO CIRCLES
LAS LOMAS / SAN RAFAEL	CANDIDA CAMELLIA PATHRON DHANRAJ SAROOP	5, THOMPSON TRACE, BRAZIL LP #113 CHIN CHIN ROAD, CUNUPIA	UNEMPLOYED CHECKER	P.N.M. U.N.C.	BALISIER FLOWER THE RISING SUN OVER THE TRINITY HILLS ABOVE THE LETTERS U.N.C.
	ANJIE MOHAMMED	53, MELINA AVENUE, MON PLASIR ROAD, CUNUPIA	TEACHER	I.L.P.	A SINGLE SUGAR CANE STALK AT THE LEFT OF A PUMPING JACK ABOVE THE LETTERS ILP ENCLOSED BY TWO CIRCLES
LONGDENVILLE / TALPARO	RENIE GOODING RYAN RAMPERSAD	38 FLETCHERS ROAD, TODD'S ROAD 332 MAIN ROAD, TODD'S ROAD	TEACHER STUDENT/TEACHER	P.N.M. U.N.C.	BALISIER FLOWER THE RISING SUN OVER THE TRINITY HILLS ABOVE THE
	CHARMON JEANELLE MOHAMMED	236 TALPARO MAIN ROAD, BRAZIL VILLAGE	CHEMIST/LAB. TECHNICIAN	I.L.P.	LETTERS U.N.C. A SINGLE SUGAR CANE STALK AT THE LEFT OF A PUMPING JACK ABOVE THE LETTERS ILP ENCLOSED BY TWO CIRCLES
PIPARO / SAN PEDRO / TABAQUITE	HENRY AWONG	121 BRASSO TAMANA ROAD, LOS ATTAJOS VILLAGE	LABOUR RELATIONS OFFICER	U.N.C.	THE RISING SUN OVER THE TRINITY HILLS ABOVE THE LETTERS U.N.C.
	VINDRA FIGARO FARALEE PERSAD-MOHAMMED	5 SEMPER STREET, GASPARILLO 125 GUARACARA TABAQUITE ROAD, TABAQUITE	DELIVERY DRIVER PROPRIETRESS	P.N.M. I.L.P.	BALISIER FLOWER A SINGLE SUGAR CANE STALK AT THE LEFT OF A PUMPING JACK ABOVE THE LETTERS ILP ENCLOSED BY TWO CIRCLES

LOCAL GOVERNMENT ELECTIONS, 2013

NAMES, ADDRESSES, OCCUPATIONS AND PARTY AFFILIATIONS OF CANDIDATES NOMINATED FOR EACH ELECTORAL DISTRICT IN COLUMN HEADED "PARTY AFFILIATION." THE ABBREVIATIONS HAVE THE FOLLOWING MEANINGS:-

P.N.M. - PEOPLE'S NATIONAL MOVEMENT C.O.P. - CONGRESS OF THE PEOPLE M.S.J. - MOVEMENT FOR SOCIAL JUSTICE SEERS - SEERS TEAM U.N.C. - UNITED NATIONAL CONGRESS I.L.P. - INDEPENDENT LIBERAL PARTY

ELECTORAL DISTRICT	CANDIDATE'S NAME	ADDRESS	OCCUPATION	PARTY AFFILIATION	SYMBOL
MUNICIPAL CORPORATION OF COUVA / TABAQUITE / TALPARO CONTINUED CAPARO/MAMORAL	NEIL FRANCIS RICARDO MANSANO ANGUS MIGUEL	13 ROSTANT ROAD, TODD'S ROAD 110 MAMORAL ROAD, MAMORAL 55C CHICKLAND ROAD, CAPARO	PROPRIETOR SECURITY OFFICER RETIRED TEACHER	U.N.C. P.N.M. I.L.P.	THE RISING SUN OVER THE TRINITY HILLS ABOVE THE LETTERS U.N.C. BALISIER FLOWER A SINGLE SUGAR CANE STALK AT THE LEFT OF A PUMPING JACK ABOVE THE LETTERS ILP ENCLOSED BY TWO CIRCLES
MUNICIPAL CORPORATION OF DIEGO MARTIN					
CHAGUARAMAS / POINT CUMANA	VANESSA JOSEPH ENROY SLATER KIZZY AYESHA MONSEGUE MARLON ANTHONY BRADLEY ROGER FRANCIS JONATHAN KEVIN JOB CHERRYL JOSEPH ZAYD DAVID	5, SMITH HILL, CARENAGE FITZALLEN STREET, PT. CUMANA, CARENAGE MARTIN TRACE, PT. CUMANA 70 UPPER ABBE POUJADE STREET, CARENAGE 18 MOYA TRACE, UPPER HAIG STREET, CARENAGE 19 LA HORQUETTE VALLEY ROAD, GLENCOE, CARENAGE 9A SMITH HILL, L'ANSE MITAN ROAD, CARENAGE 6 MC KENZIE DRIVE, POINT CUMANA, GLENCOE	ADMINISTRATIVE ASST. ELECTRICAL TECHNICIAN SELF EMPLOYED SEAFEARER WELDING/CONTRACTOR CONTRACTOR PASTOR SELF EMPLOYED	C.O.P. P.N.M. M.S.J. N.N.V. IND. IND. SEERS	CIRCLE OF CIRCLES BALISIER FLOWER SCALES OF EQUITY A CROWN SAILING BOAT THE HEART HEAD (A BOOK) KNOWING, HAND DEPICTS DOING AND THE HEART DEPICTS CARING A SINGLE SUGAR CANE STALK AT THE LEFT OF A PUMPING JACK ABOVE THE LETTERS ILP ENCLOSED BY
GLENCOE / GOODWOOD / LA PUERTA	ANGELO ALI MICHAEL ALONZO PENELOPE NATALIE GOODRIDGE	5 TRUMPER LANE, LA PUERTA AVENUE, DIEGO MARTIN 4 BROOME STREET, FOUR ROADS, DIEGO MARTIN 3AA LADY HOCHOY CIRCULAR, COCORITE	MARINE ENGINEER/ALUMINUM WELDER BUSINESSMAN SANITATION WORKER	C.O.P. P.N.M. I.L.P.	TWO CIRCLES CIRCLE OF CIRCLES BALISIER FLOWER A SINGLE SUGAR CANE STALK AT THE LEFT OF A PUMPING JACK ABOVE THE LETTERS ILP ENCLOSED BY TWO CIRCLES

473

APPENDIX VIII

LOCAL GOVERNMENT ELECTIONS, 2013

NAMES, ADDRESSES, OCCUPATIONS AND PARTY AFFILIATIONS OF CANDIDATES NOMINATED FOR EACH ELECTORAL DISTRICT IN COLUMN HEADED "PARTY AFFILIATION." THE ABBREVIATIONS HAVE THE FOLLOWING MEANINGS:-

P.N.M. - PEOPLE'S NATIONAL MOVEMENT

C.O.P. - CONGRESS OF THE PEOPLE
M.S.J. - MOVEMENT FOR SOCIAL JUSTICE

SEERS - SEERS TEAM
U.N.C. - UNITED NATIONAL CONGRESS
I.L.P. - INDEPENDENT LIBERAL PARTY

ELECTORAL DISTRICT	CANDIDATE'S NAME	ADDRESS	OCCUPATION	PARTY AFFILIATION	SYMBOL
MUNICIPAL CORPORATION OF DIEGO MARTIN CONTINUED COVIGNE / RICHPLAIN	KATTY ANN CHRISTOPHER HILTON HENRY ANGELA LAWRENCE	7, FARM ROAD, RICHPLAIN, DIEGO MARTIN SALANDY STREET, DIEGO MARTIN 62A, SAVANNAH ROAD, NO. 1, DIEGO MARTIN	STUDENT SECURITY OFFICER HOUSE WIFE	P.N.M. C.O.P. I.L.P.	BALISIER FLOWER CIRCLE OF CIRCLES A SINGLE SUGAR CANE STALK AT THE LEFT OF A PUMPING JACK ABOVE THE LETTERS ILP ENCLOSED BY TWO CIRCLES
DIAMONDVALE	GAIL DONNA LA TOUCHE ROCKEY MARS KIRK G. BEARD	OASIS GARDENS BUTIA 2C, NORTH POST ROAD 39 JEAN AVENUE, DIEGO MARTIN ROXBOROUGH EXTENSION	ADMINISTRATIVE ASSISTANT BUSINESSMAN SELF EMPLOYED	P.N.M. C.O.P. I.L.P.	BALISIER FLOWER CIRCLE OF CIRCLES A SINGLE SUGAR CANE STALK AT THE LEFT OF A PUMPING JACK ABOVE THE LETTERS ILP ENCLOSED BY TWO CIRCLES
BAGATELE / BLUE BASIN	JOSEPH LEWIS LISA MARAJ WILLIAM MICHAEL STEWART	3 PONDEROSA DRIVE, DIEGO MARTIN CORNER NORTH POST ROAD AND ST. LUCIEN ROAD, FIRST TRACE, BAGATELLE ROAD, DIEGO MARTIN	T&TEC METER READER UNEMPLOYED LABOURER	P.N.M. C.O.P. I.L.P.	BALISIER FLOWER CIRCLE OF CIRCLES A SINGLE SUGAR CANE STALK AT THE LEFT OF A PUMPING JACK ABOVE THE LETTERS ILP ENCLOSED BY TWO CIRCLES
ST. LUCIEN / CAMERON HILL	CATHERINE MENDEZ MARGARET EVENGELIST-HUGGINS ANNE LETREN	49 CAMERON HILL 16 CAMERON ROAD, PETIT VALLEY 24 MORNE ROCHE ROAD, PARAMIN, MARAVAL	SELF EMPLOYED STORES CLERK BUSINESSWOMAN	P.N.M. C.O.P. I.L.P.	BALISIER FLOWER CIRCLE OF CIRCLES A SINGLE SUGAR CANE STALK AT THE LEFT OF A PUMPING JACK ABOVE THE LETTERS ILP ENCLOSED BY TWO CIRCLES
MOKA / BOISSIERE NO. 2	RICHARD MENDEZ JOANNE R. CUNNINGHAM-MARSHALL BERNADETTE PAULA LETREN	109 BEAU PRES ROAD, PARAMIN, MARAVAL 9 WATER WHEEL ROAD, BRIDGE ROAD, DIEGO MARTIN 34 PARAMIN ROAD, MARAVAL	TEACHER 1 TEACHER CUSTOMS CLERK	P.N.M. C.O.P. I.L.P.	BALISIER FLOWER CIRCLE OF CIRCLES A SINGLE SUGAR CANE STALK AT THE LEFT OF A PUMPING JACK ABOVE THE LETTERS ILP ENCLOSED BY TWO CIRCLES

LOCAL GOVERNMENT ELECTIONS, 2013

NAMES, ADDRESSES, OCCUPATIONS AND PARTY AFFILIATIONS OF CANDIDATES NOMINATED FOR EACH ELECTORAL DISTRICT IN COLUMN HEADED "PARTY AFFILIATION." THE ABBREVIATIONS HAVE THE FOLLOWING MEANINGS:-

P.N.M. - PEOPLE'S NATIONAL MOVEMENT C.O.P. - CONGRESS OF THE PEOPLE M.S.J. - MOVEMENT FOR SOCIAL JUSTICE SEERS - SEERS TEAM U.N.C. - UNITED NATIONAL CONGRESS I.L.P. - INDEPENDENT LIBERAL PARTY

ELECTORAL DISTRICT	CANDIDATE'S NAME	ADDRESS	OCCUPATION	PARTY AFFILIATION	SYMBOL
MUNICIPAL CORPORATION OF DIEGO MARTIN CONTINUED MORNE COCO / ALYCE GLEN	ROBERT ERNEST BENOIT EDWARD WILLIAM BATTOO PHILLIP MURRAY	5 CHURCH STREET, SPARROW DRIVE, SIMEON ROAD 107 ALYCE GLEN, PETIT VALLEY 9 ISAAC TRACE, DIEGO MARTIN	BUSINESSMAN IT CONSULTANT RETIRED PUBLIC SERVANT	P.N.M. C.O.P. I.L.P.	BALISIER FLOWER CIRCLE OF CIRCLES A SINGLE SUGAR CANE STALK AT THE LEFT OF A PUMPING JACK ABOVE THE LETTERS ILP ENCLOSED BY TWO CIRCLES
PETIT VALLEY / COCORITE	KATHY ANN JONES ROXANNE LONG RICHARD REID	59, CEMETERY STREET, DIEGO MARTIN 51 JESSE LANE, COCORITE COCRITE FARM ROAD	OFFICE SERVICES MANAGER CHECKER DIRECTOR	C.O.P. P.N.M. I.L.P.	CIRCLE OF CIRCLES BALISIER FLOWER A SINGLE SUGAR CANE STALK AT THE LEFT OF A PUMPING JACK ABOVE THE LETTERS ILP ENCLOSED BY TWO CIRCLES
BELLE VUE / BOISSIERE NO. 1	KERN DEON SOLOMON HILLERY SIMMONS SUSAN ELENIA RODRIGUEZ	320 ABOUD CIRCULAR, ST. JAMES 72 DUNDONALD HILL, LONG CIRCULAR, ST. JAMES 100, MAJUBA CROSS ROAD, DIEGO MARTIN	WELDER DRIVER BUSINESS PERSON	P.N.M. C.O.P. I.L.P.	BALISIER FLOWER CIRCLE OF CIRCLES A SINGLE SUGAR CANE STALK AT THE LEFT OF A PUMPING JACK ABOVE THE LETTERS ILP ENCLOSED BY TWO CIRCLES
MUNICIPAL CORPORATION OF MAYARO / RIO CLARO					
BICHE / CHARUMA	GLEN RAM MONALEIZA ALI ALEXANDER GABRIEL	2062, CANQUE VILLAGE, BICHE 1116 TABAQUITE ROAD, RIO CLARO 17 1/4 MM CUNAPO SOUTHERN MAIN ROAD, BICHE	CHECKER SEAMSTRESS BUSINESS OWNER	U.N.C. P.N.M. I.L.P.	THE RISING SUN OVER THE TRINITY HILLS ABOVE THE LETTERS U.N.C. BALISIER FLOWER A SINGLE SUGAR CANE STALK AT THE LEFT OF A PUMPING JACK ABOVE THE LETTERS ILP ENCLOSED BY TWO CIRCLES

LOCAL GOVERNMENT ELECTIONS, 2013

NAMES, ADDRESSES, OCCUPATIONS AND PARTY AFFILIATIONS OF CANDIDATES NOMINATED FOR EACH ELECTORAL DISTRICT IN COLUMN HEADED "PARTY AFFILIATION." THE ABBREVIATIONS HAVE THE FOLLOWING MEANINGS:-

P.N.M. - PEOPLE'S NATIONAL MOVEMENT C.O.P. - CONGRESS OF THE PEOPLE M.S.J. - MOVEMENT FOR SOCIAL JUSTICE SEERS - SEERS TEAM
U.N.C. - UNITED NATIONAL CONGRESS
I.L.P. - INDEPENDENT LIBERAL PARTY

ELECTORAL DISTRICT	CANDIDATE'S NAME	ADDRESS	OCCUPATION	PARTY AFFILIATION	SYMBOL
MUNICIPAL CORPORATION OF MAYARO / RIO CLARO CONTINUED					
RIO CLARO SOUTH / CAT'S HILL	RAMKISSOON NAGASSAR	2376 NAPARIMA MAYARO ROAD, RIO CLARO	UNEMPLOYED	U.N.C.	THE RISING SUN OVER THE TRINITY HILLS ABOVE THE
	ANIL BAHADOOR SHAHDEED MOHAMMED	716 NAPARIMA MAYARO ROAD, POOLE 2282 LIVERTVILLE, RIO CLARO	MANAGING DIRECTOR CHECKER	P.N.M. I.L.P.	LETTERS U.N.C. BALISIER FLOWER A SINGLE SUGAR CANE STALK AT THE LEFT OF A PUMPING JACK ABOVE THE LETTERS ILP ENCLOSED BY TWO CIRCLES
RIO CLARO NORTH	HAZARIE RAMDEEN	#1896, NAPARIMA MAYARO ROAD, POOLE, RIO CLARO	RETIRED	U.N.C.	THE RISING SUN OVER THE TRINITY HILLS ABOVE THE LETTERS U.N.C.
	RAHAMUT YATHALI JOSEPH WILLIAMS	23 GRANT STREET, RIO CLARO 4 SAMAROO STREET, ECCLESVILLE, RIO CLARO	AUTO BODY TECHNICIAN RETIREE	P.N.M. I.L.P.	BALISIER FLOWER A SINGLE SUGAR CANE STALK AT THE LEFT OF A PUMPING JACK ABOVE THE LETTERS ILP ENCLOSED BY TWO CIRCLES
COCAL / MAFEKING	CARMEN PANCHOO	ROBLE GROVE ROAD, DEEP RAVINE VILLAGE, RIO CLARO	BUSINESSWOMAN	U.N.C.	THE RISING SUN OVER THE TRINITY HILLS ABOVE THE LETTERS U.N.C.
	BRINSLEY MAHARAJ BARTHOLOMEW LYNCH	BRISTOL VILLAGE 12 MANZANILLA ROAD, MAYARO	MANAGER OPERATIONS MANAGER	P.N.M. I.L.P.	BALISIER FLOWER A SINGLE SUGAR CANE STALK AT THE LEFT OF A PUMPING JACK ABOVE THE LETTERS ILP ENCLOSED BY TWO CIRCLES
ECCLESVILLE	SHAFFIK MOHAMMED	#135 KILL DEER TRACE, TABAQUITE ROAD, RIO CLARO	LIGHT EQUIPMENT OPERATOR	U.N.C.	THE RISING SUN OVER THE TRINITY HILLS ABOVE THE LETTERS U.N.C.
	SANKAR MAHABIRSINGH KUMAR SIEUNARINE	2980 NAPARIMA MAYARO ROAD, RIO CLARO 87 JAIRAM TRACE, NAVET VILLAGE, MAYARO	MANAGING DIRECTOR CHECKER	P.N.M. I.L.P.	BALISIER FLOWER A SINGLE SUGAR CANE STALK AT THE LEFT OF A PUMPING JACK ABOVE THE LETTERS ILP ENCLOSED BY TWO CIRCLES

LOCAL GOVERNMENT ELECTIONS, 2013

NAMES, ADDRESSES, OCCUPATIONS AND PARTY AFFILIATIONS OF CANDIDATES NOMINATED FOR EACH ELECTORAL DISTRICT IN COLUMN HEADED "PARTY AFFILIATION." THE ABBREVIATIONS HAVE THE FOLLOWING MEANINGS:-

P.N.M. - PEOPLE'S NATIONAL MOVEMENT

C.O.P. - CONGRESS OF THE PEOPLE
M.S.J. - MOVEMENT FOR SOCIAL JUSTICE

SEERS - SEERS TEAM U.N.C. - UNITED NATIONAL CONGRESS I.L.P. - INDEPENDENT LIBERAL PARTY

ELECTORAL DISTRICT	CANDIDATE'S NAME	ADDRESS	OCCUPATION	PARTY AFFILIATION	SYMBOL
MUNICIPAL CORPORATION OF MAYARO / RIO CLARO CONTINUED MAYARO / GUAYAGUAYARE	RAYMOND COZIER KYRON FABIAN ONIQUE ROXANNE OMALO	55A ECCLES ROAD, GRAND LAGOON, MAYARO PIERRE ROAD, PIERREVILLE, MAYARO BEGORAT HILL, ST. ANN'S VILLAGE, MAYARO	ELECTRICAL SUPERVISOR IT SPECIALIST BUSINESSWOMAN	U.N.C. P.N.M. I.L.P.	THE RISING SUN OVER THE TRINITY HILLS ABOVE THE LETTERS U.N.C. BALISIER FLOWER A SINGLE SUGAR CANE STALK AT THE LEFT OF A PUMPING JACK ABOVE THE LETTERS ILP ENCLOSED BY TWO CIRCLES
MUNICIPAL CORPORATION OF PENAL / DEBE					
PALMISTE / HERMITAGE	ROLAND HALL HARRY BIPTAR CHARRAN KRISHNA SOOKOO	#781 BROOK HOLLOW STREET, BLOCK 5, PALMISTE 10 LUCKY STREET, LA ROMAIN 10 HILLPIECE ROAD, PHILLIPINE	RETIREE REGIONAL CO-ORDINATOR SELF EMPLOYED	U.N.C. P.N.M. I.L.P.	THE RISING SUN OVER THE TRINITY HILLS ABOVE THE LETTERS U.N.C. BALISIER FLOWER A SINGLE SUGAR CANE STALK AT THE LEFT OF A PUMPING JACK ABOVE THE LETTERS ILP ENCLOSED BY TWO CIRCLES
LA FORTUNE	SHELDON LAL CLIFFORD RAMBHAROSE ANSELM BYNOE	131 BAMBOO VILLAGE, LA ROMAIN PENAL ROCK ROAD, PENAL 38, GHANDI VILLAGE, DEBE 48C SUNSET AVENUE, RAMBERT VILLAGE, LA ROMAIN	METER READER MANAGING DIRECTOR RETIREE	U.N.C. P.N.M. I.L.P.	THE RISING SUN OVER THE TRINITY HILLS ABOVE THE LETTERS U.N.C. BALISIER FLOWER A SINGLE SUGAR CANE STALK AT THE LEFT OF A PUMPING JACK ABOVE THE LETTERS ILP ENCLOSED BY TWO CIRCLES
BRONTE	BRIAN N. JULIEN GERARD ADRIAN DAVE QUAMMIE ADRINA KERIN BROWNE-ALLAH	615 PAPOURIE ROAD, MONKEY TOWN, BARRACKPORE 19 COOPER GRANGE, ST. JOHN'S SAN FERNANDO 589B JORDAN HILL VILLAGE, CIPERO ROAD	LABOURER SELF EMPLOYED SALESMAN	U.N.C. P.N.M. I.L.P.	THE RISING SUN OVER THE TRINITY HILLS ABOVE THE LETTERS U.N.C. BALISIER FLOWER A SINGLE SUGAR CANE STALK AT THE LEFT OF A PUMPING JACK ABOVE THE LETTERS ILP ENCLOSED BY TWO CIRCLES

LOCAL GOVERNMENT ELECTIONS, 2013

NAMES, ADDRESSES, OCCUPATIONS AND PARTY AFFILIATIONS OF CANDIDATES NOMINATED FOR EACH ELECTORAL DISTRICT IN COLUMN HEADED "PARTY AFFILIATION." THE ABBREVIATIONS HAVE THE FOLLOWING MEANINGS:-

P.N.M. - PEOPLE'S NATIONAL MOVEMENT

C.O.P. - CONGRESS OF THE PEOPLE
M.S.J. - MOVEMENT FOR SOCIAL JUSTICE

SEERS - SEERS TEAM
U.N.C. - UNITED NATIONAL CONGRESS
I.L.P. - INDEPENDENT LIBERAL PARTY

ELECTORAL DISTRICT	CANDIDATE'S NAME	ADDRESS	OCCUPATION	PARTY AFFILIATION	SYMBOL
MUNICIPAL CORPORATION OF PENAL / DEBE CONTINUED					
DEBE EAST / L'ESPERANCE / UNION HALL	MARSHA JAIMUNGAL-KHAN	19A SIR LAMONT AVENUE, PHILLIPINE	FEMALE LABOURER	U.N.C.	THE RISING SUN OVER THE TRINITY HILLS ABOVE THE
	STEPHEN BRATHWAITE CLARANCE GARFIELD R. MENDOZA	5 CYPRESS BOULEVARD, UNION HALL, SAN FERNANDO #5 MENDOZA DRIVE, PHILLIPINE	RETIRED BUILDING CONTRACTOR	P.N.M. I.L.P.	LETTERS U.N.C. BALISIER FLOWER A SINGLE SUGAR CANE STALK AT THE LEFT OF A PUMPING JACK ABOVE THE LETTERS ILP ENCLOSED BY TWO CIRCLES
DEBE WEST	VIJAY DEVANAND RAMPERSAD	54 RAJU TRACE, PENAL	BUSINESSMAN	U.N.C.	THE RISING SUN OVER THE TRINITY HILLS ABOVE THE LETTERS U.N.C.
	RAJESH RAMNATH THAKOOR MOONAN	40 SUCHIT TRACE, PENAL 11 GOPIE TRACE, PENAL	ELECTRONIC TECHNICIAN RETIRED TEACHER	P.N.M. I.L.P.	BALISIER FLOWER A SINGLE SUGAR CANE STALK AT THE LEFT OF A PUMPING JACK ABOVE THE LETTERS ILP ENCLOSED BY TWO CIRCLES
PENAL	SHANTY BOODRAM	1357 S.S. ERIN ROAD, PENAL	BUSINESSWOMAN	U.N.C.	THE RISING SUN OVER THE TRINITY HILLS ABOVE THE LETTERS U.N.C.
	CECIL KOYLASS	126 SAN FRANCIQUE ROAD, PENAL	RETIRED LABOUR RELATION OFFICER	P.N.M.	BALISIER FLOWER
	DEODATH BRIDGELAL	193 CLARKE ROAD, PENAL	PROPRIETOR	I.L.P.	A SINGLE SUGAR CANE STALK AT THE LEFT OF A PUMPING JACK ABOVE THE LETTERS ILP ENCLOSED BY TWO CIRCLES
BARRACKPORE WEST	PREMCHAND SOOKOO	57 RAMAI TRACE, DEBE	RETIREE	U.N.C.	THE RISING SUN OVER THE TRINITY HILLS ABOVE THE LETTERS U.N.C.
	KARISSA COLLIN	36, HARRYPAUL VILLAGE, DIAMOND	DOCUMENT CONTROLLER	I.L.P.	A SINGLE SUGAR CANE STALK AT THE LEFT OF A PUMPING JACK ABOVE THE LETTERS ILP ENCLOSED BY TWO CIRCLES

LOCAL GOVERNMENT ELECTIONS, 2013

NAMES, ADDRESSES, OCCUPATIONS AND PARTY AFFILIATIONS OF CANDIDATES NOMINATED FOR EACH ELECTORAL DISTRICT IN COLUMN HEADED "PARTY AFFILIATION." THE ABBREVIATIONS HAVE THE FOLLOWING MEANINGS:-

P.N.M. - PEOPLE'S NATIONAL MOVEMENT C.O.P. - CONGRESS OF THE PEOPLE M.S.J. - MOVEMENT FOR SOCIAL JUSTICE SEERS - SEERS TEAM
U.N.C. - UNITED NATIONAL CONGRESS
I.L.P. - INDEPENDENT LIBERAL PARTY

ELECTORAL DISTRICT	CANDIDATE'S NAME	ADDRESS	OCCUPATION	PARTY AFFILIATION	SYMBOL
MUNICIPAL CORPORATION OF PENAL / DEBE CONTINUED					
ROCHARD / BARRACKPORE EAST	VEENA ALLADIN VISHNU RAMLAKHAN	#17 RAGOONANAN TRACE, ROCHARD ROAD, PENAL 181A RAMSINGH TRACE, ROCHARD ROAD, PENAL	HOUSEWIFE SALESMAN	P.N.M. U.N.C.	BALISIER FLOWER THE RISING SUN OVER THE TRINITY HILLS ABOVE THE
	PATRICIA LYSTRA MITCHELL-KHAN	932 PAPOURIE ROAD, BARRACKPORE	HORTICULTURIST	I.L.P.	LETTERS U.N.C. A SINGLE SUGAR CANE STALK AT THE LEFT OF A PUMPING JACK ABOVE THE LETTERS ILP ENCLOSED BY TWO CIRCLES
QUINAM / MORNE DIABLO	MARIO LINCOLN PERSADIE DIPTEE RAMNATH	18 BOWNATH TRACE PENAL 40 GOODMAN TRACE, PENAL ROCK ROAD, PENAL	MANAGER ELECTRICIAN	P.N.M. U.N.C.	BALISIER FLOWER THE RISING SUN OVER THE TRINITY HILLS ABOVE THE LETTERS U.N.C.
	RENATA BABOOLAL	76 MOOLCHAN TRACE, PENAL ROCK ROAD, PENAL	SELF-EMPLOYED	I.L.P.	A SINGLE SUGAR CANE STALK AT THE LEFT OF A PUMPING JACK ABOVE THE LETTERS ILP ENCLOSED BY TWO CIRCLES
MUNICIPAL CORPORATION OF PRINCES TOWN					
REFORM / MANAHAMBRE	TERRY GARIB RAMESH KARAPAN	330 MT. STEWART VILLAGE, PRINCES TOWN 6TH STREET EXTENSION, CORINTH SETTLEMENT STE. MADELEINE	STUDENT SUPERVISOR	P.N.M. U.N.C.	BALISIER FLOWER THE RISING SUN OVER THE TRINITY HILLS ABOVE THE LETTERS U.N.C.
	JUDY BARBARA HART	1 HART AVENUE, MANAHAMBRE ROAD, PRINCES TOWN	PROPERTY PROTECTION OFFICER	I.L.P.	A SINGLE SUGAR CANE STALK AT THE LEFT OF A PUMPING JACK ABOVE THE LETTERS ILP ENCLOSED BY TWO CIRCLES
BEN LOMOND / HARDBARGAIN / WILLIAMSVILLE	MILLICENT NORTON VASHTI SOOKHOO	48 SISTERS ROAD, HARDBARGAIN, WILLIAMSVILLE 20 GARTH ROAD, WILLIAMSVILLE	ADMINISTRATIVE ASST. (P/TIME) BUSINESSWOMAN	P.N.M. U.N.C.	BALISIER FLOWER THE RISING SUN OVER THE TRINITY HILLS ABOVE THE LETTERS U.N.C.
	KRISHNA SINGH	143 BUEN INTENTO ROAD, PRINCES TOWN	SELF-EMPLOYED	I.L.P.	A SINGLE SUGAR CANE STALK AT THE LEFT OF A PUMPING JACK ABOVE THE LETTERS ILP ENCLOSED BY TWO CIRCLES

LOCAL GOVERNMENT ELECTIONS, 2013

NAMES, ADDRESSES, OCCUPATIONS AND PARTY AFFILIATIONS OF CANDIDATES NOMINATED FOR EACH ELECTORAL DISTRICT IN COLUMN HEADED "PARTY AFFILIATION." THE ABBREVIATIONS HAVE THE FOLLOWING MEANINGS:-

P.N.M. - PEOPLE'S NATIONAL MOVEMENT C.O.P. - CONGRESS OF THE PEOPLE M.S.J. - MOVEMENT FOR SOCIAL JUSTICE SEERS - SEERS TEAM U.N.C. - UNITED NATIONAL CONGRESS I.L.P. - INDEPENDENT LIBERAL PARTY

ELECTORAL DISTRICT	CANDIDATE'S NAME	ADDRESS	OCCUPATION	PARTY AFFILIATION	SYMBOL
MUNICIPAL CORPORATION OF PRINCES TOWN CONTINUED					
ST. JULIEN/PRINCES TOWN NORTH	PATRICK MOORE LATCHMI NARINE RAMDHAN	19 PERRY YOUNG ROAD, INDIAN WALK, MORUGA 353A NAPARIMA MAYARO ROAD, ST. JULIEN VILLAGE, PRINCES TOWN	ENTREPRENEUR SELF-EMPLOYED	P.N.M. U.N.C.	BALISIER FLOWER THE RISING SUN OVER THE TRINITY HILLS ABOVE THE
	ALVIN LUTCHMAN	41 MAINGOT ROAD, ST. JULIEN, PRINCES TOWN	PERSONNEL DEV'T OFFICER	I.L.P.	LETTERS U.N.C. A SINGLE SUGAR CANE STALK AT THE LEFT OF A PUMPING JACK ABOVE THE LETTERS ILP ENCLOSED BY TWO CIRCLES
CORINTH / CEDAR HILL	STEVE SHAWN PREMCHAND	31 DERRICK AVENUE, ST. CHARLES VILLAGE, PRINCES TOWN	FIELD OFFICER	U.N.C.	THE RISING SUN OVER THE TRINITY HILLS ABOVE THE
	BASDAYE RAMADHAR	2 HIBISCUS STREET, PETIT MORNE, STE. MADELEINE	CHECKER	I.L.P.	LETTERS U.N.C. A SINGLE SUGAR CANE STALK AT THE LEFT OF A PUMPING JACK ABOVE THE LETTERS ILP ENCLOSED BY TWO CIRCLES
	RICHARD THOMPSON	8 LA PAILLE ROAD, 3RD BRANCH, JORDAN HILL	SELF EMPLOYED	P.N.M.	BALISIER FLOWER
INVERNESS / PRINCES TOWN SOUTH	JOY EMRIS CRAWFORD DERYCK DENZYL MATHURA	CRAWFORD AVENUE, CRAIGNISH VILLAGE, PRINCES TOWN #1 PALMYRA VILLAGE, PALMYRA	TEACHER SELF EMPLOYED	P.N.M. U.N.C.	BALISIER FLOWER THE RISING SUN OVER THE TRINITY HILLS ABOVE THE LETTERS U.N.C.
	TRICIA ANNE RACHEL JOHN	67 HOPE ROAD, PRINCES TOWN	BANK OFFICER	I.L.P.	A SINGLE SUGAR CANE STALK AT THE LEFT OF A PUMPING JACK ABOVE THE LETTERS ILP ENCLOSED BY TWO CIRCLES
NEW GRANT / TABLELAND	GOWRIE NARINE ROOPNARINE	10 FARMER TRACE, SANCHO ROAD, NEW GRANT	RECREATION GROUND ATTENDANT	U.N.C.	THE RISING SUN OVER THE TRINITY HILLS ABOVE THE LETTERS U.N.C.
	DAVID ADOLPHUS	14 HILL VIEW AVENUE, SIXTH COMPANY VILLAGE NEW GRANT	TERRITORY MANAGER	P.N.M.	BALISIER FLOWER
	AVANISH BAJNATHSINGH	574 TORRIB TABAQUITE ROAD, BUSY CORNER, NEW GRANT	CLERK 1	I.L.P.	A SINGLE SUGAR CANE STALK AT THE LEFT OF A PUMPING JACK ABOVE THE LETTERS ILP ENCLOSED BY TWO CIRCLES

LOCAL GOVERNMENT ELECTIONS, 2013

NAMES, ADDRESSES, OCCUPATIONS AND PARTY AFFILIATIONS OF CANDIDATES NOMINATED FOR EACH ELECTORAL DISTRICT IN COLUMN HEADED "PARTY AFFILIATION." THE ABBREVIATIONS HAVE THE FOLLOWING MEANINGS:-

P.N.M. - PEOPLE'S NATIONAL MOVEMENT

C.O.P. - CONGRESS OF THE PEOPLE
M.S.J. - MOVEMENT FOR SOCIAL JUSTICE

SEERS - SEERS TEAM
U.N.C. - UNITED NATIONAL CONGRESS
I.L.P. - INDEPENDENT LIBERAL PARTY

ELECTORAL DISTRICT	CANDIDATE'S NAME	ADDRESS	OCCUPATION	PARTY AFFILIATION	SYMBOL
MUNICIPAL CORPORATION OF PRINCES TOWN CONTINUED					
HINDUSTAN / ST. MARY'S	USHA POORANAL	268 MC NISH ROAD, HINDUSTAN, NEW GRANT	PROJECT EVALUATION OFFICER	U.N.C.	THE RISING SUN OVER THE TRINITY HILLS ABOVE THE LETTERS U.N.C.
	NATALIA MENDEZ WILTON FLAVINNEY 157 SIXTH COMPANY CIRCULAR ROAD, NEW GRANT 7 KNUTT POND TRACE, SIXTH COMPANY CIRCULAR RETIRED POLICE OFFICER	LAW STUDENT RETIRED POLICE OFFICER	P.N.M. I.L.P.	BALISIER FLOWER A SINGLE SUGAR CANE STALK AT THE LEFT OF A PUMPING JACK ABOVE THE LETTERS ILP ENCLOSED BY TWO CIRCLES	
	WILMA MOORE LUCES	125 6TH COMPANY CIRCULAR ROAD, NEW GRANT PRINCES TOWN	SOCIAL WORKER	SEERS	HEAD (A BOOK) KNOWING, HAND DEPICTS DOING AND THE HEART DEPICTS CARING
LENGUA / INDIAN WALK	SHAZRUDEEN MOHAMMED	4A LENGUA SETTLEMENT ROAD, PRINCES TWON	MANAGING DIRECTOR	U.N.C.	THE RISING SUN OVER THE TRINITY HILLS ABOVE THE LETTERS U.N.C.
	HANIFF SALAMAT SULTAN KHAN	#27 ST. CROIX ROAD, PRINCES TOWN 6N GARTH ROAD, PRINCES TOWN	BUSINESSMAN SUPERVISOR	P.N.M. I.L.P.	BALISIER FLOWER A SINGLE SUGAR CANE STALK AT THE LEFT OF A PUMPING JACK ABOVE THE LETTERS ILP ENCLOSED BY TWO CIRCLES
	RHONDA COOPER-KERNAHAN	48 CHURCH STREET, 6TH COMPANY VILLAGE, NEW GRANT, PRINCES TOWN	JOURNALIST	SEERS	HEAD (A BOOK) KNOWING, HAND DEPICTS DOING AND THE HEART DEPICTS CARING
FIFTH COMPANY	RAFI MOHAMMED	#200 REALIZE ROAD, PRINCES TOWN	HSE MANAGER	U.N.C.	THE RISING SUN OVER THE TRINITY HILLS ABOVE THE LETTERS U.N.C.
	NADIR HOSEIN ASHMEED MOHAMMED	309 MANDINGO ROAD, INDIAN WALK, PRINCES TOWN 71 CUNJAL ROAD, BARRACKPORE	GROUNDSMAN CHECKER/TIMEKEEPER	P.N.M. I.L.P.	BALISIER FLOWER A SINGLE SUGAR CANE STALK AT THE LEFT OF A PUMPING JACK ABOVE THE LETTERS ILP ENCLOSED BY TWO CIRCLES

LOCAL GOVERNMENT ELECTIONS, 2013

NAMES, ADDRESSES, OCCUPATIONS AND PARTY AFFILIATIONS OF CANDIDATES NOMINATED FOR EACH ELECTORAL DISTRICT IN COLUMN HEADED "PARTY AFFILIATION." THE ABBREVIATIONS HAVE THE FOLLOWING MEANINGS:-

P.N.M. - PEOPLE'S NATIONAL MOVEMENT C.O.P. - CONGRESS OF THE PEOPLE M.S.J. - MOVEMENT FOR SOCIAL JUSTICE SEERS - SEERS TEAM
U.N.C. - UNITED NATIONAL CONGRESS
I.L.P. - INDEPENDENT LIBERAL PARTY

ELECTORAL DISTRICT	CANDIDATE'S NAME	ADDRESS	OCCUPATION	PARTY AFFILIATION	SYMBOL
MUNICIPAL CORPORATION OF PRINCES TOWN CONTINUED MORUGA	KENWIN WILLIAMS PHILLIP GONZALES ANTHONY BAPTISTE	279 LA LUNE MORUGA #1813A BASSE TERRE, MORUGA 33 EDWARD STREET, MORUGA	BARTENDER LUMBER CONTRACTOR CHECKER	P.N.M. U.N.C. I.L.P.	BALISIER FLOWER THE RISING SUN OVER THE TRINITY HILLS ABOVE THE LETTERS U.N.C. A SINGLE SUGAR CANE STALK AT THE LEFT OF A PUMPING JACK ABOVE THE LETTERS ILP ENCLOSED BY TWO CIRCLES
MUNICIPAL CORPORATION OF SAN JUAN / LAVENTILLE					
MARACAS BAY / SANTA CRUZ / LA FILLETTE	LYNDON LARA RICHARDSON DIAZ	HOMESTEAD GARDENS, SANTA CRUZ 5 RICHARDSON LANE, SAM BOUCAUD	BUSINESSMAN MATERIAL SUPERVISOR	P.N.M. U.N.C.	BALISIER FLOWER THE RISING SUN OVER THE TRINITY HILLS ABOVE THE
	GEEWAN RAMDEEN	80 CANTARO EXTENSION, CANTARO VILLAGE, UPPER SANTA CRUZ	ENGINEERING ASST.	I.L.P.	LETTERS U.N.C. A SINGLE SUGAR CANE STALK AT THE LEFT OF A PUMPING JACK ABOVE THE LETTERS ILP ENCLOSED BY TWO CIRCLES
FEBEAU / BOURG MULATRESSE	ELDON COKER GAIL WORRELL	HARRIS HILL, LAVENTILLE ROAD 4 DESEAMAUX STREET, BOURG MULATRESSE, LOWER SANTA CRUZ	HSE CONSULTANT FACILITIES OFFICER	P.N.M. U.N.C.	BALISIER FLOWER THE RISING SUN OVER THE TRINITY HILLS ABOVE THE
	ROGER CHARLES CELESTINE	L.P. #2, PEQUETTE STREET, BOURG MULATRESSE, LOWER SANTA CRUZ	CHECKER	I.L.P.	LETTERS U.N.C. A SINGLE SUGAR CANE STALK AT THE LEFT OF A PUMPING JACK ABOVE THE LETTERS ILP ENCLOSED BY TWO CIRCLES
MORVANT	FRANZ LAMBKIN	NO. 35 CIPRIANI STREET, MORVANT	PETROLEUM MEASUREMENT SPECIALIST	P.N.M.	BALISIER FLOWER
	KATHY ANN FRANCIS	BLDG. NO 2 APT.1-2, ALMOND DRIVE, MORVANT	DIRECTOR	U.N.C.	THE RISING SUN OVER THE TRINITY HILLS ABOVE THE LETTERS U.N.C.
	KERWIN BUCCHAN	13 GERBERA AVENUE, COCONUT DRIVE, MORVANT	SELF-EMPLOYED	I.L.P.	A SINGLE SUGAR CANE STALK AT THE LEFT OF A PUMPING JACK ABOVE THE LETTERS ILP ENCLOSED BY TWO CIRCLES

LOCAL GOVERNMENT ELECTIONS, 2013

NAMES, ADDRESSES, OCCUPATIONS AND PARTY AFFILIATIONS OF CANDIDATES NOMINATED FOR EACH ELECTORAL DISTRICT IN COLUMN HEADED "PARTY AFFILIATION." THE ABBREVIATIONS HAVE THE FOLLOWING MEANINGS:-

P.N.M. - PEOPLE'S NATIONAL MOVEMENT C.O.P. - CONGRESS OF THE PEOPLE M.S.J. - MOVEMENT FOR SOCIAL JUSTICE SEERS - SEERS TEAM U.N.C. - UNITED NATIONAL CONGRESS I.L.P. - INDEPENDENT LIBERAL PARTY

ELECTORAL DISTRICT	CANDIDATE'S NAME	ADDRESS	OCCUPATION	PARTY AFFILIATION	SYMBOL
MUNICIPAL CORPORATION OF SAN JUAN / LAVENTILLE CONTINUED					
CALEDONIA / UPPER MALICK	KWESI ANTOINE NIGEL QUASHIE	APT. 41 LOWER SIXTH AVENUE, BARATARIA 2 ALMOND DRIVE, MORVANT	SALES MANAGER REGIONAL SUPERVISOR	P.N.M. U.N.C.	BALISIER FLOWER THE RISING SUN OVER THE TRINITY HILLS ABOVE THE
	CHRISTA JONES	5 GARRICK STREET, 2ND CALEDONIA, MORVANT	CLERK	I.L.P.	LETTERS U.N.C. A SINGLE SUGAR CANE STALK AT THE LEFT OF A PUMPING JACK ABOVE THE LETTERS ILP ENCLOSED BY TWO CIRCLES
ST. ANN'S / CASCADE / MON REPOS WEST	SHERWYN DEXTER JONES DENISE ANN ROBINSON	72 ARIAPITA ROAD 59 SUPERVILLE HILL, CHINAPOO VILLAGE, MORVANT	A/C CONTRACTOR PERSONAL DEV'T OFFICER	P.N.M. U.N.C.	BALISIER FLOWER THE RISING SUN OVER THE TRINITY HILLS ABOVE THE LETTERS U.N.C.
	KENRICK PREUDHOMME	1 LISA AVE. PLAISANCE, ARIAPITA ROAD, ST. ANN'S	TELEPHONE TECHNICIAN	I.L.P.	A SINGLE SUGAR CANE STALK AT THE LEFT OF A PUMPING JACK ABOVE THE LETTERS ILP ENCLOSED BY TWO CIRCLES
ST. BARB'S / CHINAPOO	JASON C. ALEXANDER RUSENA MAPP	32 TROU MACAQUE , SUCCESS VILLAGE, LAVENTILLE 1ST HAMLET TRACE, UPPER ST. BARB'S ROAD, LAVENTILLE	QHSE COORDINATOR	P.N.M. U.N.C.	BALISIER FLOWER THE RISING SUN OVER THE TRINITY HILLS ABOVE THE LETTERS U.N.C.
	HUGH RODRIGUEZ	47 ST. BARB'S LAVENTILLE	SELF-EMPLOYED	I.L.P.	A SINGLE SUGAR CANE STALK AT THE LEFT OF A PUMPING JACK ABOVE THE LETTERS ILP ENCLOSED BY TWO CIRCLES
BEETHAM / PICTON	AKIL AUDAIN ELVON JONES	#1 UPPER WHARTON STREET, LAVENTILLE 14 PRIZGAR LANDS, LAVENTILLE	TEAM LEADER PAINTER	P.N.M. U.N.C.	BALISIER FLOWER THE RISING SUN OVER THE TRINITY HILLS ABOVE THE
	ANDERSON WILFRED B. FRANCIS	19 UPPER PICTON ROAD, LAVENTILLE	DRIVER/CONDUCTOR	I.L.P.	LETTERS U.N.C. A SINGLE SUGAR CANE STALK AT THE LEFT OF A PUMPING JACK ABOVE THE LETTERS ILP ENCLOSED BY TWO CIRCLES

LOCAL GOVERNMENT ELECTIONS, 2013

NAMES, ADDRESSES, OCCUPATIONS AND PARTY AFFILIATIONS OF CANDIDATES NOMINATED FOR EACH ELECTORAL DISTRICT IN COLUMN HEADED "PARTY AFFILIATION." THE ABBREVIATIONS HAVE THE FOLLOWING MEANINGS:-

P.N.M. - PEOPLE'S NATIONAL MOVEMENT C.O.P. - CONGRESS OF THE PEOPLE M.S.J. - MOVEMENT FOR SOCIAL JUSTICE SEERS - SEERS TEAM
U.N.C. - UNITED NATIONAL CONGRESS
I.L.P. - INDEPENDENT LIBERAL PARTY

ELECTORAL DISTRICT	CANDIDATE'S NAME	ADDRESS	OCCUPATION	PARTY AFFILIATION	SYMBOL
MUNICIPAL CORPORATION OF SAN JUAN / LAVENTILLE CONTINUED					
SUCCESS / TROU MACAQUE	ADANNA S. GRIFFITH-GORDON GEORGIA SCOTT	19 UPPER THOMASINE STREET, SUCCESS VILLAGE 152 OLD ST. JOSEPH ROAD, LAVENTILLE	CLERK 1 SUPERVISOR BUSINESSMAN	P.N.M. U.N.C.	BALISIER FLOWER THE RISING SUN OVER THE TRINITY HILLS ABOVE THE
	TRENT HOLDIP	175 LADY YOUNG AVENUE, MORVANT	WELDING	I.L.P.	LETTERS U.N.C. A SINGLE SUGAR CANE STALK AT THE LEFT OF A PUMPING JACK ABOVE THE LETTERS ILP ENCLOSED BY TWO CIRCLES
ARANGUEZ / WARNER VILLAGE	GOBIN DIAL SHELDON HEMRAJ JAGESSAR	#18 ABDOOL YOUNG STREET, ARANGUEZ 41 SECOND PANCHOO LANE, BOUNDARY ROAD, SAN JUAN	FARMER FIELD OFFICER	P.N.M. U.N.C.	BALISIER FLOWER THE RISING SUN OVER THE TRINITY HILLS ABOVE THE LETTERS U.N.C.
	RAVI HARRYPERSAD	50 CYPRUS TRACE, EL SOCORRO, SAN JUAN	NETWORK SUPPORT TECHNICIAN	I.L.P.	A SINGLE SUGAR CANE STALK AT THE LEFT OF A PUMPING JACK ABOVE THE LETTERS ILP ENCLOSED BY TWO CIRCLES
BARATARIA	PERNELL TROY BRUNO VIJAY ANTHONY MAHABIR	149 BOSCOE HOLDER PLACE, BARATARIA 29 OCEAN AVENUE DON MIGUEL ROAD, SAN JUAN	CONTRACTOR COMMUNICATION SPECIALIST	P.N.M. U.N.C.	BALISIER FLOWER THE RISING SUN OVER THE TRINITY HILLS ABOVE THE
	LAWRENCE MARK	64 HINGOO LANDS, EL SOCORRO	RETIRED POLICE OFFICER	I.L.P.	LETTERS U.N.C. A SINGLE SUGAR CANE STALK AT THE LEFT OF A PUMPING JACK ABOVE THE LETTERS ILP ENCLOSED BY TWO CIRCLES
PETIT BOURG / MOUNT LAMBERT / CHAMPS FLEURS	JAMILA AHING	162 PARK AVENUE, MT. HOPE	SECRETARY/DATA ENTRY CLERK	U.N.C.	THE RISING SUN OVER THE TRINITY HILLS ABOVE THE
	BRITT CARMINO BRENT PEREZ	127 PARK AVENUE, MT. HOPE UPPER BUSHE STREET EXT. PETIT BOURG	FACILITIES MANAGER HEALTH WORKER	P.N.M. I.L.P.	LETTERS U.N.C. BALISIER FLOWER A SINGLE SUGAR CANE STALK AT THE LEFT OF A PUMPING JACK ABOVE THE LETTERS ILP ENCLOSED BY
	CASSANDRA TOMMY-DABREO	32 MT. D'OR ROAD, CHAMP FLEURS	FACTORY WORKER	M.S.J.	TWO CIRCLES SCALES OF EQUITY

APPENDIX VIII LOCAL GOVERNMENT ELECTIONS, 2013

NAMES, ADDRESSES, OCCUPATIONS AND PARTY AFFILIATIONS OF CANDIDATES NOMINATED FOR EACH ELECTORAL DISTRICT IN COLUMN HEADED "PARTY AFFILIATION." THE ABBREVIATIONS HAVE THE FOLLOWING MEANINGS:-

P.N.M. - PEOPLE'S NATIONAL MOVEMENT C.O.P. - CONGRESS OF THE PEOPLE M.S.J. - MOVEMENT FOR SOCIAL JUSTICE SEERS - SEERS TEAM
U.N.C. - UNITED NATIONAL CONGRESS
I.L.P. - INDEPENDENT LIBERAL PARTY

ELECTORAL DISTRICT	CANDIDATE'S NAME	ADDRESS	OCCUPATION	PARTY AFFILIATION	SYMBOL
MUNICIPAL CORPORATION OF SAN JUAN / LAVENTILLE CONTINUED					
SAN JUAN EAST	RAPHAEL ADOLPHUS JOHN PREMABKAKTI SAMAROO-DOOKHAN	23 MAITAGUAL ROAD 4 ABDOOL YOUNG STREET, ARANGUEZ	PRODUCTION CONTROL OFFICER BUSINESSWOMAN	P.N.M. U.N.C.	BALISIER FLOWER THE RISING SUN OVER THE TRINITY HILLS ABOVE THE
	MERVIN RAVI RAMSUNDAR	52 CHENETTE DRIVE, EL SOCORRO	FISH INSPECTOR	I.L.P.	LETTERS U.N.C. A SINGLE SUGAR CANE STALK AT THE LEFT OF A PUMPING JACK ABOVE THE LETTERS ILP ENCLOSED BY TWO CIRCLES
SAN JUAN WEST	JODI JOHNSON DEBRA GIBBS	60 SECOND STREET, SAN JUAN 17 WEEKES TRACE	UWI STUDENT CONTRACTOR	P.N.M. U.N.C.	BALISIER FLOWER THE RISING SUN OVER THE TRINITY HILLS ABOVE THE
	LINSING THOMAS	30 REAL STREET, SAN JUAN	TECHNICIAN	I.L.P.	LETTERS U.N.C. A SINGLE SUGAR CANE STALK AT THE LEFT OF A PUMPING JACK ABOVE THE LETTERS ILP ENCLOSED BY TWO CIRCLES
MUNICIPAL CORPORATION OF SANGRE GRANDE					
TOCO / FISHING POND	AVIN GLAUD	SAMUEL STREET, MATELOT	FIELD OFFICER	U.N.C.	THE RISING SUN OVER THE TRINITY HILLS ABOVE THE
	MARTIN RONDON GLENROY LEARIE LINCOLN	PARIA MAIN ROAD, MATELOT GRANDE RIVIERE	UNEMPLOYED SANITATION WORKER	P.N.M. I.L.P.	LETTERS U.N.C. BALISIER FLOWER A SINGLE SUGAR CANE STALK AT THE LEFT OF A PUMPING JACK ABOVE THE LETTERS ILP ENCLOSED BY TWO CIRCLES
VALENCIA	ANDREW MARK FRANCOIS	103 CYP CRESCENT, VALENCIA	LABOURER	U.N.C.	THE RISING SUN OVER THE TRINITY HILLS ABOVE THE LETTERS U.N.C.
	SIMONE TURNYKA GILL SHANE DE SILVA	VALENCIA 21 ALEXANDER STREET, VALENCIA	ENTREPRENEUR TEACHER	P.N.M. I.L.P.	BALISIER FLOWER A SINGLE SUGAR CANE STALK AT THE LEFT OF A PUMPING JACK ABOVE THE LETTERS ILP ENCLOSED BY TWO CIRCLES

LOCAL GOVERNMENT ELECTIONS, 2013

NAMES, ADDRESSES, OCCUPATIONS AND PARTY AFFILIATIONS OF CANDIDATES NOMINATED FOR EACH ELECTORAL DISTRICT IN COLUMN HEADED "PARTY AFFILIATION." THE ABBREVIATIONS HAVE THE FOLLOWING MEANINGS:-

P.N.M. - PEOPLE'S NATIONAL MOVEMENT

C.O.P. - CONGRESS OF THE PEOPLE M.S.J. - MOVEMENT FOR SOCIAL JUSTICE

SEERS - SEERS TEAM
U.N.C. - UNITED NATIONAL CONGRESS
I.L.P. - INDEPENDENT LIBERAL PARTY

ELECTORAL DISTRICT	CANDIDATE'S NAME	ADDRESS	OCCUPATION	PARTY AFFILIATION	SYMBOL
MUNICIPAL CORPORATION OF SANGRE GRANDE CONTINUED					
MANZANILLA	ANNAND SOODEEN	103, PLUM ROAD	LABOURER	U.N.C.	THE RISING SUN OVER THE TRINITY HILLS ABOVE THE
	BHARATH BARRY LOCHAN KENWYN CLYDE PHILLIP	GAJADHAR ROAD, SANGRE GRANDE 226 PLUM ROAD, MANZANILLA	BUSINESS PROPRIETOR BUILDING CONTRACTOR	P.N.M. I.L.P.	LETTERS U.N.C. BALISIER FLOWER A SINGLE SUGAR CANE STALK AT THE LEFT OF A PUMPING JACK ABOVE THE LETTERS ILP ENCLOSED BY TWO CIRCLES
SANGRE GRANDE SOUTH	AZIM ALI PATRICIA DEBBIE ANN HARRIS	MC SHINE STREET, SANGRE GRANDE LP #33, JUNCTION ROAD, SANGRE GRANDE	BUSINESSMAN ADMINISTRATIVE OFFICER	P.N.M. U.N.C.	BALISIER FLOWER THE RISING SUN OVER THE TRINITY HILLS ABOVE THE LETTERS U.N.C.
	KENNICK SUEPAUL	LOVERSVILLE, COAL MINE, SANGRE GRANDE	MAXI OWNER/DRIVER	I.L.P.	A SINGLE SUGAR CANE STALK AT THE LEFT OF A PUMPING JACK ABOVE THE LETTERS ILP ENCLOSED BY TWO CIRCLES
VEGA DE OROPOUCHE	DARYL RAMPERSAD RAVI LAKHAN	3.5 MM TOCO ROAD, VEGA DE OROPOUCHE 3, BRIERLEY STREET, SANGRE GRANDE	AGRICULTURE OFFICER 1 SALESMAN	P.N.M. U.N.C.	BALISIER FLOWER THE RISING SUN OVER THE TRINITY HILLS ABOVE THE LETTERS U.N.C.
	MICHELLE DIAZ-THOMAS	88, VEGA DE OROPOUCHE, TOCO ROAD, SANGRE GRANDE	ECCE TEACHER	I.L.P.	A SINGLE SUGAR CANE STALK AT THE LEFT OF A PUMPING JACK ABOVE THE LETTERS ILP ENCLOSED BY TWO CIRCLES
SANGRE GRANDE NORTH WEST	DYANAN MARAJ	RAMOUTAR STREET, SANGRE GRANDE SANGRE GRANDE	PLUMBER	U.N.C.	THE RISING SUN OVER THE TRINITY HILLS ABOVE THE
	ALICIA THOMAS QUINCY DAMIAN LUCES	GUAICO VILLAGE STREET NO . 4, SANGRE GRANDE 69 MAHOGANY DRIVE, NORTH EASTERN SETTLEMENT, SANGRE GRANDE	PAYROLL CLERK UNEMPLOYED	P.N.M. I.L.P.	LETTERS U.N.C. BALISIER FLOWER A SINGLE SUGAR CANE STALK AT THE LEFT OF A PUMPING JACK ABOVE THE LETTERS ILP ENCLOSED BY TWO CIRCLES

LOCAL GOVERNMENT ELECTIONS, 2013

NAMES, ADDRESSES, OCCUPATIONS AND PARTY AFFILIATIONS OF CANDIDATES NOMINATED FOR EACH ELECTORAL DISTRICT IN COLUMN HEADED "PARTY AFFILIATION." THE ABBREVIATIONS HAVE THE FOLLOWING MEANINGS:-

P.N.M. - PEOPLE'S NATIONAL MOVEMENT C.O.P. - CONGRESS OF THE PEOPLE M.S.J. - MOVEMENT FOR SOCIAL JUSTICE SEERS - SEERS TEAM
U.N.C. - UNITED NATIONAL CONGRESS
I.L.P. - INDEPENDENT LIBERAL PARTY

ELECTORAL DISTRICT	CANDIDATE'S NAME	ADDRESS	OCCUPATION	PARTY AFFILIATION	SYMBOL
MUNICIPAL CORPORATION OF SANGRE GRANDE CONTINUED					
SANGRE GRANDE NORTHEAST	AFTAN DAVID	157 FOSTER ROAD, SANGRE GRANDE	SELF EMPLOYED	U.N.C.	THE RISING SUN OVER THE
	LORRAINE HEATH CRYSTAL ADAELE CHARLES	21 GREEN ACRES, FOSTER ROAD, SANGRE GRANDE 2 SKINNER STREET, SANGRE GRANDE	LEGAL OFFICER TEACHER	P.N.M. I.L.P.	TRINITY HILLS ABOVE THE LETTERS U.N.C. BALISIER FLOWER A SINGLE SUGAR CANE STALK AT THE LEFT OF A PUMPING JACK ABOVE THE LETTERS ILP ENCLOSED BY TWO CIRCLES
CUMUTO / TAMANA	HAZRAT ALI RAJCOOMAR BHAGALOO ZALINA BESAI	GUAICO TAMANA 31/2 MM GUAICO TAMANA ROAD, CUNARIPO 97 CUMUTO MAIN ROAD, CUMUTO	BUSINESSMAN ACCOUNT EXECUTIVE SECRETARY	P.N.M. U.N.C. I.L.P.	BALISIER FLOWER THE RISING SUN OVER THE TRINITY HILLS ABOVE THE LETTERS U.N.C. A SINGLE SUGAR CANE
	ZALINA DEGAL	37 COMOTO MAIN NOAD, COMOTO	SECRETARY	I.L.F.	STALK AT THE LEFT OF A PUMPING JACK ABOVE THE LETTERS ILP ENCLOSED BY TWO CIRCLES
MUNICIPAL CORPORATION OF SIPARIA					
AVOCAT / SAN FRANCIQUE NORTH	RAJWANTEE BULLOCK	#35 RAMROOPSINGH TRACE, SAN FRANCIQUE	RETIRED TEACHER	U.N.C.	THE RISING SUN OVER THE TRINITY HILLS ABOVE THE
	TRICIA KALOUTIE TOYKAM	19 DOORBASSA BRANCH TRACE NO. 4, SAN FRANCIQUE ROAD, PENAL	BROADCASTING MARKETING SPECIALIST	P.N.M.	LETTERS U.N.C. BALISIER FLOWER
	SEUKARAN SOOKRAM	ST. JOHN TRACE, AVOCAT, FYZABAD	SECURITY OFFICER	I.L.P.	A SINGLE SUGAR CANE STALK AT THE LEFT OF A PUMPING JACK ABOVE THE LETTERS ILP ENCLOSED BY TWO CIRCLES
SIPARIA EAST / SAN FRANCIQUE SOUTH	LEO CHRISTIANI DOODNATH	#2 REYES TRACE, SYNE VILLAGE, PENAL	CHAIRMAN	U.N.C.	THE RISING SUN OVER THE TRINITY HILLS ABOVE THE LETTERS U.N.C.
	UTILDA EMMA WHARWOOD CHRISTINE-ANNE FLORETTA ROGERS	7 DE BOULET STREET, DE GANNES VILLAGE, SIPARIA 30 ROBERT HILL, SIPARIA	RETIRED PUBLIC SERVANT CHECKER	P.N.M. I.L.P.	BALISIER FLOWER A SINGLE SUGAR CANE STALK AT THE LEFT OF A PUMPING JACK ABOVE THE LETTERS ILP ENCLOSED BY TWO CIRCLES

LOCAL GOVERNMENT ELECTIONS, 2013

NAMES, ADDRESSES, OCCUPATIONS AND PARTY AFFILIATIONS OF CANDIDATES NOMINATED FOR EACH ELECTORAL DISTRICT IN COLUMN HEADED "PARTY AFFILIATION." THE ABBREVIATIONS HAVE THE FOLLOWING MEANINGS:-

P.N.M. - PEOPLE'S NATIONAL MOVEMENT C.O.P. - CONGRESS OF THE PEOPLE M.S.J. - MOVEMENT FOR SOCIAL JUSTICE SEERS - SEERS TEAM
U.N.C. - UNITED NATIONAL CONGRESS
I.L.P. - INDEPENDENT LIBERAL PARTY

ELECTORAL DISTRICT	CANDIDATE'S NAME	ADDRESS	OCCUPATION	PARTY AFFILIATION	SYMBOL
MUNICIPAL CORPORATION OF SIPARIA CONTINUED					
SIPARIA WEST / FYZABAD	MAURICE ALEXANDER DOODNATH MAYRHOO	#18 ZACHARIAH AVENUE, THICK VILLAGE, SIPARIA ROAD #115 ACKBAR TRACE, SIPARIA OLD ROAD	TEACHER BUSINESSMAN	P.N.M. U.N.C.	BALISIER FLOWER THE RISING SUN OVER THE TRINITY HILLS ABOVE THE
	ALSTON BRIAN BROWN	11 KHAN STREET, FYZABAD	STERILE SERVICE TECHNICIAN	I.L.P.	LETTERS U.N.C. A SINGLE SUGAR CANE STALK AT THE LEFT OF A PUMPING JACK ABOVE THE LETTERS ILP ENCLOSED BY TWO CIRCLES
OTAHEITE / ROUSILLAC	ANAND MAHARAJ CHANARDAYE RAMADHARSINGH	426 SOUTHERN MAIN ROAD, ROUSILLAC 100A GRANTS ROAD, ROUSILLAC	PROPRIETOR CHIEF EXECUTIVE OFFICER	P.N.M. U.N.C.	BALISIER FLOWER THE RISING SUN OVER THE TRINITY HILLS ABOVE THE
	KRISHNANAND BISSOON	4 NANCY DRIVE, DOW VILLAGE, SOUTH OROPOUCHE	CONTRACTOR	I.L.P.	LETTERS U.N.C. A SINGLE SUGAR CANE STALK AT THE LEFT OF A PUMPING JACK ABOVE THE LETTERS ILP ENCLOSED BY TWO CIRCLES
BRIGHTON / VESSIGNY	GERALD DEBESETTE CHARMAINE FRANCIS	2 MARSHALL STREET, LA BREA 52 COFFEE STREET, LA BREA	PERSINNEL ASST. 1 ASST. CO-ORDINATOR	P.N.M. U.N.C.	BALISIER FLOWER THE RISING SUN OVER THE TRINITY HILLS ABOVE THE
	SHAWN EDMUND	16 INDUSTRY LANE, LA BREA	COMMUNITY CO-ORDINATOR	I.L.P.	LETTERS U.N.C. A SINGLE SUGAR CANE STALK AT THE LEFT OF A PUMPING JACK ABOVE THE LETTERS ILP ENCLOSED BY TWO CIRCLES
	PATRICE TRICIA EDWARDS	27 B.P. STREET, VANCE RIVER	SANITATION WORKER	M.S.J.	SCALES OF EQUITY
MON DESIR	RANDOLPH ARCHIE DERYCK COLLIN BOWRIN	69 MON DESIR, FYZABAD 16A JOHN JULES TRACE, DELHI ROAD, FYZABAD	TSTT TECHNICIAN ENGINEERING ASST.	P.N.M. U.N.C.	BALISIER FLOWER THE RISING SUN OVER THE TRINITY HILLS ABOVE THE
	ROGER SUPERSAD	239 MAIN ROAD, FYZABAD	PROPRIETOR	I.L.P.	LETTERS U.N.C. A SINGLE SUGAR CANE STALK AT THE LEFT OF A PUMPING JACK ABOVE THE LETTERS ILP ENCLOSED BY TWO CIRCLES

LOCAL GOVERNMENT ELECTIONS, 2013

NAMES, ADDRESSES, OCCUPATIONS AND PARTY AFFILIATIONS OF CANDIDATES NOMINATED FOR EACH ELECTORAL DISTRICT IN COLUMN HEADED "PARTY AFFILIATION." THE ABBREVIATIONS HAVE THE FOLLOWING MEANINGS:-

P.N.M. - PEOPLE'S NATIONAL MOVEMENT

C.O.P. - CONGRESS OF THE PEOPLE

M.S.J. - MOVEMENT FOR SOCIAL JUSTICE

SEERS - SEERS TEAM
U.N.C. - UNITED NATIONAL CONGRESS
I.L.P. - INDEPENDENT LIBERAL PARTY

ELECTORAL DISTRICT	CANDIDATE'S NAME	ADDRESS	OCCUPATION	PARTY AFFILIATION	SYMBOL
MUNICIPAL CORPORATION OF SIPARIA CONTINUED					
CEDROS	RAMESH SEWNAL	HENRY STREET, BONASSE VILLAGE, CEDROS	CONSTRUCTION WORKER	U.N.C.	THE RISING SUN OVER THE TRINITY HILLS ABOVE THE
	DENISE CHERYL JOSEPH LYVON NURSE	102 FULLERTON VILLAGE, CEDROS 90 BEACH ROAD, FULLERTON VILLAGE, CEDROS	CLERICAL ASSISTANT LABOURER		LETTERS U.N.C. BALISIER FLOWER A SINGLE SUGAR CANE STALK AT THE LEFT OF A PUMPING JACK ABOVE THE LETTERS ILP ENCLOSED BY TWO CIRCLES
ERIN	ARLENE RAMDEO GODFREY ALEXIS	1498 ARENA VILLAGE, ERIN 1001 SS ERIN ROAD, PALO SECO	OFFICE MANAGER BUSINESSMAN	P.N.M. U.N.C.	BALISIER FLOWER THE RISING SUN OVER THE TRINITY HILLS ABOVE THE LETTERS U.N.C.
	JUNIOR SELWYN FRANCOIS	53/6 WADELLE VILLAGE, SANTA FLORA	TECHNICAL ASST.	I.L.P.	A SINGLE SUGAR CANE STALK AT THE LEFT OF A PUMPING JACK ABOVE THE LETTERS ILP ENCLOSED BY TWO CIRCLES
	THEOPHILIUS PHILLIP HENRY	RANCHO QUEMADO	E & I FOREMAN	M.S.J.	SCALES OF EQUITY
PALO SECO	CHRISTINE NEPTUNE FAROUK MOHAMMED	53, WADDELL VILLAGE, SANTA FLORA 16 ROAD, PALO SECO	RETIRED POSTAL OFFICER 1 SUPERVISOR	P.N.M. U.N.C.	BALISIER FLOWER THE RISING SUN OVER THE TRINITY HILLS ABOVE THE
	KNOLLY MARSHALL	8A AGAPITO TRACE, SANTA FLORA	PORT POLICE	I.L.P.	LETTERS U.N.C. A SINGLE SUGAR CANE STALK AT THE LEFT OF A PUMPING JACK ABOVE THE LETTERS ILP ENCLOSED BY
	PHILBERT FESTUS L. THOMAS	PALO SECO SETTLEMENT	UTILITY OPERATOR	M.S.J.	TWO CIRCLES SCALES OF EQUITY
MUNICIPAL CORPORATION OF TUNAPUNA					
MARACAS / SANTA MAGARITA	NILE POLLARD MARTIN SEAN GONZALES MARIA MATAMORO	BON AIR WEST AROUCA 52, SAN GREGORIO ROAD, MARACAS, ST. JOSEPH 20 EL CHORRO ROAD, MARACAS, ST. JOSEPH	COMPUTER OPERATOR 1 BUSINESS OWNER ADMINISTRATIVE ASST.	C.O.P. P.N.M. I.L.P.	CIRCLE OF CIRCLES BALISIER FLOWER A SINGLE SUGAR CANE STALK AT THE LEFT OF A PUMPING JACK ABOVE THE LETTERS ILP ENCLOSED BY TWO CIRCLES
	SHARON CUMBERBATCH	61, ACONO ROAD, MARACAS	CSR	M.S.J.	SCALES OF EQUITY

LOCAL GOVERNMENT ELECTIONS, 2013

NAMES, ADDRESSES, OCCUPATIONS AND PARTY AFFILIATIONS OF CANDIDATES NOMINATED FOR EACH ELECTORAL DISTRICT IN COLUMN HEADED "PARTY AFFILIATION." THE ABBREVIATIONS HAVE THE FOLLOWING MEANINGS:-

P.N.M. - PEOPLE'S NATIONAL MOVEMENT C.O.P. - CONGRESS OF THE PEOPLE M.S.J. - MOVEMENT FOR SOCIAL JUSTICE SEERS - SEERS TEAM
U.N.C. - UNITED NATIONAL CONGRESS
I.L.P. - INDEPENDENT LIBERAL PARTY

ELECTORAL DISTRICT	CANDIDATE'S NAME	ADDRESS	OCCUPATION	PARTY AFFILIATION	SYMBOL
MUNICIPAL CORPORATION OF TUNAPUNA CONTINUED					
AUZONVILLE / TUNAPUNA	ESMOND IRVING FORDE	LOT #8 SAVANNAH GARDENS, ORANGE GROVE, TRINCITY	COMMUNITY SOCIAL WORKER	P.N.M.	BALISIER FLOWER
	ALICIA SHARPE CHARLENE EDWARDS	GREEN STREET, TUNAPUNA 54, ST. MICHAEL ROAD, ST. JIHN ROAD, ST. AUGUSTINE	FASHION DESIGNER SELF-EMPLOYED	C.O.P. I.L.P.	CIRCLE OF CIRCLES A SINGLE SUGAR CANE STALK AT THE LEFT OF A PUMPING JACK ABOVE THE LETTERS ILP ENCLOSED BY TWO CIRCLES
CUREPE / PASEA	NATALIE PETERS ANITA SEERAM	19, STELLA STREET, CUREPE 20, RAPSEY STREET, CUREPE	ASST. SECRETARY SNR. HUMAN RESOURCE	P.N.M. C.O.P.	BALISIER FLOWER CIRCLE OF CIRCLES
	ROSANNA SOOKDEO	50C, JACKIE STREET, PASEA, TUNAPUNA	SPECIALIST RETIREE	I.L.P.	A SINGLE SUGAR CANE STALK AT THE LEFT OF A PUMPING JACK ABOVE THE LETTERS ILP ENCLOSED BY TWO CIRCLES
CAURA / PARADISE / TACARIGUA	SOOKDEO PRAKASH BARATH SUZY ROHINI DHORAY	NO. 17, KASSIE EXTENSION, EL DORADO 12, D'ANDRADE ST. TACARIGUA	SELF EMPLOYED ADMINISTRATIVE ASST.	C.O.P. I.L.P.	CIRCLE OF CIRCLES A SINGLE SUGAR CANE STALK AT THE LEFT OF A PUMPING JACK ABOVE THE LETTERS ILP ENCLOSED BY TWO CIRCLES
	AARON THOMAS LOUL RAMPERSAD	7, SESAME STREET, TUNAPUNA 34, PENTECOSTAL ROAD	RESEARCH OFFICER MATERIAL SUPERVISOR	P.N.M. IND.	BALISIER FLOWER THE HEART
MACOYA / TRINCITY	RIA BOODOO JOEL ERROL WARRICK ANEELA BINDA CHOON	#5, ALI STREET, PASEA, TUNAPUNA 5, 2ND STREET EAST, CANE FARM AVENUE, TRINCITY 51, BOODOO ST. EL DORADO VILLAGE, TACARIGUA	FINANCIAL ANALYST RETIRED TECAHER 1 FARMER	C.O.P. P.N.M. I.L.P.	CIRCLE OF CIRCLES BALISIER FLOWER A SINGLE SUGAR CANE STALK AT THE LEFT OF A PUMPING JACK ABOVE THE LETTERS ILP ENCLOSED BY TWO CIRCLES
	EARL ANDREWS	4, VANDA STREET, MACOYA GARDENS	ELECTRICIAN	M.S.J.	SCALES OF EQUITY
FIVER RIVERS / LOPINOT	TOVA LIN BARTHOLOMEW DIANNE BISHOP JANELLE PETRA WENDY SEBASTIEN	20 SEVENTH STREET, FIVE RIVERS, AROUCA 2 BON AIR NORTH, AROUCA 44 RAINBOW CRESCENT, FIVE RIVERS, AROUCA	RESEARCH ASST. HOUSEWIFE VICTIM AND WITNESS SUPPORT OFFICER	P.N.M. C.O.P. I.L.P.	BALISIER FLOWER CIRCLE OF CIRCLES A SINGLE SUGAR CANE STALK AT THE LEFT OF A PUMPING JACK ABOVE THE LETTERS ILP ENCLOSED BY TWO CIRCLES

LOCAL GOVERNMENT ELECTIONS, 2013

NAMES, ADDRESSES, OCCUPATIONS AND PARTY AFFILIATIONS OF CANDIDATES NOMINATED FOR EACH ELECTORAL DISTRICT IN COLUMN HEADED "PARTY AFFILIATION." THE ABBREVIATIONS HAVE THE FOLLOWING MEANINGS:-

P.N.M. - PEOPLE'S NATIONAL MOVEMENT C.O.P. - CONGRESS OF THE PEOPLE M.S.J. - MOVEMENT FOR SOCIAL JUSTICE SEERS - SEERS TEAM
U.N.C. - UNITED NATIONAL CONGRESS
I.L.P. - INDEPENDENT LIBERAL PARTY

ELECTORAL DISTRICT	CANDIDATE'S NAME	ADDRESS	OCCUPATION	PARTY AFFILIATION	SYMBOL
MUNICIPAL CORPORATION OF TUNAPUNA CONTINUED BON AIR / AROUCA / CANE FARM	RALPH HARDING PAUL JASON LEACOCK CHRISHAN MAHARAJ	66 EASTERN MAIN ROAD, AROUCA 85 MAPLE DRIVE, NUGFW LOPINOT DEVELOPMENT 116, EASTERN MAIN ROAD, TACARIGUA	SAFETY OFFICER HUMAN RESOURCE OFFICER LANDLORD	C.O.P. P.N.M. I.L.P.	CIRCLE OF CIRCLES BALISIER FLOWER A SINGLE SUGAR CANE STALK AT THE LEFT OF A PUMPING JACK ABOVE THE LETTERS ILP ENCLOSED BY TWO CIRCLES
VALSAYN / ST. JOSEPH	MARCIA ANGELA CHAN PAK SEEMA RAMSARAN-AUGUSTINE SHALISHA SINGH	15, LONGDEN STREET, ST. JOSEPH 61, NORTHERN AVENUE, BAMBOO SETTLEMENT NO. 3 4, DALIPSINGH DR. BAMBOO NO.3, VALSAYN	HAIR STYLIST/TRICHOLOGIST SECRETARY FOREMAN	P.N.M. C.O.P. I.L.P.	BALISIER FLOWER CIRCLE OF CIRCLES A SINGLE SUGAR CANE STALK AT THE LEFT OF A PUMPING JACK ABOVE THE LETTERS ILP ENCLOSED BY TWO CIRCLES
KELLY VILLAGE / WARRENVILLE	DANIEL LALL GAYANAND SITRAM RENEERA CHAN	10 LACKPATH STREET, TUNAPUNA 7, MON PLASIR ROAD, CUNUPIA RAMLAL TRACE	SALES EXECUTIVE BUSINESSMAN FARMER	P.N.M. C.O.P. I.L.P.	BALISIER FLOWER CIRCLE OF CIRCLES A SINGLE SUGAR CANE STALK AT THE LEFT OF A PUMPING JACK ABOVE THE LETTERS ILP ENCLOSED BY TWO CIRCLES
ST. AUGUSTINE SOUTH / PIARCO / ST. HELENA	ANGELO LEONARDO FERDINAND ISHWAR MUTTOO RON SEERAM	32, 4TH AVENUE, OROPUNE GARDENS, PIARCO 2, PERSAUD STREET, EL DORADO 68, SHELDON TRACE, PIARCO VILLAGE, PIARCO	PLANT ATTENDANT PERSONAL ASSISTANT PROJECT MANAGER	P.N.M. C.O.P I.L.P.	BALISIER FLOWER CIRCLE OF CIRCLES A SINGLE SUGAR CANE STALK AT THE LEFT OF A PUMPING JACK ABOVE THE LETTERS ILP ENCLOSED BY TWO CIRCLES
MAUSICA / MALONEY	STEVEN SAM JOSIMAR JOHN CHRISTOPHER JACKSON CHARLES	BUILDING #8, APARTMENT #3-4 NORTH, MALONEY GARDENS BUILDING #7, APT.# 1-2, MALONEY BUILDING #5, APT.# 2-1 NORTH MALONEY GARDENS	PROJECT OFFICER DISPATCHER CO-ORDINATOR/ BASKETBALL COACH	P.N.M. C.O.P I.L.P.	BALISIER FLOWER CIRCLE OF CIRCLES A SINGLE SUGAR CANE STALK AT THE LEFT OF A PUMPING JACK ABOVE THE LETTERS ILP ENCLOSED BY TWO CIRCLES

49

APPENDIX VIII

LOCAL GOVERNMENT ELECTIONS, 2013

NAMES, ADDRESSES, OCCUPATIONS AND PARTY AFFILIATIONS OF CANDIDATES NOMINATED FOR EACH ELECTORAL DISTRICT IN COLUMN HEADED "PARTY AFFILIATION." THE ABBREVIATIONS HAVE THE FOLLOWING MEANINGS:-

P.N.M. - PEOPLE'S NATIONAL MOVEMENT C.O.P. - CONGRESS OF THE PEOPLE M.S.J. - MOVEMENT FOR SOCIAL JUSTICE SEERS - SEERS TEAM
U.N.C. - UNITED NATIONAL CONGRESS
I.L.P. - INDEPENDENT LIBERAL PARTY

ELECTORAL DISTRICT	CANDIDATE'S NAME	ADDRESS	OCCUPATION	PARTY AFFILIATION	SYMBOL
MUNICIPAL CORPORATION OF TUNAPUNA CONTINUED					
LA FLORISSANTE / CLEAVER	JUDY BETTY-ANN GARNER KIZZYANN DURITY LAUREN PIERRE-FRANCIS	31, CLEAVER ROAD SHERWOOD PARK DUPLEX 68A, MAGNOLIA DRIVE, CLEAVER HEIGHTS, ARIMA	SALES REPRESENTATIVE SECRETARY ADMINISTRATIVE ASST.	P.N.M. C.O.P. I.L.P.	BALISIER FLOWER CIRCLE OF CIRCLES A SINGLE SUGAR CANE STALK AT THE LEFT OF A PUMPING JACK ABOVE THE LETTERS ILP ENCLOSED BY TWO CIRCLES
D'ABADIE / CARAPO	DEREK A. LA GUERRE J-LYNN ROOPNARINE DOMINIC KEVON NICHOLAS ROMAIN	LP #100, O'MEARA ROAD, CARAPO VILLAGE, ARIMA 44, RAMGOOLIE TRACE, EAST GROVE, VALSAYN 56, FIFTH STREET, PEYTONVILLE, CARAPO	BUSINESSMAN PERSONAL SECRETARY FINANCIAL ADVISOR	P.N.M. C.O.P. I.L.P.	BALISIER FLOWER CIRCLE OF CIRCLES A SINGLE SUGAR CANE STALK AT THE LEFT OF A PUMPING JACK ABOVE THE LETTERS ILP ENCLOSED BY TWO CIRCLES
BLANCHISSEUSE / SANTA ROSA	HYACINTH JOHNSON ANDREW MOOTERAM SHAWN PHILMORE MARTIN	50 PINTO ROAD #5, VALLEY VIEW DRIVE, PINTO ROAD, ARIMA 57 MOTTLEY TRACE	CHECKER PROJECT MANAGER MINISTER OF RELIGION	P.N.M. C.O.P. I.L.P.	BALISIER FLOWER CIRCLE OF CIRCLES A SINGLE SUGAR CANE STALK AT THE LEFT OF A PUMPING JACK ABOVE THE LETTERS ILP ENCLOSED BY TWO CIRCLES
WALLERFIELD / LA HORQUETTA	KWASI ROBINSON BERTIE ADRIAN HOLDER DE SILVA MARCIA SUZANNE FARRIER-ANDREWS	9018 KELVIN POPE AVE., LA HORQUETTA 2, LOVER LANE, MOONAN ROAD, WALLERFIELD 3 3/4 MM CUMUTO ROAD, WALLERFIELD	MUSIC PRODUCER FARMER/BUSINESSMAN FARMER	P.N.M. C.O.P. I.L.P.	BALISIER FLOWER CIRCLE OF CIRCLES A SINGLE SUGAR CANE STALK AT THE LEFT OF A PUMPING JACK ABOVE THE LETTERS ILP ENCLOSED BY TWO CIRCLES

ELECTORAL DISTRICT	NAME OF RETURNING OFFICER	OCCUPATION	NAME OF ELECTION CLERK	OFFICIAL ADDRESS
MUNICIPAL CORPORATION OF PORT OF SPAIN				
ST. JAMES WEST	MICHAEL ROBLEY	VALUATION TECHNICIAN	JOANNE LEACOCK	123, HENRY STREET, PORT OF SPAIN.
ST. JAMES EAST	MICHAEL ROBLEY	VALUATION TECHNICIAN	JOANNE LEACOCK	123, HENRY STREET, PORT OF SPAIN.
WOODBROOK	MICHAEL ROBLEY	VALUATION TECHNICIAN	JOANNE LEACOCK	123, HENRY STREET, PORT OF SPAIN.
NORTHERN PORT OF SPAIN	THERESA AGULIA-JOSEPH	RESEARCH OFFICER II	PATRICIA JUTE	THE SCOUT ASSOCIATION OF TRINIDAD AND TOBAGO, 1, ST. ANN'S ROAD, ST. ANN'S.
BELMONT EAST	THERESA AGULIA-JOSEPH	RESEARCH OFFICER II	PATRICIA JUTE	THE SCOUT ASSOCIATION OF TRINIDAD AND TOBAGO, 1, ST. ANN'S ROAD, ST. ANN'S.
BELMONT NORTH AND WEST	THERESA AGULIA-JOSEPH	RESEARCH OFFICER II	PATRICIA JUTE	THE SCOUT ASSOCIATION OF TRINIDAD AND TOBAGO, 1, ST. ANN'S ROAD, ST. ANN'S.
SOUTHERN PORT OF SPAIN	VICTOR JONES	DEPUTY PERMANENT SECRETARY	AVA CANDIDA HARRIS	ALEXANDRA PLACE, 1, ALEXANDRA STREET, ST. CLAIR
EAST DRY RIVER	VICTOR JONES	DEPUTY PERMANENT SECRETARY	AVA CANDIDA HARRIS	ALEXANDRA PLACE, 1, ALEXANDRA STREET, ST. CLAIR
ST. ANN'S RIVER SOUTH	VICTOR JONES	DEPUTY PERMANENT SECRETARY	AVA CANDIDA HARRIS	ALEXANDRA PLACE, 1, ALEXANDRA STREET, ST. CLAIR
ST. ANN'S RIVER CENTRAL	JENNIFER HARVEY-BETHEL	MUNICIPAL ACCOUNTANT	KARL BAIRD	123, HENRY STREET, PORT OF SPAIN.
ST. ANN'S RIVER NORTH	JENNIFER HARVEY-BETHEL	MUNICIPAL ACCOUNTANT	KARL BAIRD	123, HENRY STREET, PORT OF SPAIN.
BELMONT SOUTH	JENNIFER HARVEY-BETHEL	MUNICIPAL ACCOUNTANT	KARL BAIRD	123, HENRY STREET, PORT OF SPAIN.

ELECTORAL DISTRICT	NAME OF RETURNING OFFICER	OCCUPATION	NAME OF ELECTION CLERK	OFFICIAL ADDRESS
MUNICIPAL CORPORATION OF SAN FERNANDO				
MARABELLA WEST	HUBERT RAMNARINE	RETIRED COUNTY SUPERINTENDENT	LEONARD FRASER	MANNIE RAMJOHN STADIUM, UNION PARK EAST, GOPAUL LANDS, MARABELLA.
MARABELLA EAST	HUBERT RAMNARINE	RETIRED COUNTY SUPERINTENDENT	LEONARD FRASER	MANNIE RAMJOHN STADIUM, UNION PARK EAST, GOPAUL LANDS, MARABELLA.
MARABELLA SOUTH / VISTABELLA	HUBERT RAMNARINE	RETIRED COUNTY SUPERINTENDENT	LEONARD FRASER	MANNIE RAMJOHN STADIUM, UNION PARK EAST, GOPAUL LANDS, MARABELLA.
PLEASANTVILLE	BARBARA RAYMOND	RETIRED PUBLIC SERVANT	ANTHONY SHAH PATRICIA HAREWOOD	SAN FERNANDO CITY CORPORATION HARRIS PROMENADE, SAN FERNANDO
COCOYEA / TAROUBA	BARBARA RAYMOND	RETIRED PUBLIC SERVANT	ANTHONY SHAH PATRICIA HAREWOOD	SAN FERNANDO CITY CORPORATION HARRIS PROMENADE, SAN FERNANDO
MON REPOS / NAVET	BARBARA RAYMOND	RETIRED PUBLIC SERVANT	ANTHONY SHAH PATRICIA HAREWOOD	SAN FERNANDO CITY CORPORATION HARRIS PROMENADE, SAN FERNANDO
SPRINGVALE / PARADISE	EDDISON RAMDEEN	VALUATION TECHNICIAN	RAMAWATEE GANGA PERSAD	UPPER LEVEL PALMS CLUB BUILDING, 29-31, POINTE-A-PIERRE ROAD, SAN FERNANDO.
LES EFFORTS WEST / LA ROMAIN	EDDISON RAMDEEN	VALUATION TECHNICIAN	RAMAWATEE GANGA PERSAD	UPPER LEVEL PALMS CLUB BUILDING, 29-31, POINTE-A-PIERRE ROAD, SAN FERNANDO.
LES EFFORTS EAST / CIPERO	EDDISON RAMDEEN	VALUATION TECHNICIAN	RAMAWATEE GANGA PERSAD	UPPER LEVEL PALMS CLUB BUILDING, 29-31, POINTE-A-PIERRE ROAD, SAN FERNANDO.
MUNICIPAL CORPORATION OF ARIMA				
CALVARY	DAPHNE MOORE	RETIRED PUBLIC OFFICER	VERSIL WRIGHT	LA HORQUETTA REGIONAL COMPLEX, MARJORIE PADMORE AVENUE, PHASE II, LA HORQUETTA.

ELECTORAL DISTRICT	NAME OF RETURNING OFFICER	OCCUPATION	NAME OF ELECTION CLERK	OFFICIAL ADDRESS
MUNICIPAL CORPORATION OF ARIMA CONTINUED				
ARIMA NORTH EAST	DAPHNE MOORE	RETIRED PUBLIC OFFICER	VERSIL WRIGHT	LA HORQUETTA REGIONAL COMPLEX, MARJORIE PADMORE AVENUE, PHASE II, LA HORQUETTA.
ARIMA WEST / O'MEARA	DAPHNE MOORE	RETIRED PUBLIC OFFICER	VERSIL WRIGHT	LA HORQUETTA REGIONAL COMPLEX, MARJORIE PADMORE AVENUE, PHASE II, LA HORQUETTA.
ARIMA CENTRAL	DAPHNE MOORE	RETIRED PUBLIC OFFICER	VERSIL WRIGHT	LA HORQUETTA REGIONAL COMPLEX, MARJORIE PADMORE AVENUE, PHASE II, LA HORQUETTA.
MALABAR NORTH	EDMUND ALEXANDER	VALUER (CALEX VALUATION)	ARTHUR MATHISON	LARRY GOMES STADIUM, MALABAR, ARIMA.
MALABAR SOUTH	EDMUND ALEXANDER	VALUER (CALEX VALUATION)	ARTHUR MATHISON	LARRY GOMES STADIUM, MALABAR, ARIMA.
TUMPUNA	EDMUND ALEXANDER	VALUER (CALEX VALUATION)	ARTHUR MATHISON	LARRY GOMES STADIUM, MALABAR, ARIMA.
MUNICIPAL CORPORATION OF POINT FORTIN				
TECHIER / GUAPO	PATRICK PHILLIP	RETIRED DEPUTY C.E.O.	JULIEN ALEXANDER	GUAPO COMMUNITY CENTRE, SOUTHERN MAIN ROAD, GUAPO.
NEWLANDS / MAHAICA	PATRICK PHILLIP	RETIRED DEPUTY C.E.O.	JULIEN ALEXANDER	GUAPO COMMUNITY CENTRE, SOUTHERN MAIN ROAD, GUAPO.
EGYPT	PATRICK PHILLIP	RETIRED DEPUTY C.E.O.	JULIEN ALEXANDER	GUAPO COMMUNITY CENTRE, SOUTHERN MAIN ROAD, GUAPO.
CAP-DE-VILLE / FANNY VILLAGE	PATRICIA BRADSHAW	CHIEF EXECUTIVE OFFICER	LEON LUCILLIO	MINISTRY OF LABOUR AND MICRO ENTERPRISES, 69 MAIN ROAD, POINT FORTIN.

ELECTORAL DISTRICT	NAME OF RETURNING OFFICER	OCCUPATION	NAME OF ELECTION CLERK	OFFICIAL ADDRESS
MUNICIPAL CORPORATION OF POINT FORTIN CONTINUED HOLLYWOOD	PATRICIA BRADSHAW	CHIEF EXECUTIVE OFFICER	LEON LUCILLIO	MINISTRY OF LABOUR AND MICRO ENTERPRISES.
\$100.00 to the state				69 MAIN ROAD, POINT FORTIN.
NEW VILLAGE	PATRICIA BRADSHAW	CHIEF EXECUTIVE OFFICER	LEON LUCILLIO	MINISTRY OF LABOUR AND MICRO ENTERPRISES, 69 MAIN ROAD, POINT FORTIN.
MUNICIPAL CORPORATION OF CHAGUANAS				
FELICITY / ENDEAVOUR	WILLIAM MARK	RETIRED CHIEF EXECUTIVE OFFICER	THEODORA PHILLIP	25, RAMSARAN STREET CHAGUANAS,
EDINBURGH / LONGDENVILLE	WILLIAM MARK	RETIRED CHIEF EXECUTIVE OFFICER	THEODORA PHILLIP	25, RAMSARAN STREET CHAGUANAS,
MONTROSE	WILLIAM MARK	RETIRED CHIEF EXECUTIVE OFFICER	THEODORA PHILLIP	25, RAMSARAN STREET CHAGUANAS,
CUNUPIA	GARVIN SEECHARAN	VALUATION ASSISTANT II	ST. DUNSTAN A. PAYNE	25, RAMSARAN STREET CHAGUANAS.
ENTERPRISE NORTH/ESMERALDA	GARVIN SEECHARAN	VALUATION ASSISTANT II	ST. DUNSTAN A. PAYNE	25, RAMSARAN STREET CHAGUANAS.
ENTERPRISE SOUTH	GARVIN SEECHARAN	VALUATION ASSISTANT II	ST. DUNSTAN A. PAYNE	25, RAMSARAN STREET CHAGUANAS.
CHARLIEVILLE	SONNILAL RAMSAROOP	VALUATION TEACHNICIAN	LIONEL MAINGOT	25, RAMSARAN STREET CHAGUANAS.
MUNROE ROAD / CARONI SAVANNAH	SONNILAL RAMSAROOP	VALUATION TEACHNICIAN	LIONEL MAINGOT	25, RAMSARAN STREET CHAGUANAS.
MUNICIPAL CORPORATION OF COUVA / TABAQUITE / TALPARO				
CHICKLAND / MAMORAL	WALDRON SMART	RETIRED CHIEF EXECUTIVE OFFICER	CHERRY ANN JOSEPH	COUVA/TABAQUITE/TALPARO REGIONAL CORPORATION, 63, GRANT STREET, COUVA.

ELECTORAL DISTRICT	NAME OF RETURNING OFFICER	OCCUPATION	NAME OF ELECTION CLERK	OFFICIAL ADDRESS
MUNICIPAL CORPORATION OF COUVA / TABAQUITE / TALPARO CONTINUED				
BALMAIN / CALCUTTA NO.2	WALDRON SMART	RETIRED CHIEF EXECUTIVE OFFICER	CHERRY ANN JOSEPH	COUVA/TABAQUITE/TALPARO REGIONAL CORPORATION, 63, GRANT STREET, COUVA.
ST. MARY'S / CARLSEN FIELD	WALDRON SMART	RETIRED CHIEF EXECUTIVE OFFICER	CHERRY ANN JOSEPH	COUVA/TABAQUITE/TALPARO REGIONAL CORPORATION, 63, GRANT STREET, COUVA.
CARLI BAY / CALCUTTA NO.3 / MC BEAN	SAHADEO SINGH	VALUATION TEACHNICIAN	CHANROUTIE RAMSAROOP	25, RAMSARAN STREET, CHAGUANAS.
PERSEVERANCE / WATERLOO	SAHADEO SINGH	VALUATION TEACHNICIAN	CHANROUTIE RAMSAROOP	25, RAMSARAN STREET, CHAGUANAS.
CALIFORNIA / POINT LISAS	CAROL DYAL	CHIEF EXECUTIVE OFFICER	KEITH LE BLANC	COUVA/TABAQUITE/TALPARO REGIONAL CORPORATION, RAILWAY ROAD, COUVA
BRECHIN CASTLE / ESPERANZA	CAROL DYAL	CHIEF EXECUTIVE OFFICER	KEITH LE BLANC	COUVA/TABAQUITE/TALPARO REGIONAL CORPORATION, RAILWAY ROAD, COUVA
CLAXTON BAY / POINTE-A-PIERRE	EVERIL ROSS	VALUATION TEACHNICIAN	RAJENDRANATH RAMCHARAN SHERENE ABRAHIM SANKAR	GASPARILLO GOV'T PRIMARY SCHOOL 65, BONNE AVENTURE ROAD, GASPARILLO
CARATAL / TORTUGA	EVERIL ROSS	VALUATION TEACHNICIAN	RAJENDRANATH RAMCHARAN SHERENE ABRAHIM SANKAR	GASPARILLO GOV'T PRIMARY SCHOOL 65, BONNE AVENTURE ROAD, GASPARILLO
GASPARILLO / BONNE AVENTURE	EVERIL ROSS	VALUATION TEACHNICIAN	RAJENDRANATH RAMCHARAN SHERENE ABRAHIM SANKAR	GASPARILLO GOV'T PRIMARY SCHOOL 65, BONNE AVENTURE ROAD, GASPARILLO
LAS LOMAS / SAN RAFAEL	ANDREW RAMNARACE	HUMAN RESOURCE ASSISTANT	FRANK MATTHEW	TODD'S ROAD COMMUNITY CENTRE, TODD'S STATION ROAD, TODD'S ROAD.
LONGDENVILLE / TALPARO	ANDREW RAMNARACE	HUMAN RESOURCE ASSISTANT	FRANK MATTHEW	TODD'S ROAD COMMUNITY CENTRE, TODD'S STATION ROAD, TODD'S ROAD.
PIPARO / SAN PEDRO / TABAQUITE	LAUMAN ESPINOZA	RETIRED CHIEF EXECUTIVE OFFICER	PATRICIA HORSFORD	42, TABAQUITE RIO CLARO ROAD, TABAQUITE
CAPARO/MAMORAL	LAUMAN ESPINOZA	RETIRED CHIEF EXECUTIVE OFFICER	PATRICIA HORSFORD	42, TABAQUITE RIO CLARO ROAD, TABAQUITE

ELECTORAL DISTRICT	NAME OF RETURNING OFFICER	OCCUPATION	NAME OF ELECTION CLERK	OFFICIAL ADDRESS
MUNICIPAL CORPORATION OF DIEGO MARTIN				
CHAGUARAMAS / POINT CUMANA	LUNA WRIGHT	RETIRED DEPUTY GENERAL MANAGER	LLOYD GELLINEAU LAUREL MENDEZ	POINT CUMANA REGIONAL COMPLEX, COR. LA HORQUETTE BRANCH ROAD & GLENCOE GARDENS, PT. CUMANA
GLENCOE / GOODWOOD / LA PUERTA	LUNA WRIGHT	RETIRED DEPUTY GENERAL MANAGER	LLOYD GELLINEAU LAUREL MENDEZ	POINT CUMANA REGIONAL COMPLEX, COR. LA HORQUETTE BRANCH ROAD & GLENCOE GARDENS, PT. CUMANA
COVIGNE / RICHPLAIN	LUNA WRIGHT	RETIRED DEPUTY GENERAL MANAGER	LLOYD GELLINEAU LAUREL MENDEZ	POINT CUMANA REGIONAL COMPLEX, COR. LA HORQUETTE BRANCH ROAD & GLENCOE GARDENS, PT. CUMANA
DIAMONDVALE	MARVA CARTER	CHIEF EXECUTIVE OFFICER	ANN MARIE AYERS-SOLOMON	DIEGO MARTIN REGIONAL CORPORATION. 17-18 DIEGO MARTIN MAIN ROAD, DIEGO MARTIN
BAGATELLE / BLUE BASIN	MARVA CARTER	CHIEF EXECUTIVE OFFICER	ANN MARIE AYERS-SOLOMON	DIEGO MARTIN REGIONAL CORPORATION. 17-18 DIEGO MARTIN MAIN ROAD, DIEGO MARTIN
ST. LUCIEN / CAMERON HILL	CLAUDIA LEWIS	PRINCIPAL (SECONDARY)	LESLEY BURROWS	DIEGO MARTIN CENTRAL SECONDARY SCHOOL, WENDY FITZWILLIAM BOULEVARD, DIAMOND VALE, DIEGO MARTIN.
MOKA / BOISSIERE NO. 2	CLAUDIA LEWIS	PRINCIPAL (SECONDARY)	LESLEY BURROWS	DIEGO MARTIN CENTRAL SECONDARY SCHOOL, WENDY FITZWILLIAM BOULEVARD, DIAMOND VALE, DIEGO MARTIN.
MORNE COCO / ALYCE GLEN	HEADLEY SMITH	RETIRED CHIEF EXECUTIVE OFFICER	CLAUDIA ANN HOSSAIN ANITA BAPTISTE	DIEGO MARTIN REGIONAL CORPORATION. 2-3 ORCHID DRIVE, PETIT VALLEY.
PETIT VALLEY / COCORITE	HEADLEY SMITH	RETIRED CHIEF EXECUTIVE OFFICER	CLAUDIA ANN HOSSAIN ANITA BAPTISTE	DIEGO MARTIN REGIONAL CORPORATION. 2-3 ORCHID DRIVE, PETIT VALLEY.
BELLE VUE / BOISSIERE NO. 1	HEADLEY SMITH	RETIRED CHIEF EXECUTIVE OFFICER	CLAUDIA ANN HOSSAIN ANITA BAPTISTE	DIEGO MARTIN REGIONAL CORPORATION. 2-3 ORCHID DRIVE, PETIT VALLEY.

ELECTORAL DISTRICT	NAME OF RETURNING OFFICER	OCCUPATION	NAME OF ELECTION CLERK	OFFICIAL ADDRESS
MUNICIPAL CORPORATION OF MAYARO / RIO CLARO				
BICHE / CHARUMA	DAVID KOWLESSAR	PRINCIPAL	IAN LALLA	MAYARO/RIO CLARO REGISTRATION OFFICE 2484 NAPARIMA-MAYARO ROAD, RIO CLARO.
RIO CLARO SOUTH / CAT'S HILL	DAVID KOWLESSAR	PRINCIPAL	IAN LALLA	MAYARO/RIO CLARO REGISTRATION OFFICE 2484 NAPARIMA-MAYARO ROAD, RIO CLARO.
RIO CLARO NORTH	DAVID KOWLESSAR	PRINCIPAL	IAN LALLA	MAYARO/RIO CLARO REGIONAL CORPORATION, RANN'S PLAZA, RIO CLARO.
COCAL/MAFEKING	MOTILAL RAMSINGH	CHIEF EXECUTIVE OFFICER	THACKOOR RAMOUTAR	MAYARO/RIO CLARO REGIONAL CORPORATION, RANN'S PLAZA, RIO CLARO.
ECCLESVILLE	MOTILAL RAMSINGH	CHIEF EXECUTIVE OFFICER	THACKOOR RAMOUTAR	MAYARO/RIO CLARO REGIONAL CORPORATION, RANN'S PLAZA, RIO CLARO.
MAYARO / GUAYAGUAYARE	MOTILAL RAMSINGH	CHIEF EXECUTIVE OFFICER	THACKOOR RAMOUTAR	MAYARO/RIO CLARO REGIONAL CORPORATION, RANN'S PLAZA, RIO CLARO.
MUNICIPAL CORPORATION OF PENAL / DEBE				
PALMISTE / HERMITAGE	ROMA RAMDEEN	VALUATION ASSISTANT II	KARAMCHAND B. MITCHELL	117, SS ERIN ROAD DEBE.
LA FORTUNE	ROMA RAMDEEN	VALUATION ASSISTANT II	KARAMCHAND B. MITCHELL	117, SS ERIN ROAD DEBE.
BRONTE	CECIL BAILEY	RETIRED PRINCIPAL	JOHN MARK GEORGE	113, SS ERIN ROAD, PHILLIPINE
DEBE EAST / L'ESPERANCE / UNION HALL	CECIL BAILEY	RETIRED PRINCIPAL	JOHN MARK GEORGE	113, SS ERIN ROAD, PHILLIPINE

ELECTORAL DISTRICT	NAME OF RETURNING OFFICER	OCCUPATION	NAME OF ELECTION CLERK	OFFICIAL ADDRESS
MUNICIPAL CORPORATION OF PENAL / DEBE CONTINUED				
DEBE WEST	SHAHEED MOHAMMED	RETIRED VICE PRINCIPAL	AGNES SULTANTI	DEBE PRESBYTERIAN ELEMENTARY SCHOOL 1, PERIWINKLE DRIVE, WELLINGTON ROAD, DEBE
PENAL	SHAHEED MOHAMMED	RETIRED VICE PRINCIPAL	AGNES SULTANTI	DEBE PRESBYTERIAN ELEMENTARY SCHOOL 1, PERIWINKLE DRIVE, WELLINGTON ROAD, DEBE
BARRACKPORE WEST	SHAHEED MOHAMMED	RETIRED VICE PRINCIPAL	AGNES SULTANTI	DEBE PRESBYTERIAN ELEMENTARY SCHOOL 1, PERIWINKLE DRIVE, WELLINGTON ROAD, DEBE
ROCHARD / BARRACKPORE EAST	RAYMOND ANTHONY SEEPAUL	CHIEF EXECUTIVE OFFICER	VISHNU SEUNARINE MEENA RAMDASS	218A, SAN FERNANDO/SIPARIA ERIN ROAD, DEBE
QUINAM / MORNE DIABLO	RAYMOND ANTHONY SEEPAUL	CHIEF EXECUTIVE OFFICER	VISHNU SEUNARINE MEENA RAMDASS	218A, SAN FERNANDO/SIPARIA ERIN ROAD, DEBE
MUNICIPAL CORPORATION OF PRINCES TOWN				
REFORM / MANAHAMBRE	DAVID GENE	RETIRED CHIEF EXECUTIVE OFFICER	BHOGE PERSAD	PRINCES TOWN REGIONAL CORPORATION, HOSEIN MALL, HIGH STREET, PRINCES TOWN.
BEN LOMOND / HARDBARGAIN / WILLIAMSVILLE	DAVID GENE	RETIRED CHIEF EXECUTIVE OFFICER	BHOGE PERSAD	PRINCES TOWN REGIONAL CORPORATION, HOSEIN MALL, HIGH STREET, PRINCES TOWN.
ST. JULIEN/ PRINCES TOWN NORTH	DAVID GENE	RETIRED CHIEF EXECUTIVE OFFICER	BHOGE PERSAD	PRINCES TOWN REGIONAL CORPORATION, HOSEIN MALL, HIGH STREET, PRINCES TOWN.
CORINTH / CEDAR HILL	DENISE SIMERON-TYSON	GUIDANCE OFFICER	HILLARY BOBCOMBE	53, ST. CROIX ROAD, PRINCES TOWN
INVERNESS / PRINCES TOWN SOUTH	DENISE SIMERON-TYSON	GUIDANCE OFFICER	HILLARY BOBCOMBE	53, ST. CROIX ROAD, PRINCES TOWN
NEW GRANT / TABLELAND	ROY DOOKIE	RETIRED PRINCIPAL	HARRILAL DEENA	PRINCES TOWN PRESBYTERIAN SCHOOL #2, 2, KENNETH ROAD (TASKER ROAD), CRAIGNISH VILLAGE, PRINCES TOWN.

ELECTORAL DISTRICT	NAME OF RETURNING OFFICER	OCCUPATION	NAME OF ELECTION CLERK	OFFICIAL ADDRESS
MUNICIPAL CORPORATION OF PRINCES TOWN CONTINUED				
HINDUSTAN /ST. MARY'S	ROY DOOKIE	RETIRED PRINCIPAL	HARRILAL DEENA	PRINCES TOWN PRESBYTERIAN SCHOOL #2, 2, KENNETH ROAD (TASKER ROAD), CRAIGNISH VILLAGE, PRINCES TOWN.
LENGUA / INDIAN WALK	AZIM BASSARATH	ROAD OFFICER III	HAROLD YACUB SATIAWATEE HOSEIN	PRINCES TOWN PRESBYTERIAN SCHOOL, 2, KENNETH ROAD (TASKER ROAD), CRAIGNISH VILLAGE, PRINCES TOWN.
FIFTH COMPANY	AZIM BASSARATH	ROAD OFFICER III	HAROLD YACUB SATIAWATEE HOSEIN	PRINCES TOWN PRESBYTERIAN SCHOOL, 2, KENNETH ROAD (TASKER ROAD), CRAIGNISH VILLAGE, PRINCES TOWN.
MORUGA	AZIM BASSARATH	ROAD OFFICER II	HAROLD YACUB SATIAWATEE HOSEIN	PRINCES TOWN PRESBYTERIAN SCHOOL, 2, KENNETH ROAD (TASKER ROAD), CRAIGNISH VILLAGE, PRINCES TOWN.
MUNICIPAL CORPORATION OF SAN JUAN / LAVENTILLE				
MARACAS BAY / SANTA CRUZ / LA FILLETTE	CLARENCE LEACH	CO-ORDINATOR, FAMILY/COMMUNITY SUPPORT	PATRICIA NEPTUNE	SCHOOL FOR THE BLIND, PAXVALE, SANTA CRUZ.
FEBEAU / BOURG MULATRESSE	CLARENCE LEACH	CO-ORDINATOR, FAMILY/COMMUNITY SUPPORT	PATRICIA NEPTUNE	SCHOOL FOR THE BLIND, PAXVALE, SANTA CRUZ.
MORVANT	GENET PILGRIM-SIMMONS	RETIRED CHIEF EXECUTIVE OFFICER	RAYMOND PIGGOTT SHARON TAITT FONCETTE	MTS PLAZA, ARANGUEZ MAIN ROAD, SAN JUAN.
CALEDONIA / UPPER MALICK	GENET PILGRIM-SIMMONS	RETIRED CHIEF EXECUTIVE OFFICER	RAYMOND PIGGOTT SHARON TAITT FONCETTE	MTS PLAZA, ARANGUEZ MAIN ROAD, SAN JUAN.
ST. ANN'S / CASCADE / MON REPOS WEST	COLIN THOMPSON	VICE PRINCIPAL	MARSHA ROMAIN-TIMOTHY	MALICK YOUTH FACILTY 6TH AVENUE, BARATARIA
ST. BARB'S / CHINAPOO	COLIN THOMPSON	VICE PRINCIPAL	MARSHA ROMAIN-TIMOTHY	MALICK YOUTH FACILTY 6TH AVENUE, BARATARIA
BEETHAM / PICTON	CARL WARNER	RETIRED PUBLIC OFFICER	DIANNE RUSSELL	MINISTRY OF WORKS AND TRANSPORT, EASTERN MAIN ROAD, LAVENTILLE.

ELECTORAL DISTRICT	NAME OF RETURNING OFFICER	OCCUPATION	NAME OF ELECTION CLERK	OFFICIAL ADDRESS
MUNICIPAL CORPORATION OF SAN JUAN / LAVENTILLE CONTINUED				
SUCCESS / TROU MACAQUE	CARL WARNER	RETIRED PUBLIC OFFICER	DIANNE RUSSELL	MINISTRY OF WORKS AND TRANSPORT, EASTERN MAIN ROAD, LAVENTILLE.
ARANGUEZ / WARNER VILLAGE	JUNE ALI	AG. ADMINISTRATIVE OFFICER II	LAUREL BAIRD	96, ARANGUEZ MAIN ROAD, ARANGUEZ.
BARATARIA	JUNE ALI	AG. ADMINISTRATIVE OFFICER II	LAUREL BAIRD	96, ARANGUEZ MAIN ROAD, ARANGUEZ.
PETIT BOURG / MOUNT LAMBERT / CHAMPS FLEUR	ANCLE JOSEPH	VALUATION ASSISTANT II	SHARAF HOSEIN	2, ARANGUEZ MAIN ROAD, ARANGUEZ.
SAN JUAN EAST	ANCLE JOSEPH	VALUATION ASSISTANT II	SHARAF HOSEIN	2, ARANGUEZ MAIN ROAD, ARANGUEZ.
SAN JUAN WEST	ANCLE JOSEPH	VALUATION ASSISTANT II	SHARAF HOSEIN	2, ARANGUEZ MAIN ROAD, ARANGUEZ.
MUNICIPAL CORPORATION OF SANGRE GRANDE				
TOCO / FISHING POND	ANDY PAUL	PRINCIPAL	GLODERICK PHILLIPS	UPSTAIRS SANGRE GRANDE REGISTRATION OFFICE 355, BRIERLEY STREET, SANGRE GRANDE.
VALENCIA	ANDY PAUL	PRINCIPAL	GLODERICK PHILLIPS	UPSTAIRS SANGRE GRANDE REGISTRATION OFFICE 355, BRIERLEY STREET, SANGRE GRANDE.
MANZANILLA	DAVID WARNER	RETIRED PRINCIPAL	INGRID DE GAZON-CAMPBELL	UPSTAIRS SANGRE GRANDE REGISTRATION OFFICE 355, BRIERLEY STREET, SANGRE GRANDE.
SANGRE GRANDE SOUTH	DAVID WARNER	RETIRED PRINCIPAL	INGRID DE GAZON-CAMPBELL	UPSTAIRS SANGRE GRANDE REGISTRATION OFFICE 355, BRIERLEY STREET, SANGRE GRANDE.
VEGA DE OROPOUCHE	DAVID WARNER	RETIRED PRINCIPAL	INGRID DE GAZON-CAMPBELL	UPSTAIRS SANGRE GRANDE REGISTRATION OFFICE 355, BRIERLEY STREET, SANGRE GRANDE.

ELECTORAL DISTRICT	NAME OF RETURNING OFFICER	OCCUPATION	NAME OF ELECTION CLERK	OFFICIAL ADDRESS
MUNICIPAL CORPORATION OF SANGRE GRANDE CONTINUED				
SANGRE GRANDE NORTH WEST	ZAFRULLAH BAKSH	RETIRED PUBLIC OFFICER	SAHEED KHAN	948, EASTERN MAIN ROAD SANGRE GRANDE.
SANGRE GRANDE NORTH EAST	ZAFRULLAH BAKSH	RETIRED PUBLIC OFFICER	SAHEED KHAN	948, EASTERN MAIN ROAD SANGRE GRANDE.
CUMUTO / TAMANA	ZAFRULLAH BAKSH	RETIRED PUBLIC OFFICER	SAHEED KHAN	948, EASTERN MAIN ROAD SANGRE GRANDE.
MUNICIPAL CORPORATION OF SIPARIA				
AVOCAT / SAN FRANCIQUE NORTH	LAWRENCE OLIVER	RETIRED CHIEF EXECUTIVE OFFICER	BEVON LORD	1, OROPOUCHE ROAD, SIPARIA
SIPARIA EAST / SAN FRANCIQUE SOUTH	LAWRENCE OLIVER	RETIRED CHIEF EXECUTIVE OFFICER	BEVON LORD	1, OROPOUCHE ROAD, SIPARIA
SIPARIA WEST / FYZABAD	LAWRENCE OLIVER	RETIRED CHIEF EXECUTIVE OFFICER	BEVON LORD	1, OROPOUCHE ROAD, SIPARIA
OTAHEITE / ROUSILLAC	GOWRIE GENE	CHIEF EXECUTIVE OFFICER	JULIAN CHACON	SIPARIA REGIONAL CORPORATION HIGH STREET, SIPARIA
BRIGHTON / VESSIGNY	GOWRIE GENE	CHIEF EXECUTIVE OFFICER	JULIAN CHACON	SIPARIA REGIONAL CORPORATION HIGH STREET, SIPARIA
MON DESIR	GOWRIE GENE	CHIEF EXECUTIVE OFFICER	JULIAN CHACON	SIPARIA REGIONAL CORPORATION HIGH STREET, SIPARIA
CEDROS	RUDOLPH SINGH	REGIONAL SUPERVISOR III	AINSLEY GOPAUL	POINT FORTIN EAST SECONDARY SCHOOL EGYPT VILLAGE PT. FORTIN

ELECTORAL DISTRICT	NAME OF RETURNING OFFICER	OCCUPATION	NAME OF ELECTION CLERK	OFFICIAL ADDRESS
MUNICIPAL CORPORATION OF SIPARIA CONTINUED				
ERIN	RUDOLPH SINGH	REGIONAL SUPERVISOR III	AINSLEY GOPAUL	POINT FORTIN EAST SECONDARY SCHOOL EGYPT VILLAGE PT. FORTIN
PALO SECO	RUDOLPH SINGH	REGIONAL SUPERVISOR III	AINSLEY GOPAUL	POINT FORTIN EAST SECONDARY SCHOOL EGYPT VILLAGE PT. FORTIN
MUNICIPAL CORPORATION OF TUNAPUNA / PIARCO				
MARACAS / SANTA MAGARITA	KATHLEEN WATTLEY	CONSULTANT	HAZEL ANN SMITH ROACH	TUNAPUNA/PIARCO REGIONAL CORP. CENTENARY STREET TUNAPUNA
AUZONVILLE / TUNAPUNA	KATHLEEN WATTLEY	CONSULTANT	HAZEL ANN SMITH ROACH	TUNAPUNA/PIARCO REGIONAL CORP. CENTENARY STREET TUNAPUNA
CUREPE / PASEA	MERLE LA COA	RETIRED SUPERVISOR	MICHAEL SERETTE JENNIFER BUTEREZA	TUNAPUNA/PIARCO REGIONAL CORP. CENTENARY STREET TUNAPUNA
CAURA / PARADISE / TACARIGUA	MERLE LA COA	RETIRED SUPERVISOR	MICHAEL SERETTE JENNIFER BUTEREZA	TUNAPUNA/PIARCO REGIONAL CORPORATION, CENTENARY STREET, TUNAPUNA.
MACOYA / TRINCITY	MERLE LA COA	RETIRED SUPERVISOR	MICHAEL SERETTE JENNIFER BUTEREZA	TUNAPUNA/PIARCO REGIONAL CORPORATION, CENTENARY STREET, TUNAPUNA.
FIVE RIVERS / LOPINOT	JEAN PHILLIPS-BAKER	BUDGET ANALYST III	DOREEN JOSEPH	AROUCA COMMUNITY CENTRE 3, VICTORIA AVENUE, AROUCA.
BON AIR / AROUGA / CANE FARM	JEAN PHILLIPS-BAKER	BUDGET ANALYST III	DOREEN JOSEPH	AROUCA COMMUNITY CENTRE 3, VICTORIA AVENUE, AROUCA.

502

ELECTORAL DISTRICT	NAME OF RETURNING OFFICER	OCCUPATION	NAME OF ELECTION CLERK	OFFICIAL ADDRESS
MUNICIPAL CORPORATION OF TUNAPUNA / PIARCO CONTINUED				
VALSAYN / ST. JOSEPH	CHERYL-ANN STEELE	CORPORATE SECRETARY	BRENDA CHARLES	AUZONVILLE MALL, EASTERN MAIN ROAD, TUNAPUNA.
KELLY VILLAGE / WARRENVILLE	CHERYL-ANN STEELE	CORPORATE SECRETARY	BRENDA CHARLES	AUZONVILLE MALL, EASTERN MAIN ROAD, TUNAPUNA.
ST. AUGUSTINE SOUTH / PIARCO / ST. HELENA	JANETTA DES VIGNES	ADMINISTRATIVE OFFICER V	CHARMAINE JOSEPH	LARRY GOMES STADIUM, MALABAR, ARIMA.
MAUSICA / MALONEY	JANETTA DES VIGNES	ADMINISTRATIVE OFFICER V	CHARMAINE JOSEPH	LARRY GOMES STADIUM, MALABAR, ARIMA.
LA FLORISSANTE / CLEAVER	SHAREM BAKSH	TREASURY EXECUTIVE II	CLAUDETTE PHIPPS	LARRY GOMES STADIUM, MALABAR, ARIMA.
D'ABADIE / CARAPO	SHAREM BAKSH	TREASURY EXECUTIVE II	CLAUDETTE PHIPPS	LARRY GOMES STADIUM, MALABAR, ARIMA.
BLANCHISSEUSE / SANTA ROSA	ARJOON SEEBARANSINGH	VALUATION TECHNICIAN	NAGASSAR DALIPSINGH SHEELAH INNISS	SANTA ROSA GOVERNMENT PRIMARY SCHOOL, SHADDOCK CIRCLE, SANTA ROSA HEIGHTS.
WALLERFIELD / LA HORQUETTA	ARJOON SEEBARANSINGH	VALUATION TECHNICIAN	NAGASSAR DALIPSINGH SHEELAH INNISS	SANTA ROSA GOVERNMENT PRIMARY SCHOOL, SHADDOCK CIRCLE, SANTA ROSA HEIGHTS.

APPENDIX X

ELECTIONS AND BOUNDARIES COMMISSION FORM A-144

LIST OF ALDERMEN

(SECTION 12A(1) OF THE MUNICIPAL CORPORATIONS ACT, CHAP. 25:04 AS AMENDED)

This Form is to be signed by an official of the Political Party naming the persons listed.

It is to be noted that section 12(1) of the Municipal Corporations Act, Chap. 25:04 states: "Save for the requirement that Councillors be residents or owners of property within a Municipality, Aldermen shall be persons who qualify to be Councillors and who possess demonstrated knowledge, expertise or experience in professional or vocational occupations suitable to the developmental focus of the Municipality."

The number of names on the list must be equal to the number of Councillors to be elected to the Council. For example, if the number of Councillors to be elected is, say, nine (9) then there must be nine (9) names listed in the List of Aldermen. NAME OF ELECTORAL AREA: NAMES OF CANDIDATES NOMINATED FOR ALDERMEN NAME **ADDRESS** STAMP PARTY SYMBOL ASSIGNED BY ELECTIONS AND BOUNDARIES **COMMISSION IN BOX** SIGNATORY: NAME IN BLOCK CAPITALS **SIGNATURE** OFFICE HELD BY SIGNATORY:

DATE: ____